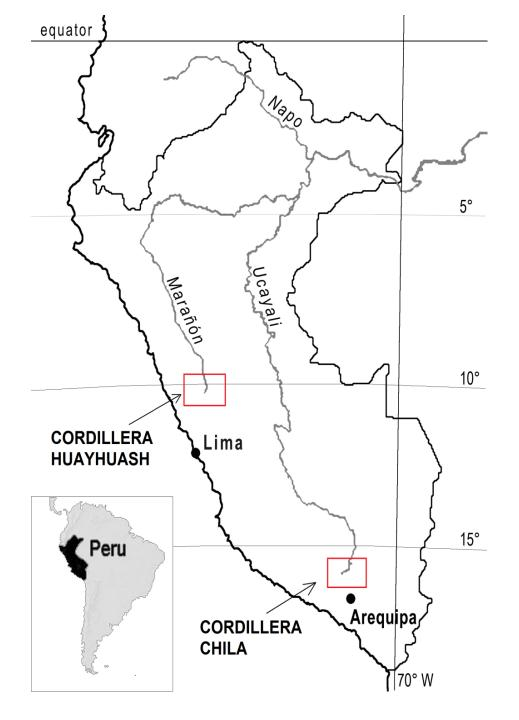
Climate change impact on the mountain environment in Peruvian Andes and Tien Shan Mountains in Kyrgyzstan



Prof. Dr. Bohumir Jansky

Charles University in Prague, Faculty of Science, Department of Physical Geography and Geoecology



New research project - funded by the Czech Science Foundation

"Natural Hazards of the Amazon River Sources Territory Caused by the Global Climate Change"

STUDY AREA

- The Peruvian Western Andes (Cordillera Occidental) – altitudes higher than 5000 m
- → The watershed between Pacific and Atlantic Oceans
- 1. Cordillera Huayhuash (10 S.)
 2. Cordillera Chila (15 S.)
 distance N-S about 1000 km.

Comparing of two areas:

- 1. Marañon River headstream area (humid) mountain steppe páramos
- 2. Ucayali Apurímac (Amazon) headstream area (arid)
 - mountain steppe *puna*

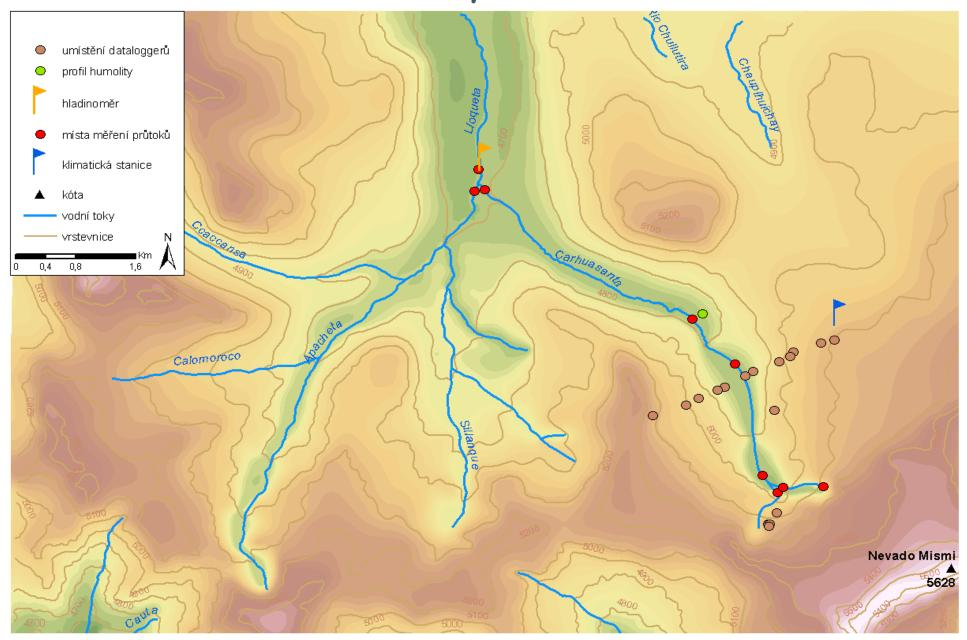
Western hillsides:

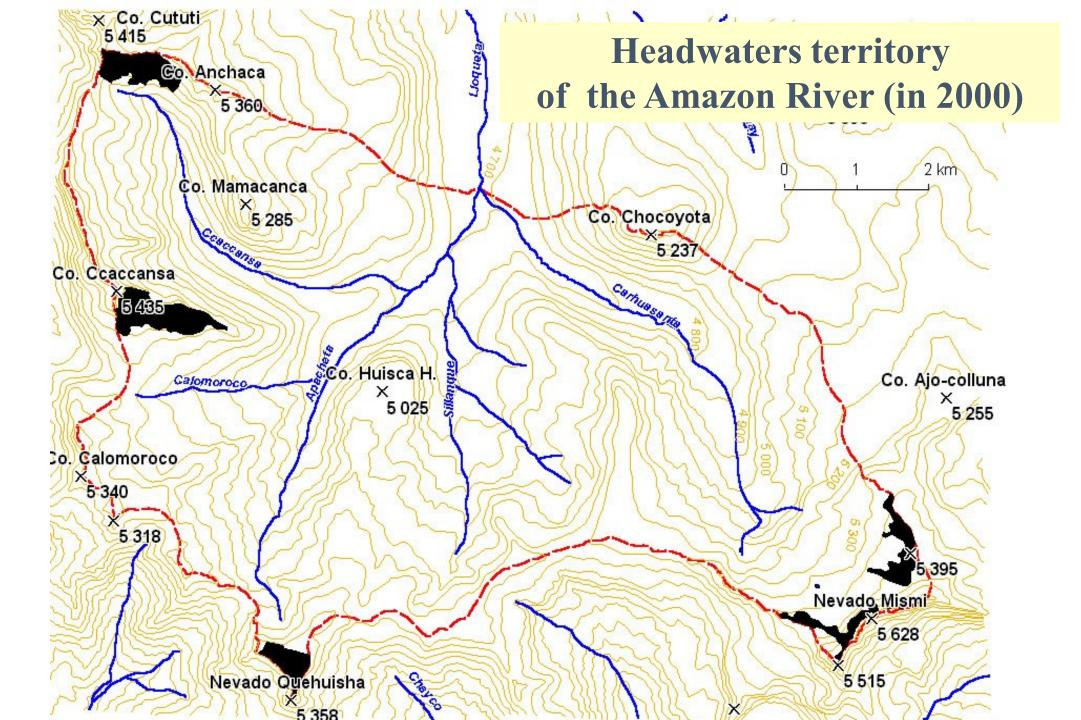
- *Costa* zone along the Pacific coast (aridity growth to the south) \rightarrow desert area and vegetation of type *lomas in fog layer garúa*.
 - periodical effect El Niño (El Niño Southern Oscillation): temperature increase \rightarrow heavy rain \rightarrow natural disaster (increase of glacier melting,
 - debris flows *huaycos*, outburst of glacial lakes, floods, landslides). Specially strong El Niño in 1982/83, 1997/98 and 2016/2017

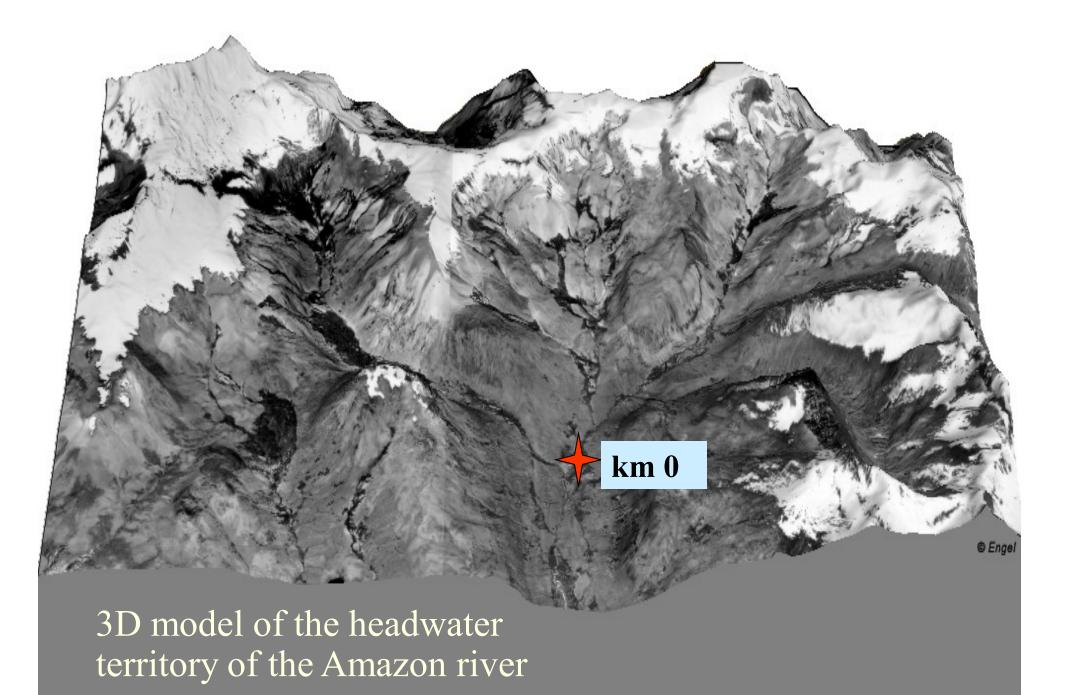
Oriental hillsides and the tableland: humidify – under the influence of trade wind from Atlantic ocean



Headwaters territory of the Amazon River











Right headwaters stream of the Carhuasanta River






Glaciation in 2000

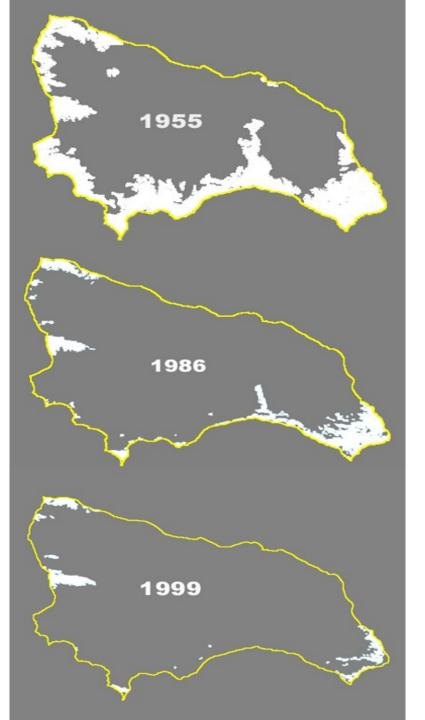
The glaciation was restricted to the highest parts of mountain ranges in the eastern part of the Cordillera Chila. There are four glaciers in the catchment area of the Carhuasanta and Apacheta rivers that extend over a *surface of 1.54 km*² out of total 57.15 km².

The snowline altitude varies from 5250 to 5300 m.

Over the 20th century, the glaciers of an observed area have undergone rapid retreats: glaciers experienced a 60 % decrease in surface area since 1955. Glaciers disappeared from 2000 to 2007 completely and fields of perennial snow persisted in the highest areas only

Glacier retreat since 1955 to 1999






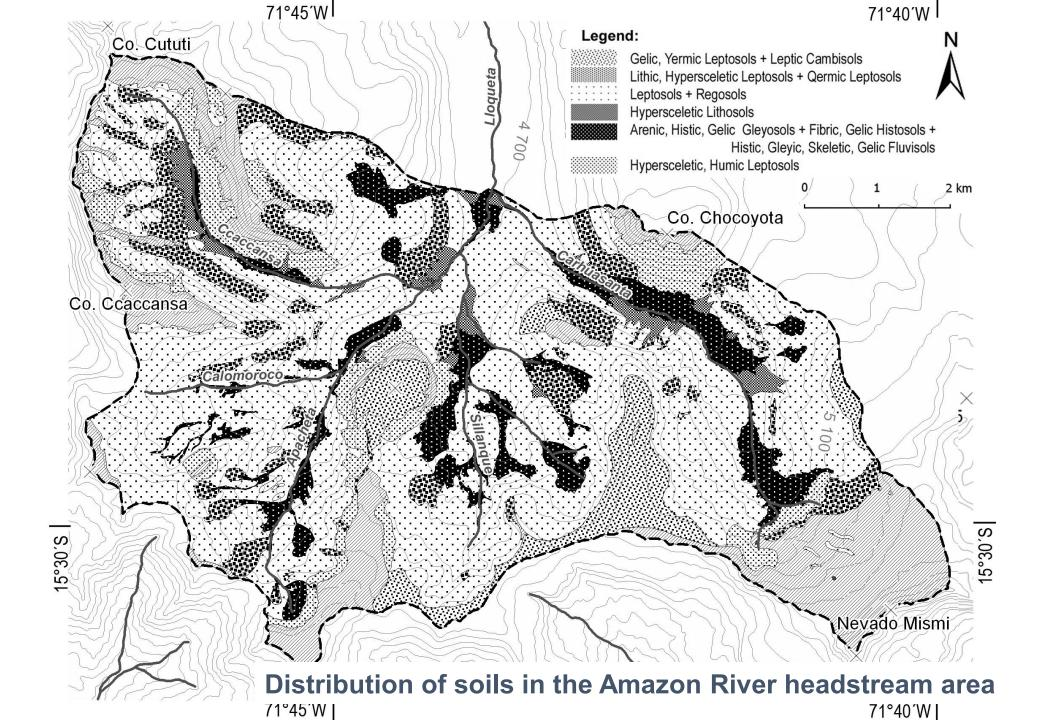
Glaciers dynamic in the Amazon River headwaters territory since 1955 to 2000

| Glacier | Area [km ²] | | Difference | Max. alt. | Min. alt. | Orientation |
|------------|-------------------------|------|------------|--------------|-----------|-------------|
| | 1955 | 2000 | % | [m] | [m] | Orientation |
| Mismi | 0.57 | 0.45 | 21 | 5628 | 5250 | NW |
| Chayco | 0.72 | - | 100 | 5200 | 5150 | NW |
| Quehuisha | 0.97 | 0.20 | 79 | 5358 | 5250 | Ν |
| Calomoroco | 0.42 | - | 100 | 5340 | 5200 | NE |
| Ccaccansa | 0.66 | 0.51 | 23 | 5435 | 5250 | S |
| Cututi | 0.50* | 0.38 | 24 | 5360 | 5200 | S |
| Total | 3.84 | 1.54 | 60 | 5628 | 5150 | |

The watershed between Pacific and Atlantic Oceans



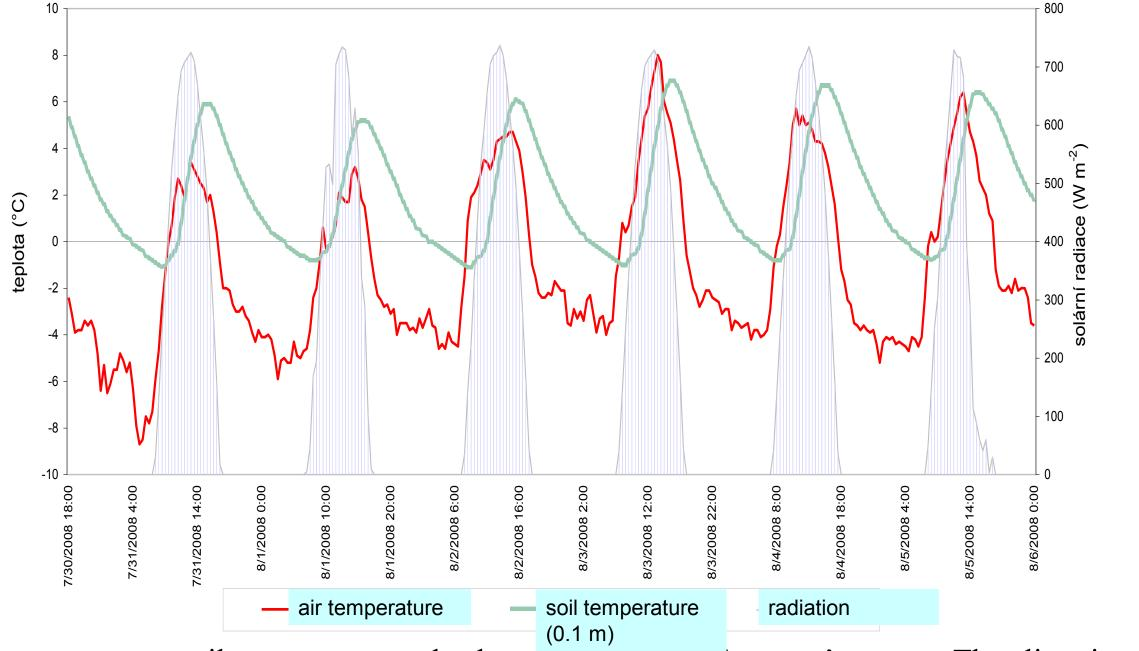




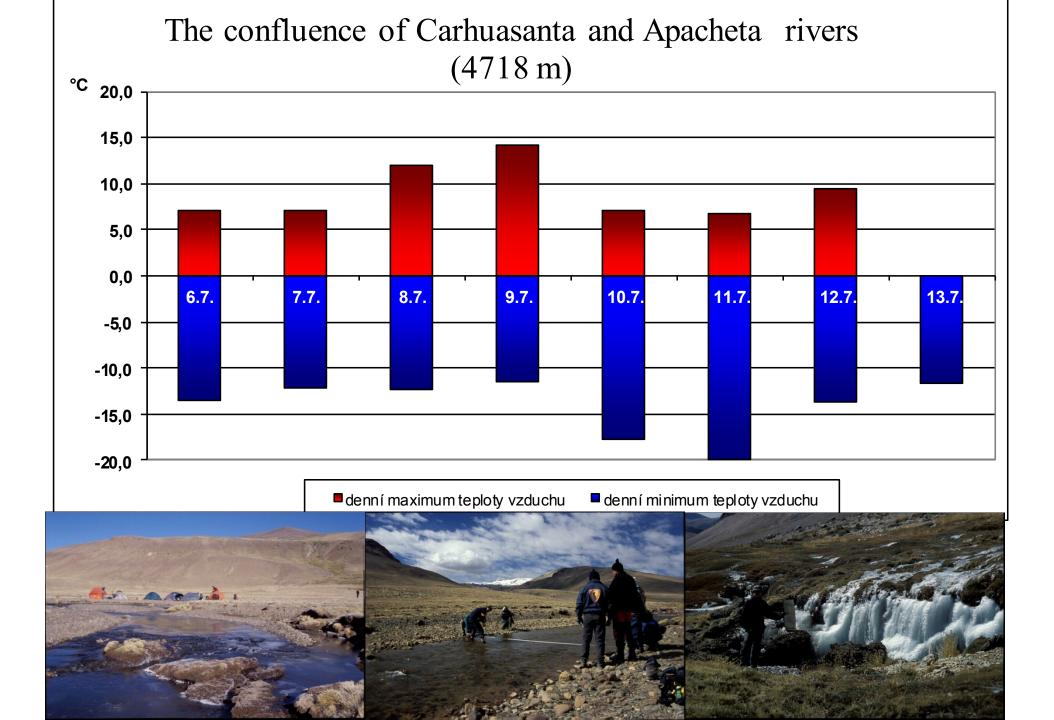


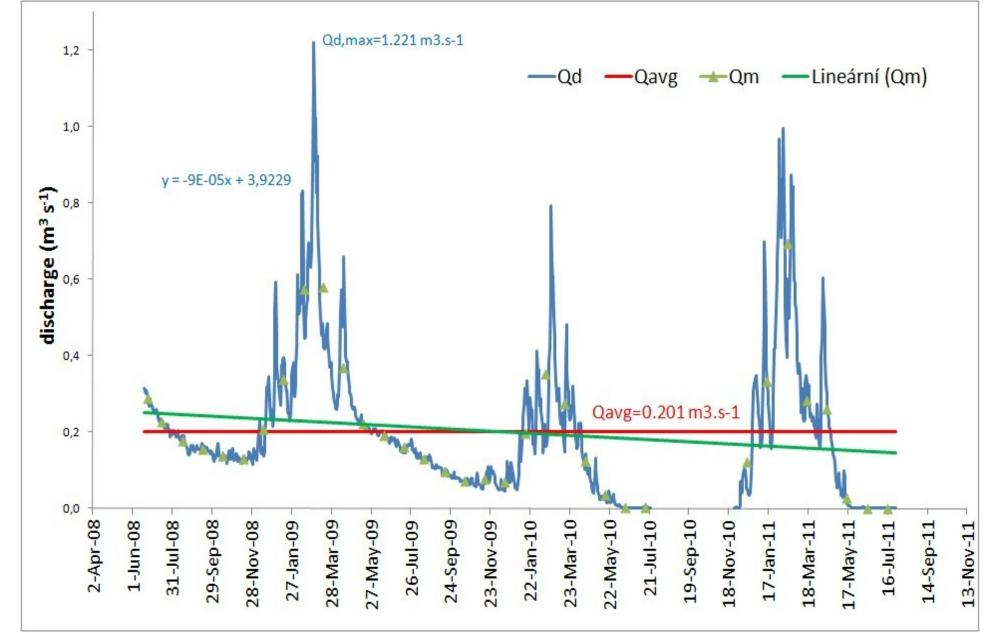


The climatic station at the Amazon's source, located at 5075 m above sea level: it was **the highest located station in Peru**. In background Nevado Mismi (5628 m).

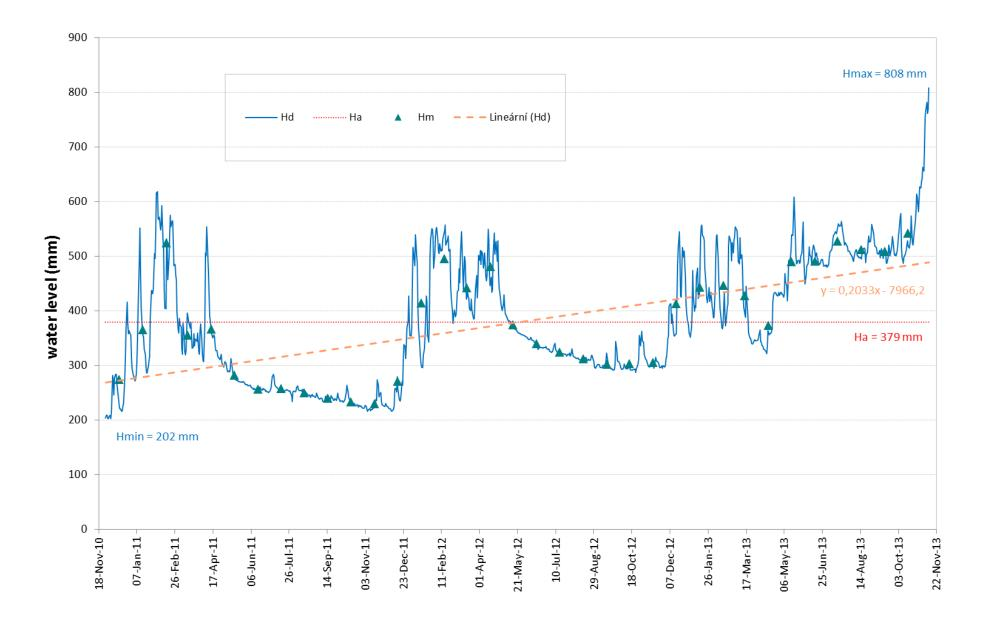


Air temperature, soil temperature and solar radiation at the Amazon's source. The climatic station of the Charles University in Prague (5075 m a.m.s.l., period 30.7. - 6.8. 2008.

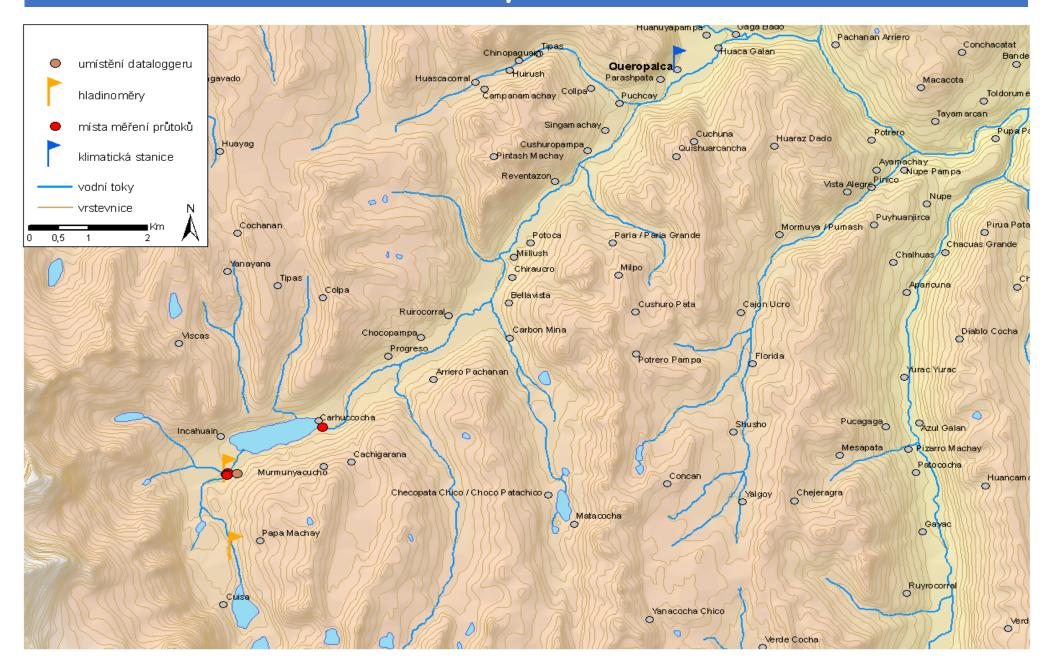




Average daily and monthly discharges in the Lloqueta River (headwaters territory of the Amazon River) and line of trend of monthly discharges. Period: 24.4. 2008 – 16.7. 2011



Headwaters territory of the Marañon River







The new climatic station at the Amazon's source, located at 5280 m a. s. l. **The highest located station in Amerika** (5 280 m n.m.), from November 2016.

Cordillera Huayhuash, Nevado Yerupaja (6617 m)

Cordillera Huayhuash


De NASA - http://earthobservatory.nasa.gov/IOTD/view.php?id=8924, Dominio público

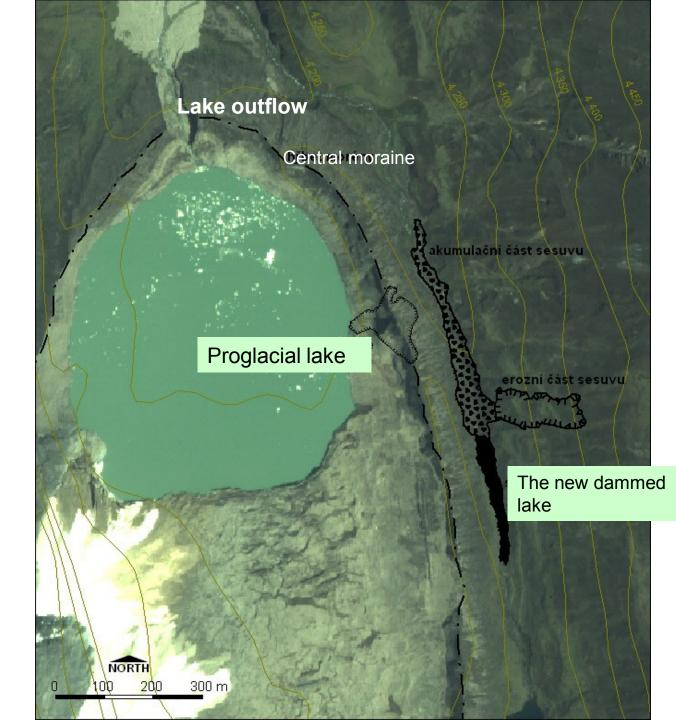




Dangerous Cangrajanca lake with periodical outburst. The lake basin is filled from the Yerupaja glacier.

Yerupaja glacier retreat (1957 – 2008) Total retreat: 230-350 m, annual retreat: 4 - 7 m.





The relief changes in the valley of Carhuacocha river after lanslide from 8.3. 2009

Rainfall-related debris flows in Carhuacocha Valley

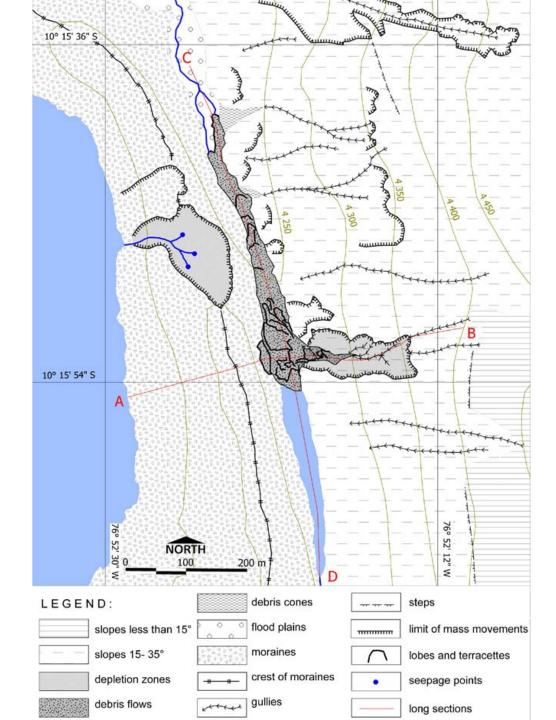
The debris flow was triggered by cumulative rainfall combined with an extreme precipitation event:

- From the end of January to the beginning of March 2009, the Cordillera Huayhuash experienced abnormally high precipitations at exceeded 270mm.
- The annual precipitation at the nearby Cajatambo station (distance 25 km) is **563 mm**.
- From January 25 to March 7 270 mm
- 10 days prior to flow 56,2 mm
- 24 h prior to flow 18,4 mm

The new lake (E) damed by the landslide (A,B,C,D)

B⊙

Π





New hydrographic situation after landslide:

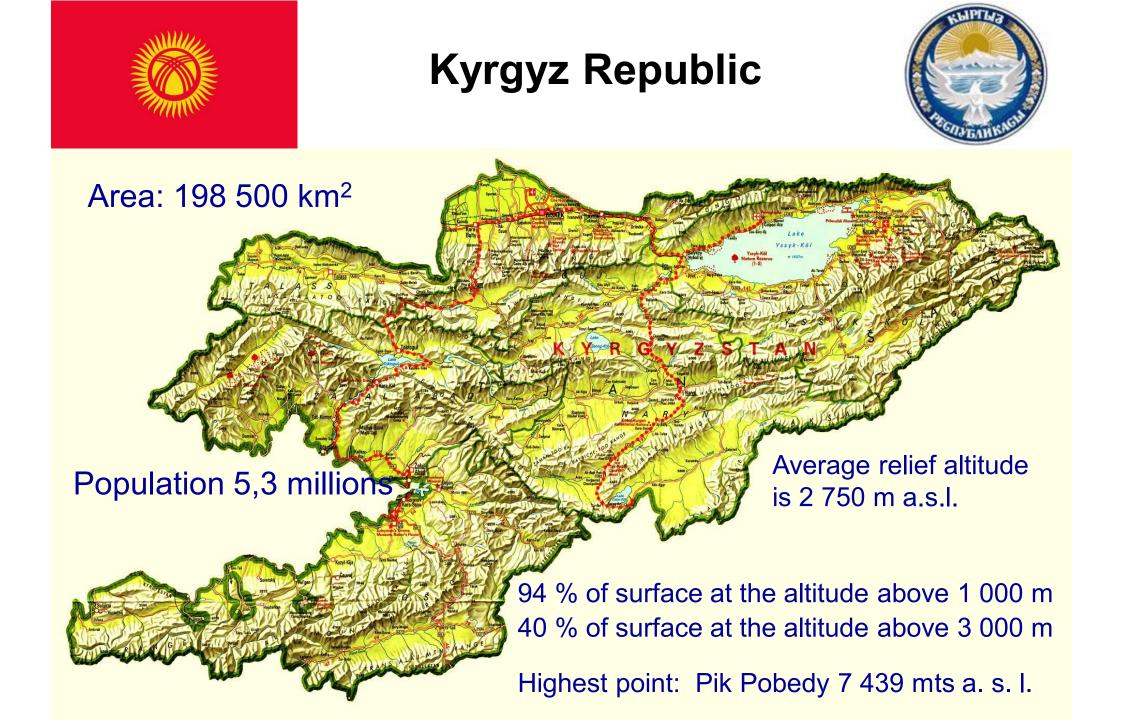
- → water percolated through the moraine dam of Cangrajanca Lake
- \rightarrow lateral moraine disturbed by groundwater erosion



Lateral moraine: disturbed by groudwater erosion

Conclusions

- The monitoring has confirmed a falling trend in the flow rate, following the retreat of area glaciers.
- At present, the **Cordillera Chila** mountain range no longer has any glaciers. The last of them melted between 2000 and 2007.
- The Cordillera Huayhuash mountains show a relatively slow retreat of valley glaciers in comparison with the neighboring Cordillera Blanca range → since 1957, glaciers have retreated at an average annual rate of 4 to 7 m, summary by 230 to 350 m.
- Systematic measurements of soil temperatures have shown an absence of long-term frozen soils in locations up to 5150 m above sea level.
- The lower boundary of the zone of mountain permafrost is, therefore, located higher than the literature indicates for this area.



Projects of the Czech Development Cooperation

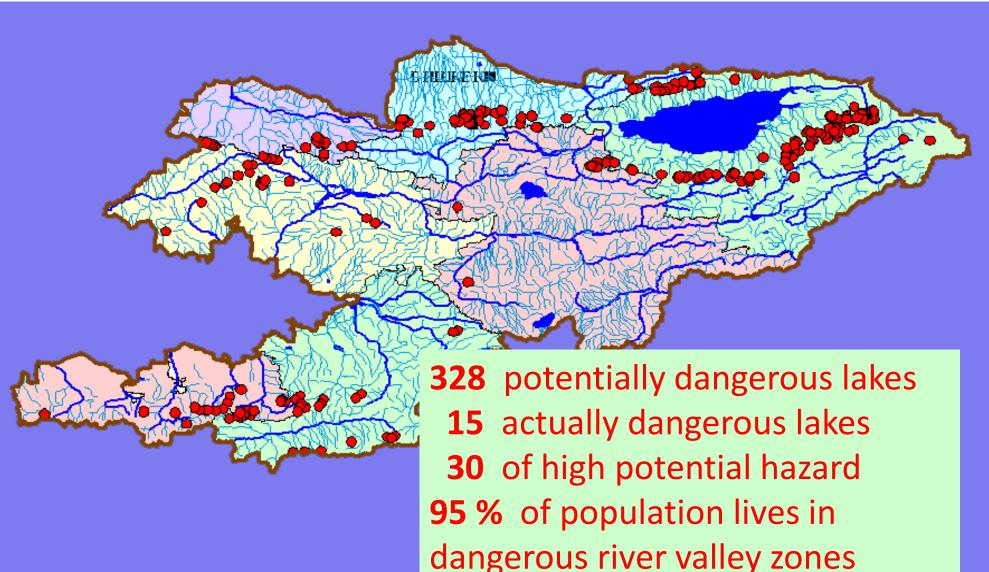
- Monitoring of high-mountain glacial lakes and protection of population against catastrophic consequences of floods caused by moraine dam failure (2004-2007).
- Risk analysis and limiting the consequences of highmountain lake dam failure (2007-2010).

Project funded by NATO SPS

 Glacier hazards in Kyrgyzstan: implications for resource development and water security in Central Asia (2012-2013)



The hazardous alpine lakes in Kyrgyzstan 1923 lakes covering more than 0.1 km² 100 lakes more than 1 km²



Lakes after outburst

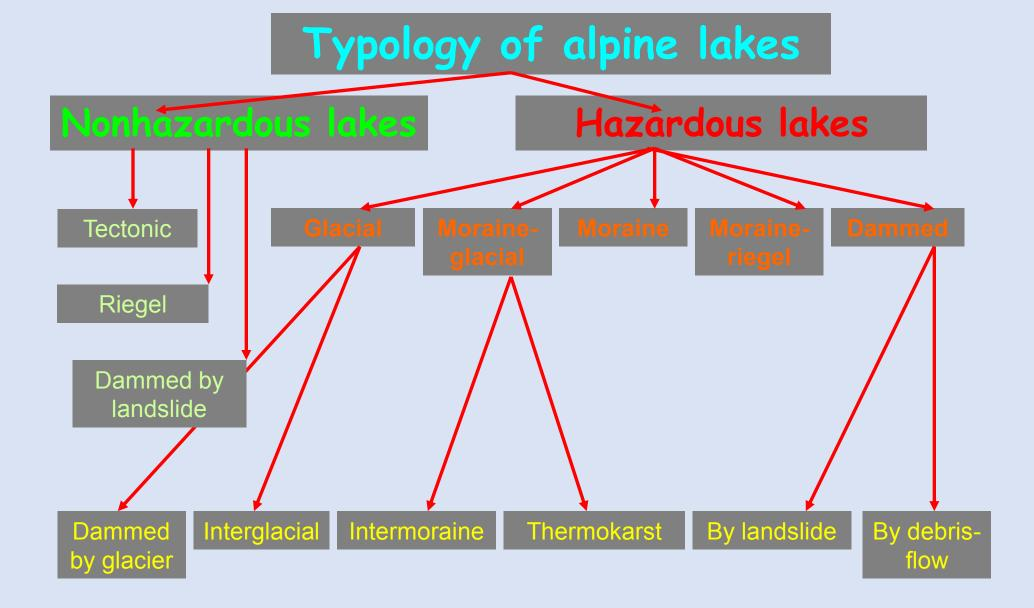


Outburst of Zyndan glacial lake, 24th of 2008



Genetic classification of lakes

- Monitoring of the mountain lakes in Kyrgyzstan was aimed mainly at evaluation of dam stability with regard to the risk of lake rupture and consequent occurrence of flood and stone flows ("sels").
- Genetic types of lakes in high mountain regions of Kyrgyzstan (according Jansky, Sobr and Yerokhin 2006):
 - tectonic, glacier, morainic-glacier, morainic, lakes dammed by a rock step and lakes dammed by a landslides





Glacial (proglacial) lakes: dammed by a glacier, situated directly in the body of a glacier or in the moraine on its contact

Glacier South Inylcek

Merzbacher lake


Glacier North Inylcek

Intraglacier lakes: formed in hollows of glaciers, mostly in places of large icefalls with a complicated system of underground canals





Stone flow (sel) after rupture of Ak-Sai lake in 1985 and 2014





Ioliday residence of President

rgzystan

Morainic-glacier lakes: a) subtyp - lakes of intramorainic depressions This type is developing in basins of intramorainic depressions after retreat of a glacier



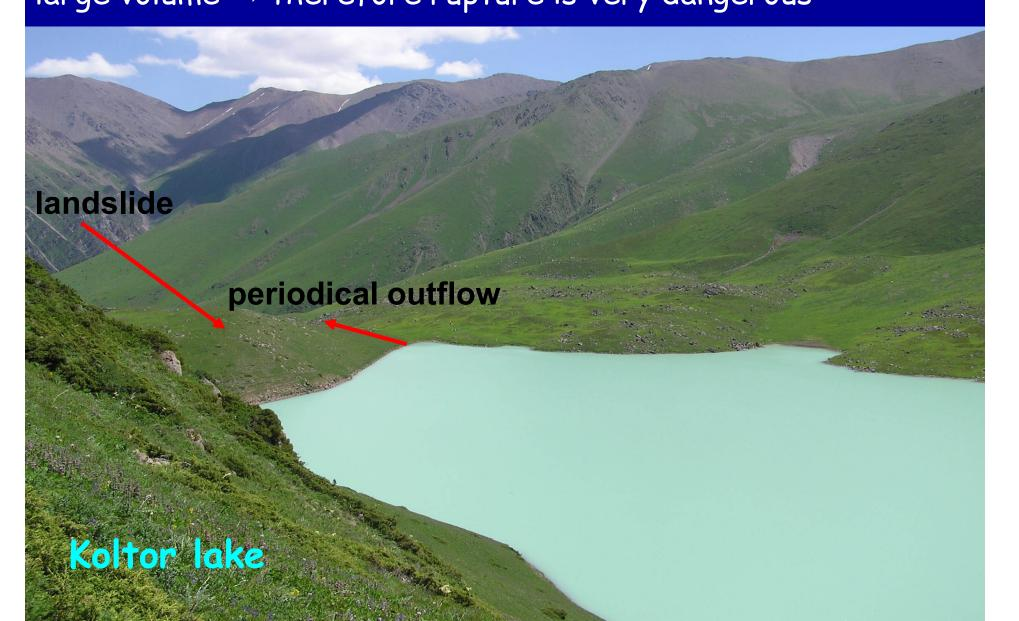
Morainic-glacier lakes: b) subtyp lakes of thermokarstic depressions








Lakes dammed by a landslides: large volume \rightarrow therefore rupture is very dangerous



Koltor lake: Superficial outflow after intensive precipitation

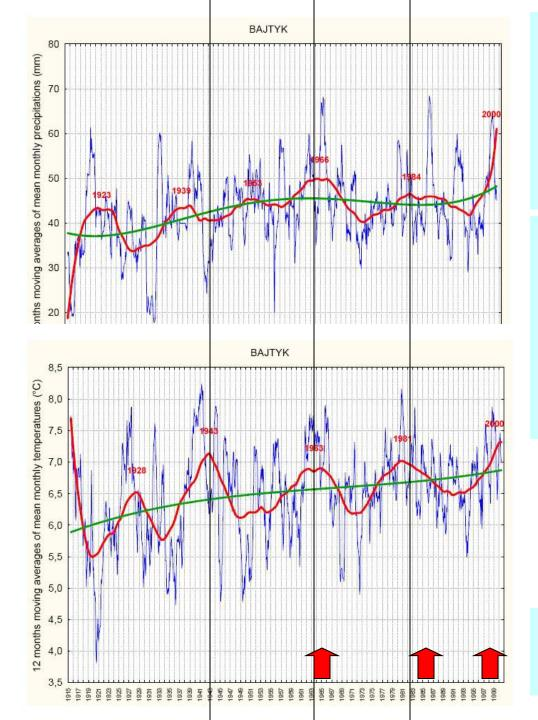


Koltor lake – new trouble



Erosion furrow at outer side of lake dam





Development of precipitations and temperature Baytyk station 1 579 mts a.s.l.

Precipitations:

15 years cycle until 1966, Change to 20 years cycle. Steep increase since middle of nineties.

Temperature: Regular 20 years cycle.

Clear correlation between precipitations and temperature In the middle of sixties and eighties

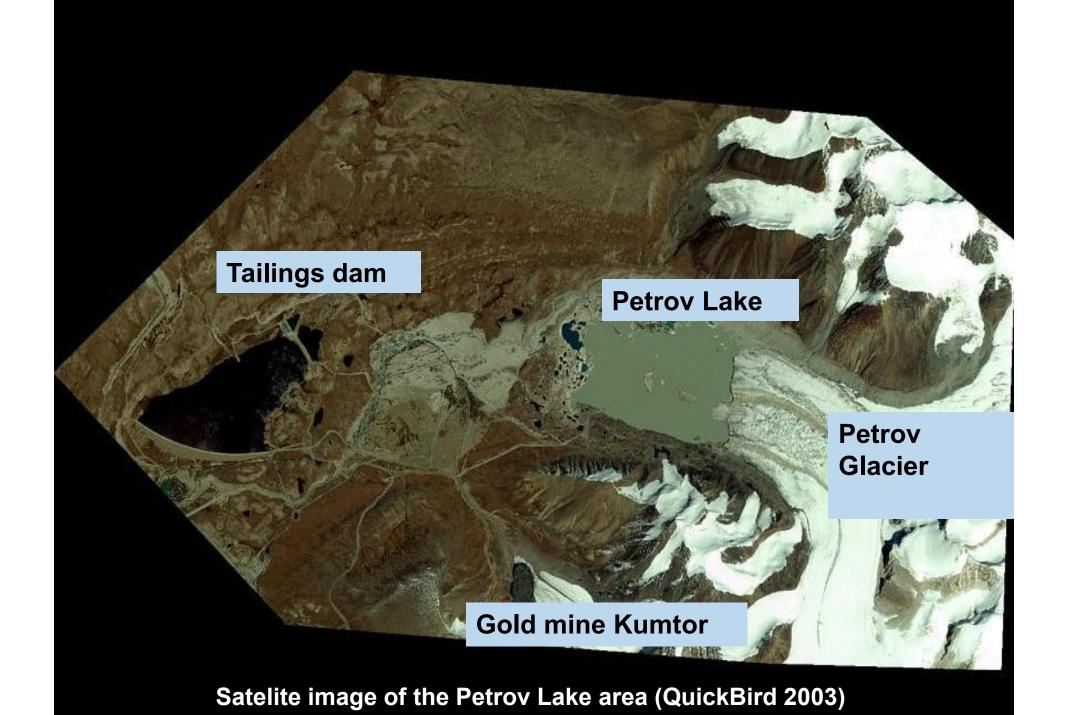
Highest number of disastrous outbursts in 1965-70, 1983-88, 1997-99

Petrov lake: an extremely dangerous evolution



Petrov lake : an extremely dangerous evolution

- Moraine-glacial lake: developed in basin of intramorainic depression after retreat of Petrov glacier.
- Is located in the foreground of the same-called glacier on the north-western slope of Ak-Sijrak massive in southern Tien-Shan.
- The moraine-glacial lakes are considered as the most dangerous type including 47 % of listed lakes.
- Petrov glacier is 69.8 km² large and 23 km long.



Bathymetry of the Petrov Lake

6.

Petrov

Glacier

Charles University in Prague 2006

Date of Measurements: 5-7 July 2006 Depth Interval: 1 m


Maximum Depth: 69.3 m Medium Depth: 15.4 m Total Perimeter: 17.0 km Surface Area: 3.9 sq km Volume: 60.3 mil. cubic m

metres

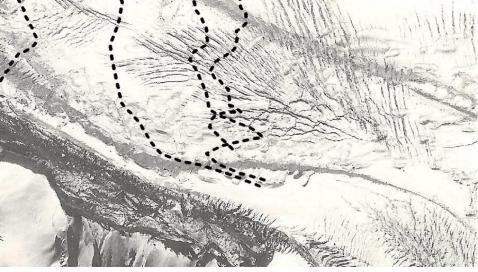
500


000



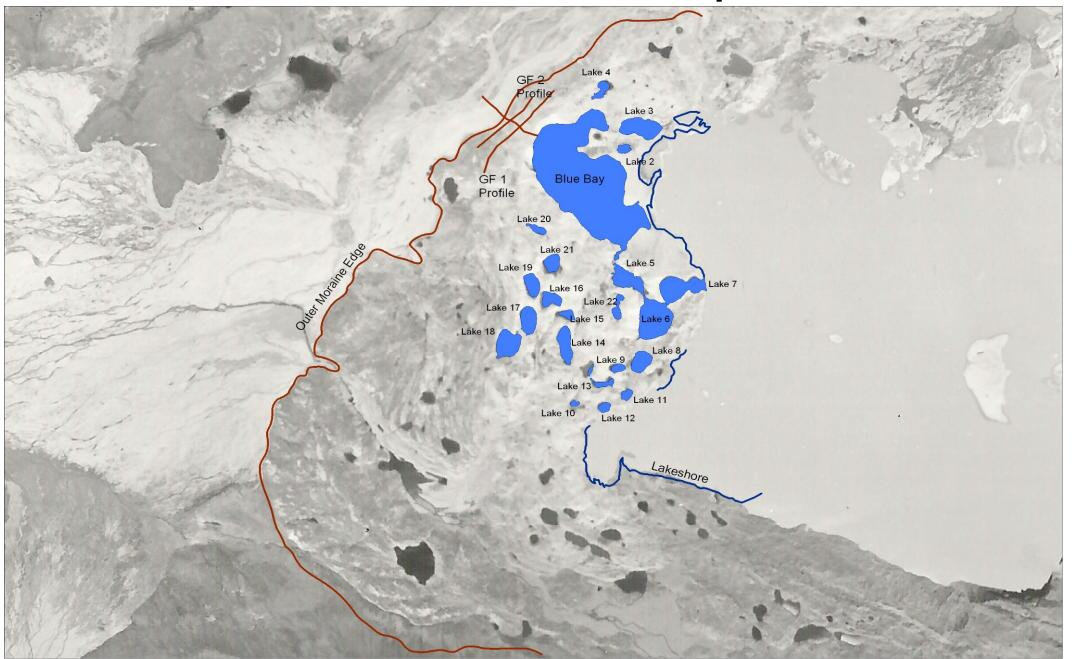


| | Total retreat (m) | Annual retreat (m/y) |
|-----------|-------------------|-------------------------|
| 1869-1957 | 1330 | 15.1 |
| 1957-1980 | 570 | 24.8 |
| 1980-1990 | 380 | 38.0 |
| 1990-1999 | 390 | 43.3 |
| 1999-2014 | 710 | 47.3 |





The lakes of thermokarstic depressions



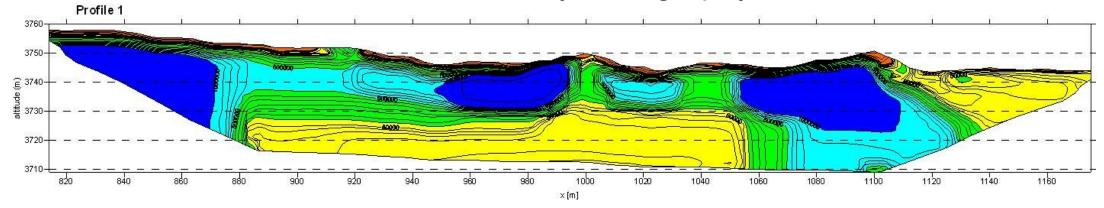
The moraine dam of the Petrov lake

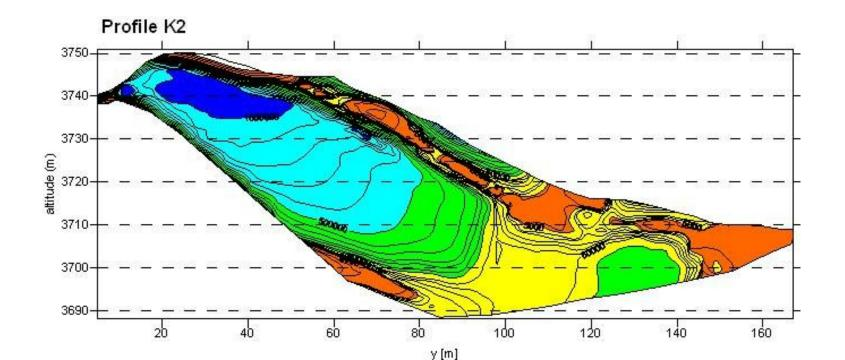
narow part of the dam

superficial outflow

Geophysical survey of Petrov lake dam

Resistivity tomography





Conclusions I

- The thermokarst processes caused by melting of the buried ice in the moraine dam of the Petrov lake most danger and very dynamic development.
- The surface area and volume of the retained water in the Petrov lake increase considerably.
- Enlarging of the lake size and volume together with weakening of moraine stability causes an extremely dangerous situation which could result in a large-scale natural catastrophe.
- In the case of the dam rupture the storage facility of highly toxic waste on the territory of the gold mine Kumtor could be washed out.



Adygine research station 3 700 mts a.s.l.





Klimatická stanice Adygine, 3700 m n.m., se satelitním přenosem, instalace červenec 2017

Research and monitoring station Adygine

The research programme of the station is aimed at:

- Monitoring of hazardous lakes
- Meteorological observations
- Hydrological measurments
- Glaciological research
- Other researches (geological, botanical etc.)



GENERAL CONCLUSIONS

- Retreat of most of glaciers at the heights of 3 500–4 000 mts a. s. l.
- Development of new lakes after frontal part of retreated glacier tongue
- Short life-time of recently appeared lakes, few years or even months
- Negative influence of current climatic changes:
 - increase of evolution dynamics,
 - more chaotic development of glacier complexes,
 - decreasing of ice core mass inside the moraine,
 - higher water outflow from melting glaciers and discharge variability of glacial rivers.
- Higer risk level due to more intensive exploitation of mountain valleys

Publications

- JANSKÝ, B., ENGEL, Z., ŠOBR, M., YEROKHIN, S., BENEŠ, V., ŠPAČEK, K. (2009): The Evolution of Petrov Lake and Moraine Dam Rupture Risk (Tien-Shan, Kyrgyzstan). Natural Hazards, Springer, 50, No. 1, pp. 83 -96.
- JANSKÝ, B., ENGEL, Z., ŠOBR, M. (2010): **Outburst flood hazard: Case studies from the Tien - Shan Mountains, Kyrgyzstan.** Limnologica, Limnologica-Ecology and Management of Inland Waters, 40(4), 358-364.
- ENGEL, Z., ŠOBR, M., EROKHIN, S. A. (2012): Changes of Petrov Glacier and its proglacial lake in Akshiirak massif, central Tien Shan, since 1977. Journal of Glaciology, International Glaciological Society, 58(208), 388-398.
- FALATKOVA, K., ŠOBR, M., KOCUM, J., JANSKY, B. (2014): Hydrological regime of Adygine lake, Tien Shan, Kyrgyzstan. Geografie, 119(4), 320–341

In preparation:

JANSKÝ, B., ŠOBR, M. edit.: The Lakes of Kyrgyzstan. Monography, Elsevier, 2019.

The scientists have a hard live...



