KompasWeb GIS of Masaryk University



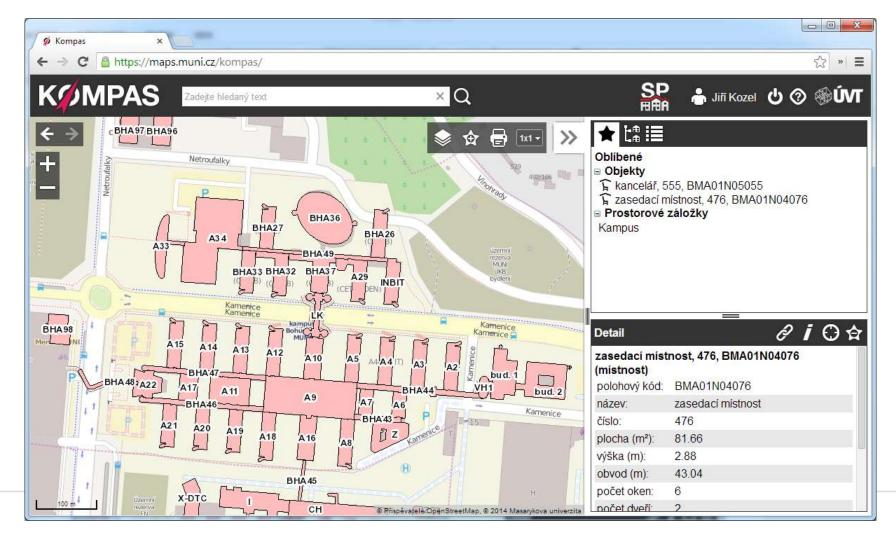
Jiří Kozel

kozel@ics.muni.cz

Institute of Computer Science, Masaryk University

https://maps.muni.cz/kompas





Kompas: Current Scope



Publish geodata of Masaryk University in the web map

- Buildings, floors, rooms, doors, ...
- Land cover (grass, parking, ...)

Make the geodata accessible

Text search, Identify in the map, Favorites

Fast response time

User Friendly Controls

Data in Kompas



More than 150,000 objects

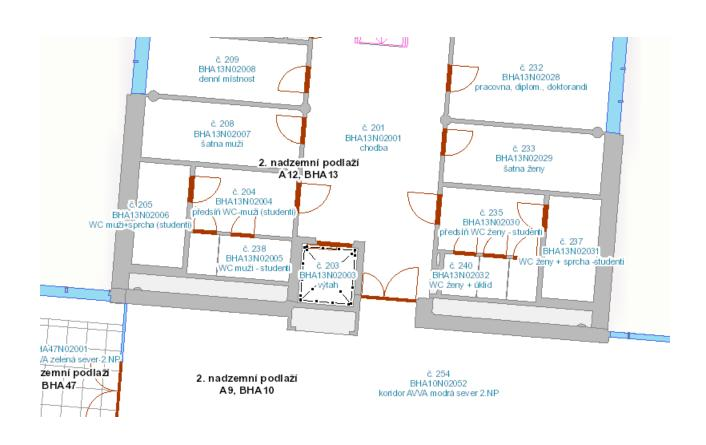
Every object may have two pieces of information:

- geometry
- attributes

Icon	Object Type	Map Symbol	Attributes
₹.	Organitional Unit	no	yes
♠	Locality	no	yes
â	Building		yes
E	Floor		yes
F	Room		yes
H.	Door		yes
	Door opening		no
⊞	Window		yes
	Wall		no
	Stairs		no
	Elevator		no
	Dropped Ceiling		no

Map: Inside Building





Map: Land Cover





Technical Background



Server

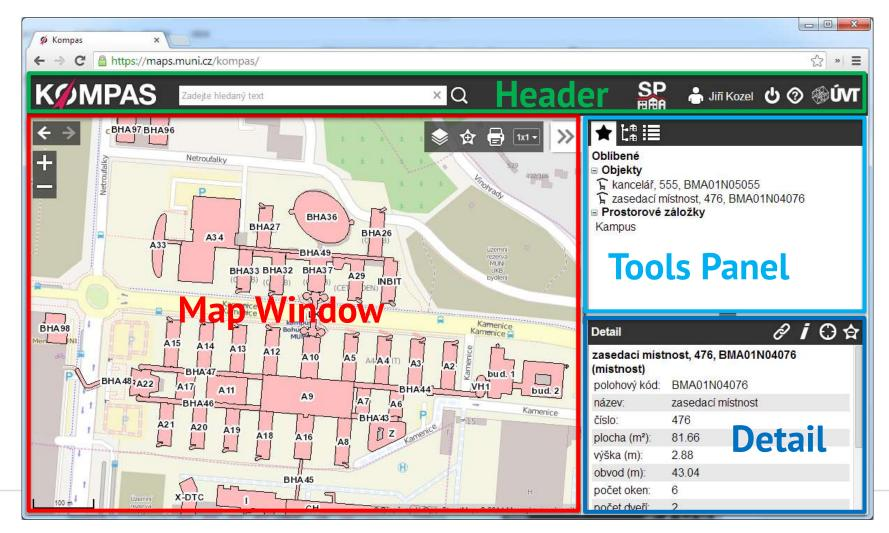
- ArcGIS REST
- ASP.NET, C#

Client

- HTML, CSS, SVG, JavaScript
- OpenLayers
- Google Closure

User Interface





Kompas: Future



Navigation

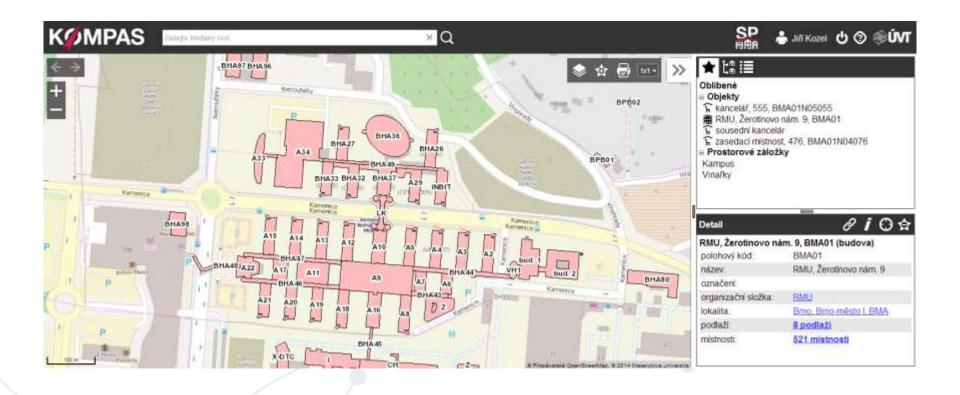
Find way from one room to another

Technological passport data

- Electricity, water network, ventilation, heating, ...

Access Rights

Per-attribute access control



Jiří Kozel
kozel@ics.muni.cz
Institute of Computer Science, MU