HCI LAB

PA198 **Augmented Reality Interfaces**

Lecture 8 Augmented Reality Applications

> Fotis Liarokapis liarokap@fi.muni.cz 08th October 2019

MUNI

-HCI

-HCI LAB

HCI LAB

An Augmented Reality Interface for Visualizing and Interacting with Virtual Content

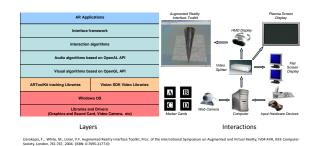
Liarokapis, F. An Augmented Reality Interface for Visualizing and Interacting with Virtual Content, Virtual Reality, Springer, 11(1): 23-43, 2007.

Archaeology

-HCI LAB.

-HCI LAB,

Augmented Reality Interface Toolkit



Marker Cards Weh Camera Plasma Screer B A D С HMD Display Augmented Reality Environment Video Splitter Flat Screens Input Hardware Devices

Touch Screen

-HCI LAB. Interface Visualisation Capabilities Visualisation - 3D models - 3D text - 3D sound – Videos - Pictures The GUI consists of: – Menu – Toolbar

- Status bar
- Dialog boxes

Augmented Reality Interfaces - Architectures for Visualising and Inte 1001 of Science and Technology, University of Sussex, Falmer, UK, 2005

Broken Artefact Augmentation

-HCI LAB.

-HCI



MUNI **HCI** LAB

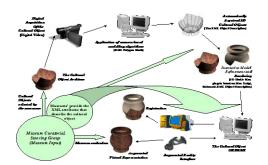
ARCO-An Architecture for Digitization, Management and Presentation of Virtual **Exhibitions**

White, M., Mourkoussis, N., et al. ARCO-An Architecture for Digitization, Management and Presentation of Virtual Exhibitions, Proc. of the 22nd International Conference on Computer Graphics (CGI'2004), IEEE Computer Society, Hersonissos, Crete, June 16-19, 622-625, 2004.

-HCI LAB-

Object Refiner

The ARCO Project (EU)

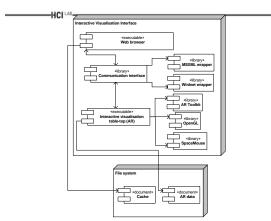


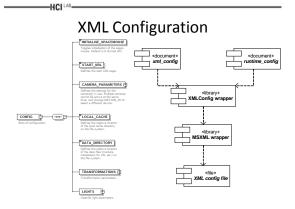
HCI LAB. **ARCO System Architecture** Content Production Content Management Content Visualization ACMA Acquisition Designing Virtu: Exhibitions Web + VR Presentation Object Database Modeller Web + AR Presentation

XDE

Data Exchange

ourkoussis, N., et al. ARCO A aphics (CGI'2004), IEEF Como anagement and Presentation of Virtual Exhibition June 16-19, 622-625, 2004. (ISBN: 0-7695-2171-1)





Interactive Visualisation AR

Liarokapis, F., Sylalou, S., et al. An Interactive Visualisation Interface for Virtual Museums, Proc. of the 5th International Symposium on Virtual Reality, Archaeology and Cultural Heritage, Eurographics Association, Brussels, Belgium, 6-10 Dec, 47-56, 2004. (ISBN: 3-905673-18-5)

Visualisation Techniques

-HCI LAB

HCI

-HCI LAB.



-HCI

Augmented Reality Exhibitions

- The AR application integrates two components:
 - Web browser
 - AR browser

-HCI LA



AR Artefact Visualisation, Victoria & Albert Museum Larokapis, F., Sylao, S., et al. An Interactive Visualiation Interface for Virtual Museum, Foc. of the 5th International Symposium on Virtual Reality, Archaeology and Cultural Hentage, Eurographic Association, Brouces, Balgion, ed Day 47-56, 2000, 1887: 2007;11:8.

Fishbourne Roman Palace Video



Magic Book ARCO Video



Navigation

HCI LAB

Evaluation of a Mobile MR Geovisualisation Interface

Liarokapis, F. Evaluation of a Mobile MR Geovisualisation Interface, Proc. of the 29th annual conference of the European Association for Computer Graphics (EUROGRAPHICS 2008), Eurographics, Crete, Greece, 14-18 April, 231-234, 2008.

Introduction

- Need for advanced geographical visualization systems
 - Majority of systems make use only of 2D images/maps to generate user views
 - Geographers are slowly moving from 2D to 3D
- Existence of advanced visualization techniques

 More user-friendly interfaces
 - Different technologies ranging from VR, AR to MR
 - Digital mapping offers the ability to use 3D including latitude, longitude and elevation
- Limited user-studies

-HCI LAB-

-HCI LAB-

Challenges

- Cognitive challenges
 - An order of magnitude greater than the problem solved in the contemporary systems on the market
 - i.e. GoogleEarth, Virtual Earth 3D, Satnav, etc
- Some of the constraints include:
 - Size/ power/ weight limits
 - Diversity of landmarks required
 - Problem of orientation

-HCI LAB.

- Wide spatial ability over a range of users

Important Issues

- Determine important issues for geovisualisation – Extensions to navigation
- Explore the following:

-HCI LAB-

- Appropriate visualisation domain
- Types of geographical information
- Best medium of interacting

System Architecture





Expert User Evaluation

· Six expert users

-HCI LAB

- Geography, Geovisualization, Mixed reality, information retrieval, human-computer interaction and psychology
- Average time was 30 minutes
- Aged between 30 to 50 years old
- Tested:
 - General issues about pedestrian navigation
 - Testing of four hypotheses for virtual navigation

Issues about Pedestrian Navigation

- Gather user requirements regarding to some of the issues related to urban navigation such as:
 User, environmental and external
- User-related requirements

-HCI LAR

- Speed (smooth or slow speed is preferred), FOV, Eve-level of view (not the bird's eye perspective), position of the user and navigator, orientation (relates to the FOV)
- · Environmental requirements
 - Road signs (when navigating in unfamiliar environments), mode of travel and the style of navigation, landmarks in combination with visual cues
- External requirements

-HCI LAB

-HCI LAB

 Use paper maps (2D maps) for urban navigation, (i.e. A-Z maps) but reading paper maps is difficult where digital maps save time

-HCI LAB

-HCI LAB

Hypotheses Testing



a. Textured vs. non-textured

- b. Correct vs. wrong vs. landmark texturesc. High resolution vs. low
- resolution textures d. High-detail vs. medium
 - detail vs. low detail

Textured vs. non-textured 3D map

- Use of textures is an appropriate way for visualization in virtual environments
 - Using textures is more appreciated than using no textures at all
 - Did not like the 3D map without textures because the textured model was more realistic
 - When navigating in the non-textured model they would not know where they were if they hadn't seen the textured model earlier

Correct vs. wrong vs. landmark textures

- Felt there was a difference between these models but could not work what was the difference!
 - They did not recognize if the textures were wrong
 - The result of this task shows that the mixture of realistic objects (textures) and abstract objects (non textures) does not make the model pleasant to use and use of landmarks aids navigation
 - All the participants agreed that landmarks are very important to virtual navigation

High resolution vs. low resolution textures

- Did not feel any difference between high and low resolution models
 - The speed is important and if the level of speed is constant, high resolution could be chosen as better option
 - It would be better if high resolution could be used in a 3D environment but is not necessary

High-detail vs. medium-detail vs. low detail

-HCI LAB.

- Although they preferred the full detailed model they generally did not like having too much detail
 - Preferred less but more realistic representation of the environment
 - Level of detail was sufficient and the virtual representation gave them a good idea about the real environment
 - The use of textual annotations that indicated buildings name was effective
 - It was also pointed that the extra street detail would be useful if used to distinguish one location from another

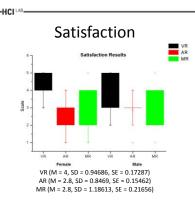
End-User Evaluation

- Determine user needs during geovisualization and spatial exploration
- 30 users – 15 male and 15 female
- Aged 18 to 43


-HCI LAB,

-HCI LAB.

- Users assessed in different issues:
 Satisfaction, interaction and comparison of Navigation Aids
- Two questionnaires
 - Open ended questionsScaling and multi-choice type questions
 - Scaling and main choice type questio




Comparison of Navigation Aids



 Male and Female

 3D map (M = 4.2, SD = 0.8469, SE = 0.15462), text (M = 3.96667, SD = 1.18855, SE = 0.217), 2D

 map (M = 3.76667, SD = 1.19434, SE = 0.21805), 3D sound (M = 3.5, SD = 1.3834, SE = 0.25257)



keyboard (M = 3.8, SD = 0.88668, SE = 0.16189) menu interface (M = 3.16667, SD = 1.17688, SE = 0.21487)

Follow-up Prototype

- Based on PDA
- Different tracking
 GPS & Compass
- Continuous development & evaluation

HCI LAB

A Mobile Framework for Tourist Guides

Liarokapis, F., Mountain, D. A Mobile Framework for Tourist Guides, Workshop on Virtual Museums, 8th International Symposium on Virtual Reality, Archaeology and Cultural Heritage (VAST '07), Eurographics, Brighton, UK, 26-30 November, 2007.

Introduction

- Heritage visitors often use electronic equipment

 Sound players, special headsets or personal computers equipped with multimedia applications
- Open-air heritage sites are expected to have a tremendous growth in the coming years
 - Mainly because of the advances in ubiquitous computing
- Mobile ubiquitous computing has contributed to the development of an emerging class of services
 - Known as LBS

-HCI LAB.

Provides information in relation to the spatial location of the receiver

HCI LAB.

-HCI LAB-

Mobile Computing

- Mobile devices present opportunities and constraints

 When extending map-based interface in a digital environment
- The major constraint is space
 Displays are typically less than 6x10 cm
- Need to reduce the volume of information
- Still further than for the case of the physical signAn opportunity is the ability to filter information
- according to the personal preferences — To display only information that they are interested in

Location Aware Services

- Display just necessary information

 About how industrial uses
 - of the land have affected the area though history
- Highly personalised maps

 Presenting one type of information at the expense of everything else
- · Location-aware interfaces



Mobile Framework

- The client-server mobile framework uses the capabilities of the Camineo Guide
 - Specifically designed to provide digital guides for tourism
 - A user-friendly traveling companion which reveals the richness of an area of interest
 - Portable and small, it is the same size as a Pocket PC or last generation mobile phone

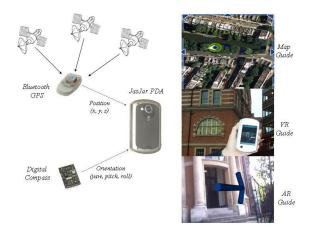


Development of LOcation Context Tools for UMTS Mobile Information Services (LOCUS)

- LOCUS allows users to switch rendering modes:
 - The traditional digital map guide
 - A virtual reality guide

-HCI LAB-

- An augmented reality guide
- This allows tourists to select the most appropriate presentation type according to their needs
- Provides both position and orientation real-time tracking in mobile devices
 - Operating anywhere and anytime



Mobile Heritage System

- Main objective is to provide advanced LBS to users delivered through a web-browser interface

 i.e. Pocket Internet Explorer
- I.e. Pocket Internet Explorer

-HCI LA

- In terms of functionality, it offers:
 Position and orientation information
 - 'Mobile search' options based on geo-referenced spatial database
 - Routing tools are developed to provide advanced navigational assistance to mobile users
 - Based upon the experience of previous users
 - Can suggest different routes depending on whether the journey is to be taken

HCI LAB

Variation in Temporal Proximity

- Calculate speed of movement for the edges of a transportation network
 - Speeds reflect the spatial behaviour of individuals



6am: least constrained

-HCI LAB

9am: more constrained

12pm: most constrained

Multimodal Mobile Guide Visualisation

- Diverse candidate interfaces for the presentation of spatially referenced information on mobile devices
- Opportunity of presenting spatially referenced information relative to the device user's current location
- Three alternative interfaces have been developed for the presenting information in situ including:
 - 2D map interface

-HCI LAB,

- Virtual reality map interface
- Augmented reality map interface

Spatial Localisation

- To provide effective location-based services, the continuous tracking of pose
 - Position (x, y and z)
 - Orientation (yaw, pitch and roll)
- Two different approaches were tested
 - A sensor-solution
 - A computer vision approach

Computer Vision Solution

- Based on the calculation of features belonging in the real-environment
 - Road-signs
 - Parts of buildings
- However
 - Very limited range of operation
 - Not a robust solution for unknown environments



Sensor Solution

- · Sensor-based solutions are more robust:
 - Can work everywhere, anywhere and at anytime
 - Provide sufficient accuracy for real-time navigation and wayfinding applications
- Sensor-based interface is designed to support mobile heritage guides through:
 - Self-localization
 - Orientation

-HCI LAR

– POI identification

Position Tracking

- In the initial prototype, Bluetooth GPS based on the SIRFStar III chipset have been used due to:
 - Small size
 - Long battery life
 - Massive correlation power

-HCI LAB

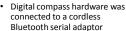
-HCI LAB

- In the final prototype, PDAs with assisted GPS embedded were used
 - i.e. HP 6915 PDA, Mio A701



Orientation Tracking

- Integration of a digital compass is not easy
 - Hardware is not packaged for consumer use
- Software integration needs to be implemented for the specific device



 A tool has been written to read the data strings from the selected COM port



Honeywell HMR3300

2D Map Interface

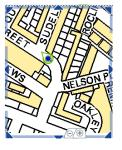
- In the pre-digital age, signage often showed maps with 'you are here' arrows indicating the location of the sign

 Location of specific features of interest was often shown on the map
- Sign designers would often have to decide upon the most pertinent information to display
- At the expense of features considered less important
 These many displayed a wide range of information
- These maps displayed a wide range of information from basic utilities to cultural information
 - i.e. Location of the most popular site attractions

Digital Map Mobile Interface

- The digital map interface includes four different representations of maps with different resolutions

 Can be accessed from the '.' and '+'
- buttons of the interfaceA coloured circle represents the
- position of the visitor and the arrow the orientation
- Visitors can interact with the map by selecting one of the eight arrow buttons using the stylus of the device



Virtual Reality Map Interface

- An alternative to the map interface on the mobile device is to use a mobile VR interface

 Realistic 3D representation of the map interface
- · Both maps and virtual scenes are abstractions of reality
- Whilst maps adopt an allocentric (bird's eye) perspective on a 2D abstraction, VR adopts an egocentric perspective on a 3D abstraction
- This perspective aims to mirror a visitor's perspective of a cultural heritage site

Virtual Reality Mobile Interface

- This virtual space can present further relevant information to visitors
 - Labels (such as building names) may be attached to objects in the scene,
 - Directions may be presented for a walking tour of a site
 - Anchor points may allow users to click through to reveal further background information about a feature





Augmented Reality Map Interface

- AR aims to combine real and virtual information within a single view
- In the past we have developed an prototype for UMPC that allows for the combination of 4 different types of information
 - 3D maps, 2D maps, text and spatial sound



Augmented Reality Mobile Interface

- However for PDA-based tourist guide applications textual information usually suffices
 - Orthogonal projection
 - Perspective projection

-HCI LAB.



Swiss Park Guide

- A location-aware mobile guide was implemented in the Swiss National Park
 Switzerland's only National Park, and is a site of great natural and cultural importance
- Visitors are attracted to the

 Dramatic, mountainous scenery

-HCI LAB

- Rare flora and fauna
 Study the history of human influence on the park
- The map was chosen as the primary interface for the system
 - All information stored in the information database was spatially-referenced



Personalisation

- To allow visitors to general personalised maps, information was structured according to activities:
 - Visitors participated in (e.g. hiking)
 - Frequently asked questions about facilities and access (service / tips)
 - Visitors' main interests (fauna and flora, habitats)
 - Other themes, based upon current exhibitions at the park
- Visitors could generate a bespoke map based upon their personal interest and current location
 - The locations of the sites of lime kilns in the park
 - The extent of the range of red deer
 - Places where the flower, edelweiss, is likely to be found

Personalisation Example



Distribution of red deer (darker brown, more likely to find red deer), relative to user's current location (the red cross)

Swiss Park Evaluation Results

-HCI LAB,

- An evaluation study was conducted with 87 participants

 Overall the user reaction to the guide was very positive
 - Considering the quality of the information presented by the device, 3/4 rated this as either 'very good' or 'good'
 - Some 2/3 considered the ease of information provision to be 'very good' or 'good'
- The approach of personalising the information presented to the user by filtering it according to the user's position appears to have been a valued strategy:
 - Over 40% of participants considered this filtered information retrieved to be 'very relevant'

Swiss Park Evaluation Results .

-HCI LAB,

- The 'search around me' filter was provided the most relevant information with 2/3 of the respondents saying that this provided 'extremely relevant' results,
- Over 90% claiming that results were either 'extremely relevant' or 'relevant'
- The 'search ahead of me' filter also performs well (89%)
 Claiming that results were either 'extremely relevant' or 'relevant', and half claiming that the results were 'extremely relevant'
- Presenting information over a map appeared to meet the needs of visitors:
 - 85% of participants found the maps showing information retrieved following personalised searches to be 'beneficial' or 'very beneficial'

City University Guide

- Another customisation that was performed is City University Guide
- A multimodal mobile guide was designed
 - Map, VR and AR domains
- The GPS is embedded on the mobile device while the digital compass is a separate component hidden inside a blue cylinder



Urban Mobile Guide

- Pedestrians can navigate intuitively within the real environment using both position and orientation information on a mobile virtual environment
 - Dynamic switching of camera viewpoint from the pedestrian view to a birds-eye view can be accessed from the menu buttons

-HCI LAB




Virtual Pointer

- The digital compass can be also used as a virtual pointer to provide information about the surroundings such as:
 - 'What is the name of the building?'
 - 'How far it is located from me?'



AR POI Textual Presentation





Examining User Experiences in a Mobile Augmented Reality Tourist Guide

Střelák, D., Škola, F., Liarokapis, F. Examining User Experiences in a Mobile Augmented Reality Tourist Guide, Proc. of the 9th International Conference on PErvasive Technologies Related to Assistive Environments (Petra 2016), ACM Press, Corfu Island, Greece, 29 June - 1 July, Article No. 19, 2016.

- The aim of this work was to design, implement and evaluate an AR touristic guide for mobile devices
 - Must present interactive historical information to tourists
 - As a case study the historic city centre of Brno (Czech Republic) was selected



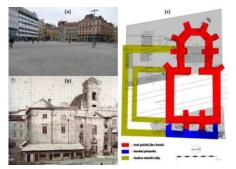
Modeling of Church

- City centre of Brno, main square a church used to be there
 - St. Nicolas church was modeled in 3D
 - Using old photographs and plans
 - 7400 polygons

-HCI LAR

-HCI LAB

HCI LAE



Original information (a) church outline in the pavement (b) perspective grid to estimate sizes, (c) church blueprint

Natural Feature Tracking



Feature tracking (left) without verification line, (right) with verification lines behind 3D cube

Manual Pose Adjustment

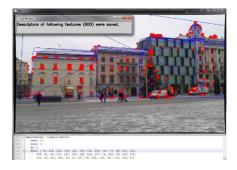


-HCI LAB-

-HCI LAB.

-HCI LAB.

Found Features and Descriptors



HCILAB

Sensor Solution

- The sensor AR solution is using two types of sensors:
 - Rotation vector

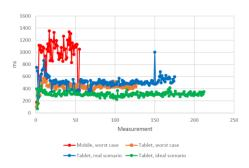
-HCI LAB-

- Combination of accelerometer and geomagnetic sensor
- Events generated by the latter sensors, contain raw information without any pre-processing or filtering
 - Linear interpolation between previous value and new value is used to smooth the data

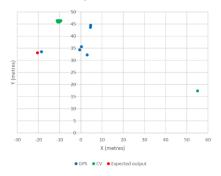
Video

<u>https://dl.dropboxusercontent.com/u/567914</u>
 <u>85/petra.mp4</u>

Computer Vision Detection Time



GPS vs. Computer Vision Accuracy



User Evaluation

- 30 healthy participants
 15 males, 15 females
- Two questionnaires
 - Cognitive workload
 - Presence

-HCI LAE

-HCI LAB.

-HCI LAB

HCI LAB

-HCI LA

-HCI LAB.

Qualitative Evaluation

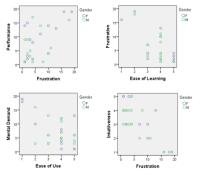
- In general easy to use and interesting application
- However some comments:
 - The design of the application needs to be changed to be more intuitive
 - Some form of interactive tutorial should be embedded directly into the application, explaining its controls

Quantitative Evaluation

		Ease of Learning	Satisfaction	Adjustment to AR	Intuitveness	Mental Demand	Frustration
		Learning					
Ease of Learning	Pearson Correlation	1	.280	.668	.672	582	660
	Sig. (2-tailed)		.133	.000	.000	.001	.000
	N	30	30	30	30	30	30
Satisfaction	Pearson Correlation	.280	1	.129	.368	218	177
	Sig. (2-tailed)	.133		.495	.045	.247	.350
	N	30	30	30	30	30	30
Adjustment to AR	Pearson Correlation	.668	.129	1	.709	718	745
	Sig. (2-tailed)	.000	.495		.000	.000	.000
	N	30	30	30	30	30	30
Intuitiveness	Pearson Correlation	.672	.368	.709	1	709	719
	Sig. (2-tailed)	.000	.045	.000		.000	.000
	N	30	30	30	30	30	30
Mental Demand	Pearson Correlation	582	218	718	709	1	.698
	Sig. (2-tailed)	.001	.247	.000	.000		.000
	N	30	30	30	30	30	30
Frustration	Pearson Correlation	660	177	745	719	.698	1
	Sig. (2-tailed)	.000	.350	.000	.000	.000	
	N	30	30	30	30	30	30

Overview of significant correlations

Significant correlations



Results

- Results showed that users found the sensor approach easy to use and intuitive
- The majority reported fast adaptation to the AR application
- As far as gender differences are concerned, females were more satisfied with the AR experience compared to males and also reported higher temporal demand
- Overall, feedback showed that AR technology has all the potential to be used for tourist guides since it is easy to use and intuitive

-HCI LAB-

-HCI LAB-

HCI LAB

Augmented Reality Environmental Monitoring Using Wireless Sensor Networks

Goldsmith, D., Liarokapis, F., Malone, G., Kemp, J. Augmented Reality Environmental Monitoring Using Wireless Sensor Networks, Proc. of the 12th International Conference on Information Visualisation (IV08), IEEE Computer Society, 8-11 July, 539-544, 2008.

HCI LAB-

-HCI LAB-

-HCI LAB-

Introduction

Environmental

Monitoring

- Research within the WSN community has led to the development of new computing models
 - Ranging from distributed computing to large-scale pervasive computing environments
- This rapid evolution of pervasive computing technologies has allowed the development of novel interfaces
 - Capable of interacting with sensory information originating from the environment with little or no manual intervention
- Although a number of technologies are able to perform natural interactions, pervasive AR is one of the strongest candidates

Augmented Reality

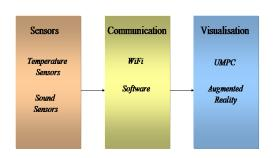
- AR allows for seamless integration of virtual and real information in real-time
- An efficient AR system consists of:
 - Real-time video capture, high-speed image processing, virtual world handling, registration and realistic rendering
- Pervasive AR interfaces can support sensor networks to capture
 - Sound, temperature, etc

-HCI LAB-

SensAR

- An environmental monitoring prototype that uses WSN to gather temperature and audio data about the user's surroundings
- SensAR displays the environmental information in an understandable format using a real-time handheld AR interface
- Participants can visualise 3D as well as textual representations of the sound and temperature information in a tangible manner

System Architecture



Hardware

- Sensors Gumstix Verdex XM4-bt
 - Intel XScale PXA270 400MHz processor, 16MB of flash memory, 64MB of RAM, a Bluetooth controller and antenna, 60-pin and 120-pin connectors for expansion boards, and a further 24-pin flex ribbon connector
- Visualisation VAIO UX UMPC
 - Intel® Core™ Solo Processor at 1.3MHz, wireless 802.11a/b/g, 32GB hard drive, 1GB SDRAM, 4.5" touch panel LCD, a Graphics Accelerator and 2 built-in digital cameras

Software

- A generic interface to the I²C bus has been implemented to allow access to data from the sensors
- The API supports other I²C enabled devices such as digital compasses, pressure sensors, accelerometers, and light meters
- The framework supports a range of communication protocols, offering the choice of:
- Bluetooth, WiFi and Ethernet based data transfer
- The client framework is based on:

-HCI LAB.

- VRML for 3D environmental representations
- OpenGL API for the graphics rendering
- GLUT API for textual augmentations
- Tracking of the user is based on ARToolKit

Method of Operation

- Users can navigate inside the room by moving the UMPC and detecting different markers
- SensAR checks each video frame for predetermined patterns

 Current version uses 12 patterns
- The markers are placed so that the centre of the pattern is halfway up the height of the wall
- For each marker different sound and temperature sensors are attached



Best Marker Detection

- Choosing the best marker gives the ability to detect each marker (the one easiest to detect)

 This is done using marker confidence levels
- For every frame the application
 - Iterates through each marker that is in sight
 - Reads the confidence level of that marker
 - Stores the highest one



Handheld AR Interface

- A handheld AR interface has been implemented to allow users to experience the environmental information gathered
- Sensors collect sound and temperature level data at various points in space and relay this information to SensAR
- A user interface is then used to seamlessly superimpose computer generated representations of sound and temperature based on the readings of these sensors



Handheld AR Interface .

- One of the versions of our program also includes a 3D representation of the entire room
- This is projected over the real room in AR environment



(a)

Environmental Data Visualisation

- There is an open issue of how to visually represent environmental data coming from the WSNs
- One of the aims of this work was to select an appropriate metaphor to assist users in rapid interpretation of the information
- After some informal evaluation, it was decided to represent the environmental information through the use of
 - a 3D thermometer
 - a 3D music note

-HCI LAB.

Environmental Data Visualisation .



Low Levels of Sound and Temperature

-HCI LAB-

HCI 🛜

High Levels of Sound and Temperature

-HCI LAB-

Video SensAR





Environmental Monitoring Video

https://www.youtube.com/watch?v=lgVGlahHM8o

-HCI LAB.

-HCI LAB-

Discussion

- SensAR, a prototype mobile AR system for visualising environmental information including temperature and sound data was presented
- Sound and temperature data are transmitted wirelessly to our client which is a handheld device
- Environmental information is represented graphically as 3D objects and textual information in real-time based AR
- Participants visualise and interact with the augmented environmental information using a small but powerful handheld computer

Future Work

- Integrate more sensors including
- Light, pressure and humidity
- Improve immersions
- Head-mounted display that includes orientation tracker
 Improve interaction
- Digital compass, a VR glove and the Wii controller
- Evaluation
 - Extensive user studies

HCI LAB

A Pervasive Augmented Reality Serious Game

Liarokapis, F., Macan, L., Malone, G., Rebolledo-Mendez, G., de Freitas, S. Multimodal Augmented Reality Tangible Gaming, Journal of Visual Computer, Springer, 25(12): 1109-1120, 2009.

-HCI LAB-

-HCI LAB.

Introduction

Games

- The use of serious games in virtual worlds
 - Opens up the possibility of defining learning gamebased scenarios
 - Enables collaborative or mediated learning activities that could lead to better learning
 - Engage learners with these in a multimodal fashion (i.e. using different senses) helping learners to fully immerse in a learning situation
 - Multimodal nature shares resources, spaces and ideas

HCI LAB

-HCI LAB-

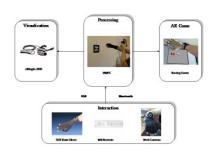
Pervasive AR Gaming

- Pervasive games can have educational aspects and the whole idea of playability in pervasive games is:
 - Player's interaction with the physical reality
 - Accessibility space that is the key to the oscillation between embedded and tangible information
- AR refers to the seamless integration of virtual information with the real environment in real-time
- AR interfaces have the potential of enhancing ubiquitous computing environments
 - By allowing necessary information to be visualized in a number of different ways depending on the user needs

Motivation

- The main objective of the research is to design and implement generic pervasive interfaces that are user-friendly and can be used by a wide range of users including people with disabilities
 - A pervasive AR serious game that can be used to enhance entertainment using a multimodal tracking interface
 - An AR pipes game is under development

Architecture



Multimodal Interaction

- The main objective of this work was to allow for seamlessly interaction between the users and the superimposed environmental information
 - Hand tracking

-HCI LAB.

- Head orientation
- Wiimote interaction
- Pinch glove
- UMPC

Multimodal Interaction Examples

-HCI LAB-


-HCI LAB,




AR Racing Game

- The main aim of the game is to move the car around the scene using the Wimote without colliding with the other objects or the fountain
- Virtual objects can be rearranged in real-time by picking and dropping them anywhere in the arena

-HCI LAB.



AR Picking

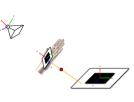


AR Occlusion

- Once the hand moves to interact with the AR game it obscures a real-world visual marker
 - Multiple marker tracking based on a confidence rating was implemented to represent a single object or set of objects
- The superimposed graphics would be drawn over the camera feed regardless of the real world objects and their position
 - The game uses a 3D model of a hand and places it over the known position of the user's hand, based on the marker position
 - Depth test algorithms check if it is closer to the camera than the other models in the scene

AR Firing

- By making a predetermined gesture, detected by the glove, a user is able to fire a virtual projectile into the scene
- Determine the direction a projectile would travel from the hand and whether it would intersect with other objects in the scene



Collision Detection


-HCI LAB.

- Using bounding boxes around each of the items in the scene and one to encompass the user's hand, intersection testing was used as a simple method of collision detection
 - The car is not able to cross the boundaries of the game board and its progress is impeded by the other obstacles
- Collision detection also enables the program to determine when the user's hand in the real world is intersecting with an object in the virtual scene

Spatial Sound

-HCI LAB.

- Spatial sound was superimposed to enhance the level of immersion
 - Examples of sound sources defined include 'engine' and 'collision'
- As the car is started and directed away from the centre of the camera's view the sound of its engine gradually reduces in volume
 - Depending on the direction of movement taken the balance of stereo sound is altered accordingly
- The volume is relative to the positions of both the camera and the 'engine' and/or 'collision'



Initial Evaluation

- Up to now the game has only been qualitatively evaluated in two demonstrations at:
 - Cogent Computing Applied Research Centre
 - Serious Games Institute

-HCI LAB.

• Tested based on 'think aloud' evaluation technique

Cogent Demonstration

- Two tasks were examined:
 - Wiimote interaction

-HCI LA

- The feedback received was positive from all users
- Although it is possible to detect the yaw rotation against one area, it is impossible to identify different IR sensors placed around the whole environment
- Pinch glove interaction
 - All users agreed that it is very intuitive to perform the preprogrammed operations
 - Some felt the test could incorporate more visualisation techniques, such as changing colours and the ability to activate / deactivate textual augmentations.
 - UMPC interaction is tiring with one hand only

SGI Demonstration

- Demonstrated in an internal event with 20 visitors
- Initial feedback received stated that the game is very realistic in terms of interactions and enjoyable to play
 - The idea of picking virtual objects and placing them in arbitrary positions was very enthusiastically received.
 - Most visitors felt that tangible games presented potential for the next generation of gaming
- On the negative side, users:

-HCI LAB.

- Preferred to experience a more complete gaming scenario including a score indicating successful achievements
- Requested more objects in the scene (i.e. obstacles), multiplayer capabilities (i.e. more racing cars) and more tracks with different levels of difficulty

Pile AR Game



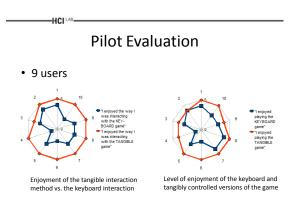
-HCI LAB-

Initial Setup

-HCI LAB-

-HCI LAB-

Game in progress



Discussion

- Pervasive computing has the potential to change a number of applications that we perform in our day-to-day activities
- A generic pervasive AR gaming system was presented allowing users to interact using a pinch glove, a Wiimote, through tangible ways as well as through I/O controls of the UMPC
- Initial evaluation results were very encouraging and provided us with useful recommendations for future work

Future Work

• More games will be designed

-HCI LAB-

- Another prototype is under development
- Integration of more interaction sensors
 - i.e. 3DOF orientation devices
- Graphical user interface more user-friendly
- More complex spatial sound system
- Speech recognition to enhance the usability of interactions

Music

-HCI LAB-

-HCI LAB-

HCI LAB

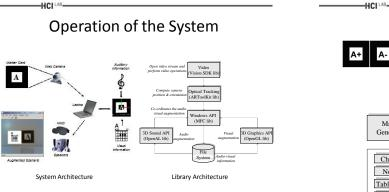
Augmented Reality Scenarios for Guitar Learning

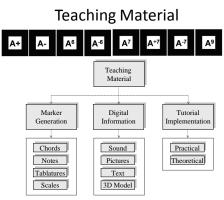
Liarokapis, F. Augmented Reality Scenarios for Guitar Learning, Proc. of Theory and Practice of Computer Graphics 2005, Eurographics UK Chapter, Eurographics, University of Kent, Canterbury, UK, 15th-17th June, 163-170, 2005.

Introduction

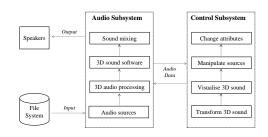
-HCI LAB.

- An experimental AR system capable of simulating and superimposing 3D audio and 3D visual information is presented
- The aim of this work is to teach the basics of electric guitar in a more efficient way than the traditional methods through the use of a prototype AR interface toolkit
- Learners are not required to have previous musical experience although they must be familiar with a computing environment





Audio Architecture



AR Scenarios



-HCI LAB.



Example of a theoretical scenario


Textual augmentation of guitar parts





Example of a practical scenario

Augmenting Lyrics and Chords



AR Music Video 1

-HCI LAB.

-HCI LAB.




-HCI LAB-

AR Music Video 2




AR Music Video 3



Pilot Evaluation

9 user evaluation

-HCI LAB-



Conclusions

• Numerous applications exist

-HCI LAB-

- Today we illustrated some of them
- Will see more robust applications in the near future
 - Hardware technology is there
 - More software solutions are required

07/10/2019

Questions

-HCI LAB,

