ENERGY AND URBAN SYSTEMS



Using ecological analysis methods to understand urban systems

a new paradigm

Environmental concerns have become of paramount importance.

Certain global problems may soon be *irreversible* (e.g., deforestation, extinction, soil loss, climate change).

These are *systemic problems* that cannot be understood in isolation but rather are interconnected and interdependent.

Solutions may be simple but will require a radical shift in our perceptions, our thinking, and our values.

Humans unwittingly express and incorporate their paradigmatic priorities – their societal organizing principles – in their built environment Medieval cities dominated by churches

19th and early 20 century American cities don

ated by business

A new paradigm that includes ecological principles and livability?



Urban Ecosystems Socio-ecological-economic systems

Three issues:

- 1) understanding a city as a system
- 2) understanding specific environmental impacts of cities
- 3) understanding a city as a sense of space (human niche)

A. City as system

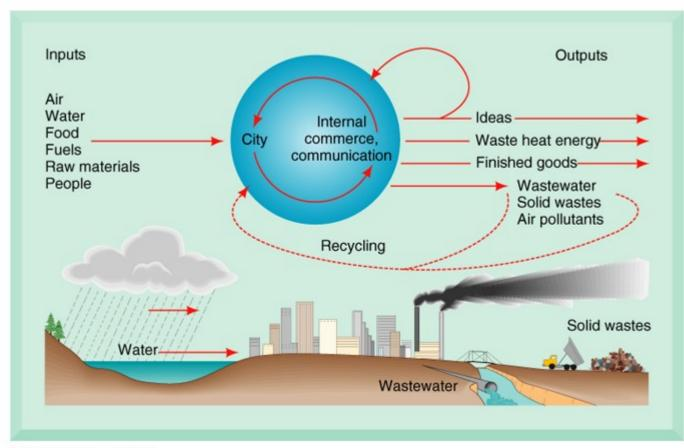
Inputs: air, water, food, fuels, raw materials, people Outputs: waste heat, finished goods, ideas, wastewater, solid wastes, air pollutants



"Systems theory is, strictly speaking, not a theory of systems, but of system-environment distinctions."

1) City as system:

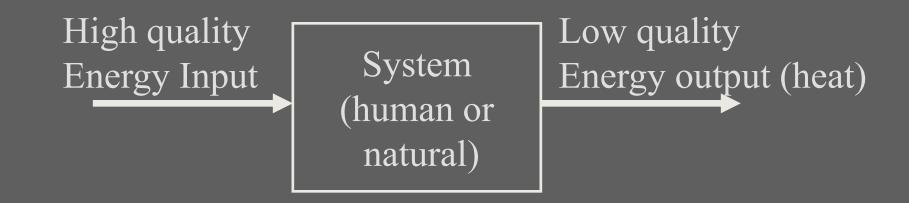
Inputs: air, water, food, fuels, raw materials, people Outputs: waste heat, finished goods, ideas, wastewater, solid wastes, air pollutants



Copyright 2000 John Wiley and Sons, Inc.

Thermodynamically, Open Systems

...build and maintain order and organization by taking in high quality energy, using it, and passing degraded energy outside of the system.



B. Impacts on Environment

Loss of habitat Impervious surface increase Alter biogeochemical cycles Water - increases runoff & flooding (faster & higher peak) Nitrogen - air pollution (smog) Phosphorus - water pollution (runoff, wastewater) Sulfur - air pollution (acid rain) Carbon - GHG emissions Microclimate changes **Transportation requirements**



3) Built Environment - We define our space (landscape): Space defines us

Places of quality and character need a successful definition of space

Quality of life = quality of (public) spaces







What are the key features of cities?Do we feel comfortable, safe?Is it convenient?Is it efficient?Does it provide the homes, jobs, services and ability to access them that we need?



Due to continued disinvestment since the 1950s, most American cities* today fail to provide this sense of place or to function as places to live, work, and play. They were allowed to fail by public and private choices and instead they are mostly seen as places to visit (for work or entertainment).

*With some notable exceptions (NYC, Boston, San Francisco, Chicago, Portland, Washington DC, Baltimore?)

How did it get to be that way? Response to what? Consequences of what?

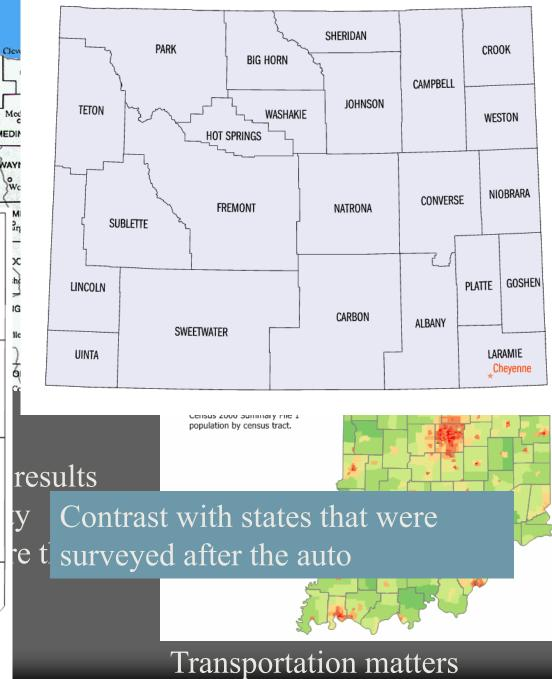
Late 1800s early 1900s - fossil fuel age brought on:

- 1) New transportation methods
- 2) New industries

"It's a simple rule: How we get around determines how we live. But it's a rule we still haven't grasped. Transportation determines the form of our places." p. xi. *How Cities Work: suburbs sprawl and the road not taken*. Alex Marshall. 2000.



Carris.





European Settlements and Indian Tribes, 1750

Transportation matters

White

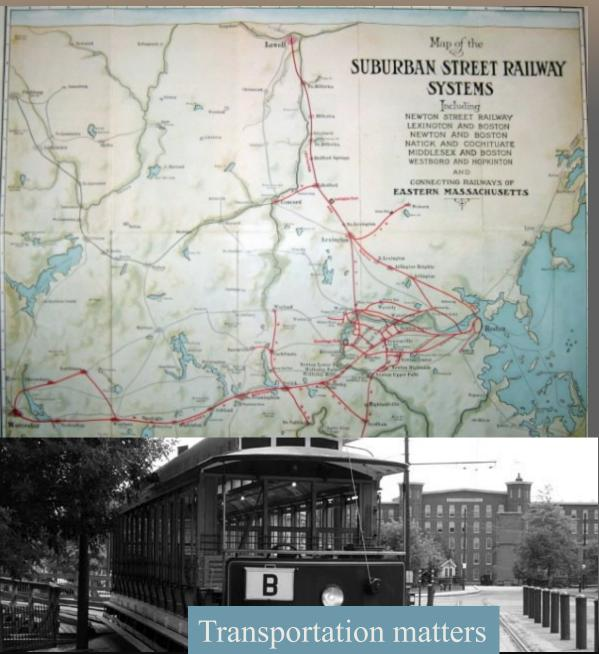
Albam


New Brun

Rise of train and streetcar extended the distances

Garden City (Ebenezer Howard 1898): decentralize, disperse into smaller populations built mainly in suburban settings or at the fringe of cities.








From 1950 onward almost all investment went to roads which cover the landscape



2) Response to industrialization was ZONING, end result is elimination of mixed-use.



Mixed use



THE RESULT: SPRAWL

Sprawl is low-density development beyond the edge of service and employment, which separates where people live from where they shop, work, recreate, and educate - thus requiring cars to move between zones.


Leads to auto dependency

Auto dependent societies:

- 1) Cost to individual, to society (cost of services)
- 2) Safety traffic deaths and injuries
- 3) Environment burning of fossil fuels, removing habitat, changing hydrology

4) Psychological cost – isolation, anti-social behavior, young and the elderly not participating, ugliness of the built environment

Brought to you by the good folks at: Colleging



Cost to society Federal State County Local taxes For roads and services: police, fire, mail, water, trash removal

SPRAWL costs more than higher density


Cost to individual Location Efficient Average American Auto Dependent Environment Family Exurbs 32% 32% 32% 43% Housing Housing Housing 59% sposabl \$005a

Safety

In 2010, 32,885 deaths from car crashes. Leading cause of death for U.S. teens, about 2,700 teens aged 16–19 were killed (~7 per day) and almost 282,000 were treated and released from emergency departments for injuries suffered in motor-vehicle crashes.



More than 2.3 million adult drivers and passengers were treated in emergency departments as the result of being injured in motor vehicle crashes in 2009. The economic impact is also notable: the lifetime costs of crash-related deaths and injuries among drivers and passengers were \$70 billion in 2005.



Indirect Costs as well

ORIGINAL CONTRIBUTION

Impact of Changes in Transportation and Commuting Behaviors During the 1996 Summer Olympic Games in Atlanta on Air Quality and Childhood Asthma

Michael S. Friedman, MD Kennith E. Powell, MD, MPH Litri Hutwagner, MS Lellog M, Graham, MD W, Gerald Tengue, MD

Destruction and the approximation of the second public health problem. In the University of the second public health problem. In the University of the second problem is a benefit of the second problem in the second problem and youth young it than 18 years. Nomerous studies have the concerned atteing the morbidity, monthly, on a very line of a studies have the concerned atteing an an entry second.

Experimental, laboratory, and epidemiologic studies in the last several. years have finited high concentrations. of known air pollutants to requirately health problems, most usuably assocrabasions of asihma." " However, opquality are mee. One study found a decrease in particulate pollution and respratory hospital admostors associated with the closure of an industrial factory in that community.²⁴ To our knowledge, no study has examined the MMA comparative Impact of improved came policities for un extended period of time on asthema - ozone (ie, daily peak of 50-100 ppb) examplifying or other markers efashma morbidity. Also, the event to - Jeets asthma morbidity remains conwhich moderate concentrations of interestal 218

Context Vehicle extensis is a major source of accree and other all polutions. Although high ground level acome polution is stockated with individual mercesse in asthma modulity, the impact of algorization and there are not a constry and other source and the stockated according to the stockate major is an according to the stockate according the stockate according to the stockate

per Genes and tensormiant changes in an quality and childrend automation. Design: Ecological study comparing the 17 cays or the Grampic Games (July 19-August 4, 1996) to a batchine period constrainty of the 4 works before and 4 weeks after the Obsence Games.

Setting and Subjects. Children ages 1 to 16 years where wild in the Sister for an order of the Sister for the S

Main Outcome Measures. Chywler active site and hospitalizations for aithma (adhina events) and non-efficient senits, consentrations of major ar polatants, meteore ogical works ex, and in this courts.

Internovstandies have documented active
 Resette During the Optimal: Games, the number of active versets sections in different populations. The randomization of feet and the optimal of the optimal optima

Conclusions: Efforts to reduce deviation in effic congestion in Adunta during the 23 yr pp Game availed in densered toil a derivity, expectely average the citicationers ing period. This was associate with a problem define to the possible support for efthe state of childhood estima events. There does problem and spminarity lower rates of childhood estima events. There does problem and sptosts to reduce an pollution and represented to when a reduce when it rating wear and the state of th

cache (in, daily peak of 30,100 ppb). **a trade of the order of the order**

(5300) American Medical Association: All sights reserved.

Propagate by KANA, 19 and york, 2001 - Val. 195, 56-7, 2007

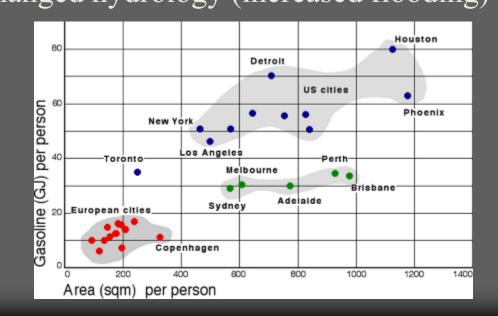


23% drop in Auto Traffic 28% drop Ozone 42% drop in Asthma attacks

Drive less = better health

Environmental Impacts of sprawl

Traffic congestion Longer commutes <u>Loss of habitat: farmland</u>, open fields, forests & wetlands Increased use of gasoline Increased GHG emissions Worsening air and water pollution Change in land use leads to changed hydrology (increased flooding)



Google maps

SOCIAL COSTS OF AUTOS

[I'm] afraid Americans misunderstand the crises of the suburbs...Suburban moms and dads wonder why their fifteen-yearold children seem so alienated. These kids are physically disconnected from the civic life of their towns. They have no access to the civic equipment. They have to be chauffeured absolutely everywhere - to football practice, to piano lessons, to their friends house, to the library, and of course, to the mall. All they live for is the day that they can obtain a driver's license and use their environment. Except then, of course, another slight problem arises: they need several thousand dollars to buy a used car and pay for insurance.

Kunstler, James Howard. 1998. Home from Nowhere: Remaking Our Everyday World for the Twenty-First Century; Kunstler, James Howard. 1993. **Geography of Nowhere**: The Rise and Decline of America's Man-Made Landscape

Geographies of nowhere

RICA'S MAN-MADE LANDS

James Howard

Kuntsler

1994 📈



San Pedro Crossing

BEG

It's not just about the means of transportation:

...the problem with the electric car, is that it does absolutely nothing to address the disastrous social problems caused by urban sprawl.

There is every reason to believe it will only make things worse by perpetuating the delusion that we can continue to live vast distances from the places where we sleep, work, shop, and play – or that we should *want* to continue.



If We Don't Like Sprawl, Why Do We Go On Sprawling?

Certain sectors benefit greatly from the current situation:

Auto industry, Oil companies, suppliers (tires, etc.) Road construction Housing construction, real estate, financing

Reinforced as Freedom of Choice and "American Dream"

Creating places is almost wholly a product of public, political, and taxpayer-financed decisions. Not individual choice.

For the current American way of life is founded not just on motor transportation but on the religion of the motorcar, and the sacrifices people are prepared to make for this religion.

Perhaps the only thing that could bring Americans to their senses would be a clear demonstration of the fact that their highway program will, eventually, wipe out the very freedom that the private motorcar promises to retain for them...

In using the car to flee from the metropolis the motorist finds that he has merely transferred congestion to the highway... When he reaches his destination, in a distant suburb, he finds that the countryside he sought has disappeared; beyond him, thanks to the motorway, lies only another suburb, just as dull as his own Mumsford pp. 106-107

Response to Sprawl

Planning options Urban growth boundaries Smart Growth Baltimore County: Urban Rural Demarcation Line (URDL)

Design options Neo-traditional planning Traditional neighborhood development (TND) Transit Oriented Development (TOD) New Urbanism

"New" Urbanism Principles

Take advantage of compact building design Create housing opportunities and choices Create <u>walkable communities</u> <u>Foster distinctive, attractive communities with strong sense</u>

of place

Preserve open space, farmland, natural beauty, and critical environmental areas

Strengthen and direct development toward existing communities

Provide a variety of transportation choices

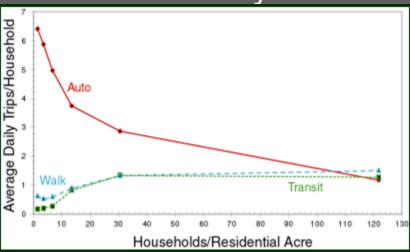
Make development decisions predictable, fair, and costeffective

Encourage community and stakeholder collaboration in development decisions.

PlaceWaking

"Livable communities"

- Mixed uses, higher density, friendly to pedestrians and cyclists
- Civic places, green spaces
- Proximity to mass transit



Uses of sidewalks: contact

The sum of casual public contact at a local level – most of it fortuitous, most of it associated with errands, all of it metered by the person concerned and not thrust upon him by anyone – is a feeling for the public identity of people, a web of public respect and trust, and a resource in time of personal and neighborhood need. p. 73





GENERAL ELECTRIC COMPANY

This Equation Can Help You Solve Your Parking Problem


There's Plenty of Street Space for All the People --But Not for All the Vehicles "To walk or take transit is a public act which makes the street a safer. To drive is a private act which turns the street into a utility."

The process is cyclical.









Scale of human versus the auto

to serve automotive scale, commercial buildings that are designed to be legible from roadways assume a radically different shape. The human eye can distinguish about 3 features per second. A pedestrian steadily walking along a 100-foot (30-meter) length of department store can perceive about 68 features; a driver passing the same frontage at 30 mph (13 m/s) can perceive about 6-7 features. Auto-scale buildings tend to be smooth, shallow, simplified, with bigger letters and fewer words. <u>Narrow streets</u>

HOW TO REVITALIZE URBANISM

Urbanism is a result of pressure. It is produced by confining people, places, and economic activity within a limited area.

purchased. For crowds to walk sidewalks from store to store in the traditional way, a downtown must draw people to it from multiple sources, not just from a few singlenote city projects or even a football stadium. And this can only happen if downtown is an actual center of something, particularly retail. Via the Portland model, a center city can be repressurized, the energy of a region turned inward until the downtown streets begin to fill up again.



Community Transformation Examples

All images and text courtesy Steve Price, Urban Advantage













































A good transportation system minimizes unnecessary transportation; and it offers change of speed and mode to fit a diversity of human purposes. p. 57. Marshall 2000 The City Solution Why cities are the best cure for our planet's growing pains

> Cities themselves are dependent on the countryside for inputs and outputs but have a lower per capita impact than rural areas.

> > We are now in a renaissance for urbanity, so expect good things with continued effort

Still time to exchange this ...



For this.



New Urbanism

www.cnu.org

Smart Growth

http://www.op.state.md.us/smartgrowth/

http://www.smartgrowth.org/

Sprawl

http://www.sierraclub.org/sprawl/

www.carfree.com

www.kunstler.com