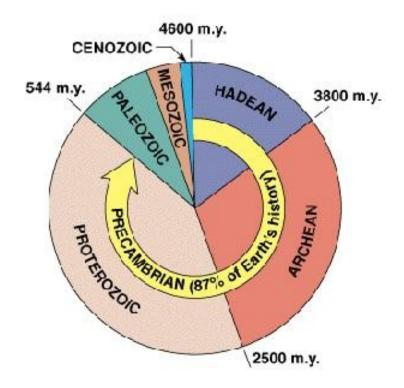
TABLE 6–2 Time Divisions for the Precambrian

Precambrian								
Time in Billions of Years	Time Divisions Followed in This Book*	Events						
0.54								
	Late Proterozoic 1.0 Middle Proterozoic	Glaciation Grenville orogeny						
	1.6 Early	Red beds						
	Proterozoic	Glaciation						
- 2.5 	2.5 Late Archean	Kenoran orogeny						
- 3.0 - -	3.0 — Middle Archean — 3.4	Earliest BIF						
_ 3.5 _ _	Early Archean 3.8	Orinin of life						
_	3.0	Origin of life						
- 4.0 4.5	Hadean	Oldest sediments Major outgassing Development of internal structure Origin of Earth						
	4.6							

^{*}As recommended by the International Union of Geological Sciences.

AGE (Ma)	EON	ERA	PERIOD	BDY. AGES (Ma)
-		EDIACARAN	- 542 630	
750		NEOPRO- TEROZOIC	CRYOGENIAN	
			TONIAN	850
1000-	ROZOIC		STENIAN	1000
1250		MESOPRO- TEROZOIC		1200
			ECTASIAN	1400
1500			CALYMMIAN	
1750	PROTE		STATHERIAN	1E00
2000-			OROSIRIAN	1800
		PALEOPRO- TEROZOIC	even out	2050
2250	3	RHYACIAN	2500	
		SIDERIAN		
2500 -				2500



The beginning of the Proterozoic Eon was marked by the appearance of the first continent-sized cratons and the beginning of a long-term rise in atmospheric oxygen. It ends with the widespread appearance of metazoan fossils. Currently, our coverage consists of an essay on the Cryogenian ice ages of the Middle Neoproterozoic, and a variety of materials on the Ediacaran Period, emphasizing the odd soft-bodied metazoan fauna of that time

The Proterozoic Eon (2.5-0.543 Ga)

Proterozoic rocks are easier to study than Archean rocks because they are less altered. But they are more difficult to study than Phanerozoic rocks because they lack the abundant fossils. Designation of the beginning of the Proterozoic at 2.5 by is somewhat arbitrary, but it marks:

- 1. Beginning of **modern style of plate tectonics**. Lateral plate motion, subduction, rifting, and sea floor spreading.
- Beginning of more modern style of sedimentation.
 Continents had developed with wide continental shelves. Deposition of clastics and carbonates in shallow water.
 Tranistion from banded iron formations to red beds.
- **Glaciations** in both Early and Late Proterozoic (about 2.1 to 2.6 by, and later at 1.0 by to 0.54 by = 544 my).
- **4. Buildup of oxygen in the atmosphere** Consequences of oxygen buildup:
- a. Development of **ozone layer** which absorbs harmful UV radiation
- b. Widespread occurrence and end of banded iron formations
- **c. Beginning of red beds** red beds are clastic sedimentary rocks such as sandstones and siltstones with red iron oxide cement. The presence of iron oxide indicates that there was a relatively abundant, constant level of oxygen in the atmosphere at the time the rocks were deposited.

 Life may have developed from nonliving materials as early as 3.9 billion years ago

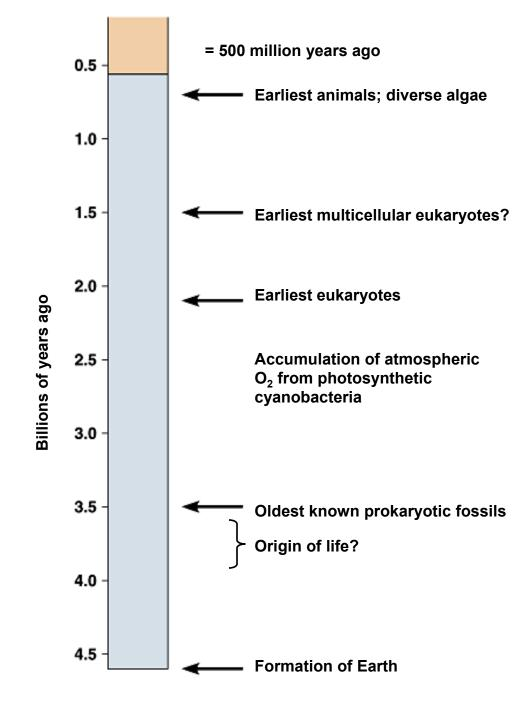


Figure 16.1C

2500-2100 million years ago

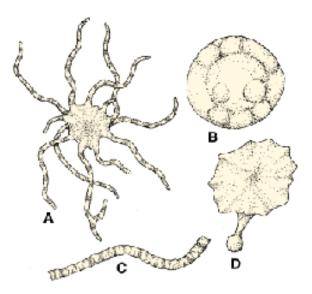
(2.5 billion years ago)

Siromato ites

Photosynthesis Produces Oxygen!



Banded iron formation



The **Gunflint Chert**, within the BIF sequence, contains **fossil remains of prokaryotic organisms**, including cyanobacteria. Age = 1.9 by.

Diagrams of organisms in the Gunflint Chert.

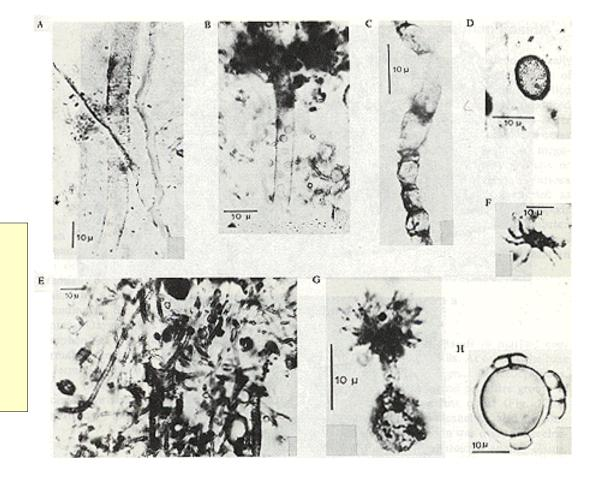
A = Eoastrion (= dawn star), probably iron- or magnesium-reducing bacteria

B = Eosphaera, an organism or uncertain affinity, about 30 micrometers in diameter

C = Animikiea (probably algae)

D = Kakabekia, an organism or uncertain affinity

Gunflint Chert Fossils. A-C. bluegreen algae; Animikia, Entosphaeroides, and Gunflintia; D. Huroniospora, an algal spore; E. Gunflintia and Hurionospora; F. Euastrion, a bacterium, and enigmatic forms, G. Kakabekia; H. Eosphaera





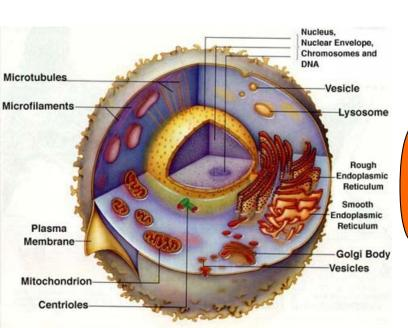
Precambrian filamentous cyanobacteria. Cyanobacteria (Nostocales) from the Bitter Springs Chert of Central Australia, 850 million years old. Optical photomicrographs showing eceptionally well preserved Oscillatoriacean, Nostocacean and, possibly, Rivulariacean trichomes in petrographic thin sections of Black chert



2100 million years ago

(1.7 billion years ago)

Single-celled Eukarvotes Appear



cells get a nucleus!

Still Present:



EUKARYOTIC CELLS.

SYMBIOSIS = The mutually beneficial relationship between two individuals or two species. Both individuals, or the members of both species benefit more or less equally from their association.

May have been unable to diversity until oxygen levels reached a critical threshold

First fossil eukaryotic cells appeared by at least 2,1 Ga.

Eukaryotes are cells which have a nucleus and organelles. They are larger than prokaryotes.

Procaryotic cells then could have become the **organelles** and **mitochondria** of eucaryotic cells.

Eucaryotic cells then reproduce **sexually** by mitosis and meiosis, sexual reproduction leads to **genetic variation**, genetic variation leads to **increased evolutionary rates** and diversity.

PRE-CAMBRIAN EUKARYOTES

They are now thought to have originated much earlier than paleontologists have previously thought.

FIRST EUKARYOTES

The first widely accepted date is at about **2.1 BILLION** years ago.

These first fossils that are certainly eukaryotic are those of an algal form called *Grypania spiralis*. They are found in filaments.

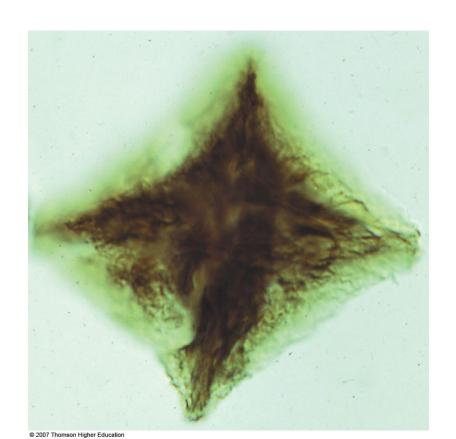
Grypania spiralis

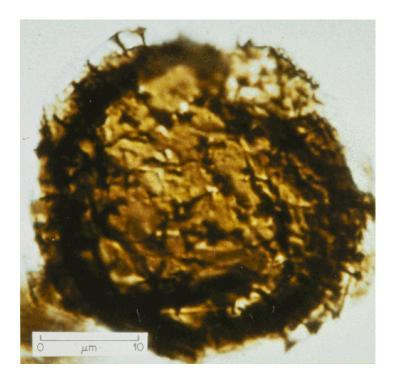


Acritarchs

- These common Proterozoic microfossils
 - are probably from eukaryotic organisms
- Acritarchs are very likely the cysts of algae







Acritarch: *Vandalosphaeridium walcottii*, a spiny acritarch from a palynological preparation of carbonaceous mudstone of the Awatubi Member, Kwagunt Formation, Chuar Group of the Grand Canyon. Late Precambrian, 850 million years old.

Acritarchs first appear in the rock record about **1.6 billion** years ago. They probably represent a group of planktic algae, and they are considered the first eucaryotic cells because of their larger size and more complex, ornamented outer wall.

2000 million years ago

(2.0 billion years ago)

Beginning of Oxygenated Atmosphere


Recloses First Pollution Crisis!

Fire oxygen

Continental Red Beds

- Obviously continental red beds refers
 - to red rocks on the continents,
 - but more specifically it means red sandstone or shale
 - colored by iron oxides,
 - especially hematite(Fe₂O₃)

Red mudrock in Glacier National Park, Montana

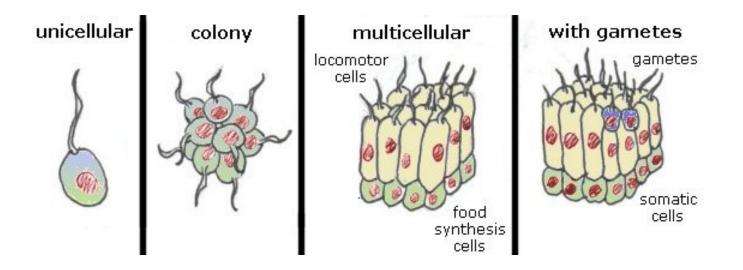


The first "pollution crisis" hit the Earth about 2.2 billion years ago. Several pieces of evidence -- the presence of iron oxides in paleosols (fossil soils), the appearance of "red beds" containing metal oxides, and others -- point to a fairly rapid increase in levels of oxygen in the atmosphere at about this time. Oxygen levels in the Archaean had been less that 1% of present levels in the atmosphere, but by about 1.8 billion years ago, oxygen levels were greater than 15% of present levels and rising. (Holland, 1994) It may seem strange to call this a "pollution crisis," since most of the organisms that we are familiar with not only tolerate but require oxygen to live. However, oxygen is a powerful degrader of organic compounds. Even today, many bacteria and protists are killed by oxygen. Organisms had to evolve biochemical methods for rendering oxygen harmless; one of these methods, oxidative respiration, had the advantage of producing large amounts of energy for the cell, and is now found in most eukaryotes.

Where was this oxygen coming from? <u>Cyanobacteria</u>, photosynthetic organisms that produce oxygen as a byproduct, had first appeared 3.5 billion years ago, but became common and widespread in the Proterozoic. Their photosynthetic activity was primarily responsible for the rise in atmospheric oxygen.

1500 million years ago First multicellular algae

Multicellular organisms



Multicellularism probably arose as unicellular ancestors (unicellular green algae like the biflagellated *Chlamydomonas*) joined into **loose colonies**, probably taking a form similar to *Volvox*-a hollow, fluid-filled ball similar to the blastocyst stage in animal development. The cells in this colony may then have become more **specialized** for singular functions, and thus **dependent on each other**. For instance, cells that kept a flagellum could have assumed responsibility for the locomotion of the colony, while other cells could have assumed digestive or metabolic tasks, and others could have been specialized for gamete production. The evolution of multicellularism is diagrammed to the left.

The first fossilized evidence of multi-cellular cells goes back to about 1.5 billion years ago.

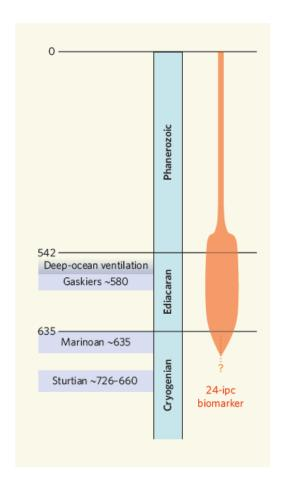


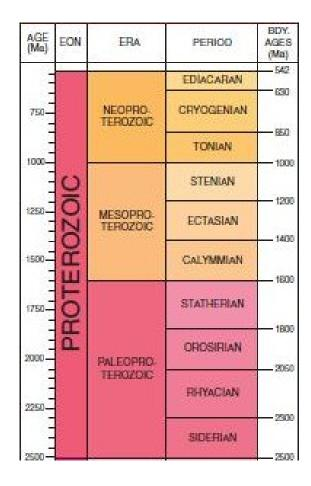
(1.0 billion years ago) Willie Organisms Appear William Years ago)

Marine Invertebrates Soft Bodies

The earliest metazoans

Chemical fossils discovered in sedimentary rocks in Oman provide the earliest evidence for animal life so far discovered. The fossil steroids — 24-isopropylcholestanes characteristic of sponges of the Demospongiae class — date back 635 million years or more to around the time of the Marinoan glaciation, the last of the immense ice ages at the end of the Neoproterozoic. This suggests that the shallow waters in some late Cryogenian ocean basins contained dissolved oxygen in concentrations sufficient to support simple multicellular organisms at least 100 million years before the rapid diversification of bilaterians during the Cambrian explosion.







EDIACARA BIOTA

Oldest occurrence of multicellular animals

- 700 545 m.y.
- best known from Pound Fm., at Ediacara, South Australia

Ediacara biota known from occurrences on most continents

Biota consists of soft-bodied metazoans, preserved as impressions in sandstone and shales

Includes:


- •jellyfish-like forms (common) sponges
- •worm-like forms
- possible molluscs
- possible arthropods
- possible echinoderms
- •large, flat forms of unknown affinities

VENDOBIONTA

There are hints from trace fossils and molecular biology that animals may have appeared as much as **1 billion years** ago. However, the oldest relatively non-controversial, well-studied animal fossils appear in the last hundred millions of years of the Proterozoic, just before the Cambrian radiation of taxa.

For some years a number of authors (*e.g.* Seilacher 1984, McMenamin 1986) have argued that the Ediacarans were **unrelated to any living group of organisms**; that they represented a new kingdom (**Vendobionta** Seilacher 1992) which disappeared around the Vendian-Cambrian boundary, perhaps wiped out by a mass extinction event. However, this view has always encountered opposition and now appears to have lost much of its support.

























The nature of the terminal Proterozoic fossil record. (**A**) *Ediacaria*, a radially symmetrical cast preserved on the underside of a sandstone bed, Rawnsley Quartzite, South Australia. (**B**) Macroscopic alga preserved as a carbonaceous compression in shales of Doushantuo Formation, China. (**C**) Calcified fossils in limestones of the Nama Group, Namibia. (**D**) *Pteridinium*, a frondose Ediacaran fossil consisting of three vanes built of repeating units (two visible in specimen) that are joined along a central axis. (**E**) Phospatized animal egg and early cleavage-stage embryo, Doushantuo Formation. (**F**) Simple trace fossils of bilaterian animals, Rawnsley Quartzite. Bar = 2.5 cm for (A), 3 mm for (B), 1.5 cm for (C) and (D), 250 µm for (E), and 2 cm for (F).

- 1. Oldest Metazoan Body Fossils = EDIACARA FAUNA
- 2. Originally discovered in Pound Qtzt, Ediacara Hills, S. Australia; later found worldwide (including Piedmont area of NC) at low paleolatitudes.


 0.59 0.7 by (590 700 my)

impressions and molds of animals (associated with trace fossils)



1. Tribrachidium heraldicum, Echinoderm?, from Australia





Examples Of The Ediacaran Fauna

A. Genus <u>Spriggina</u>. B. Genus <u>Dickinsonia</u>.

These bodies of these specimens are preserved as *impressions* in fine grained sandstone of the Pound Quartzite (Ediacaran age, Australia). Similar appearing, soft-bodied fossils are known from over two dozen localities worldwide. These organisms were all small, had thin bodies with a quilted outer surface, and lacked any internal or external hard parts. Specimens about 4 to 5 cm in length.



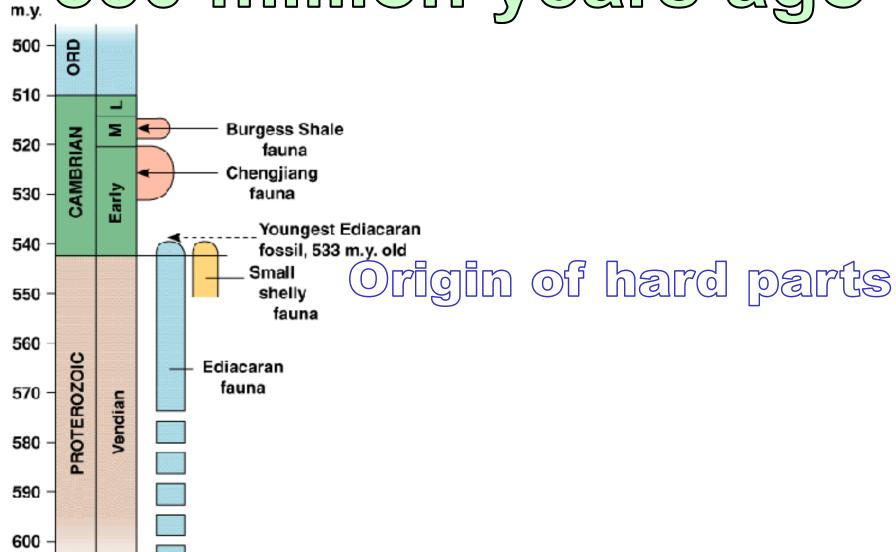


Tribrachidium heraldicum,
 Echinoderm?,
 from Australia



1. Unnamed "spindle-shaped organism" from Newfoundland

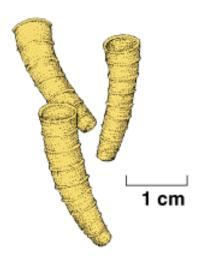
550 million years ago



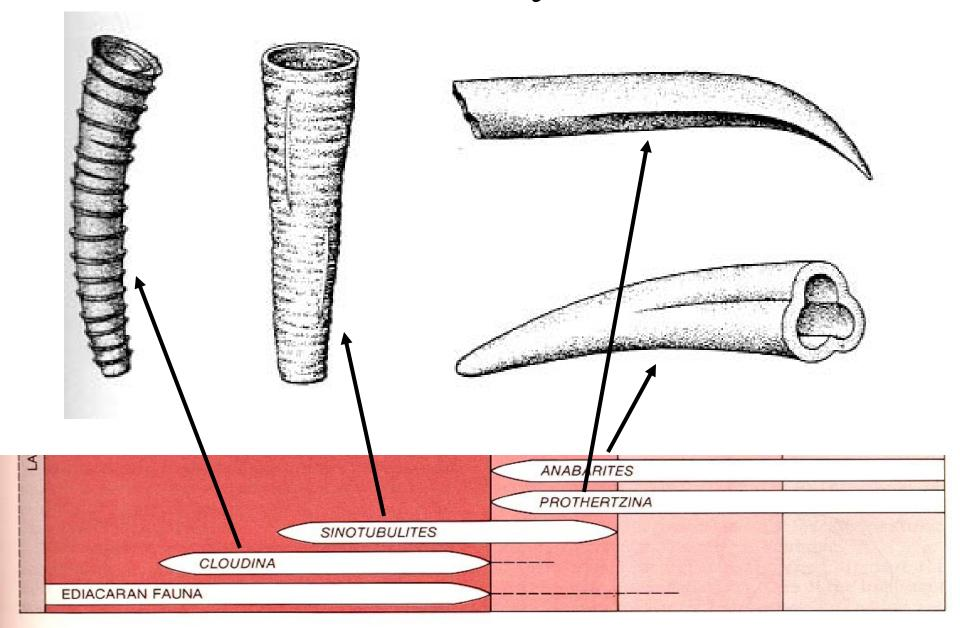
Small Shelly Fauna: The Origin of Hard Parts

Small fossils with hard parts or shells (mostly a few mm long) appeared in the Vendian (see yellow bar on time scale above).

Cloudina, an organism with a small (few cm long), tubular shell of calcium carbonate is interpreted as a tube-dwelling worm. It is the earliest known organism with a CaCO₃ shell. Found in Namibia, Afric



Small Shelly Fauna



1. Proterozoic life

Extensive **stromatolites**.

May have been more resistant to UV radiation because of sediment covering. Presence of stromatolites and blue-green algae (photosynthetic) led to buildup of oxygen in atmosphere.

Gunflint chert (Ontario, Canada, 1.9 by) contains extensive remains of **prokaryotic organisms** including bacteria and algal filaments

First fossil eukaryotic cells appeared by at least 2,1 Ga.

Eukaryotes are cells which have a nucleus and organelles. They are larger than prokaryotes. Reproduce through mitosis and meiosis

- i. First fossil cells with what appear to be organelles1.8 1.2 by
- ii. Bitter Springs Fm, chert, Australia 0.8 0.9 by impressive eukaryote fossils

First multicellular algae 1,5 Ga

First multicellular animals = Ediacaran Fauna Metazoans appeared in the Late Proterozoic. Metazoans are multicellular animals with various types of cells organized into tissues and organs. Metazoans lived during the Vendian (the end of the Late Proterozoic), and first appeared about 630 my ago (0.63 by). What stimulated the appearance of metazoans? May be related to the accumulation of oxygen in the atmosphere.

Small organisms with hard parts (few mm long) appeared in the Late Proterozoic Late Proterozoic small fossils with shells include possible primitive molluscs, sponge spicules, tubular or cap-shaped shells, and tiny tusk-shaped fossils called hyoliths. Early shelly material is made of calcium carbonate and calcium phosphate.

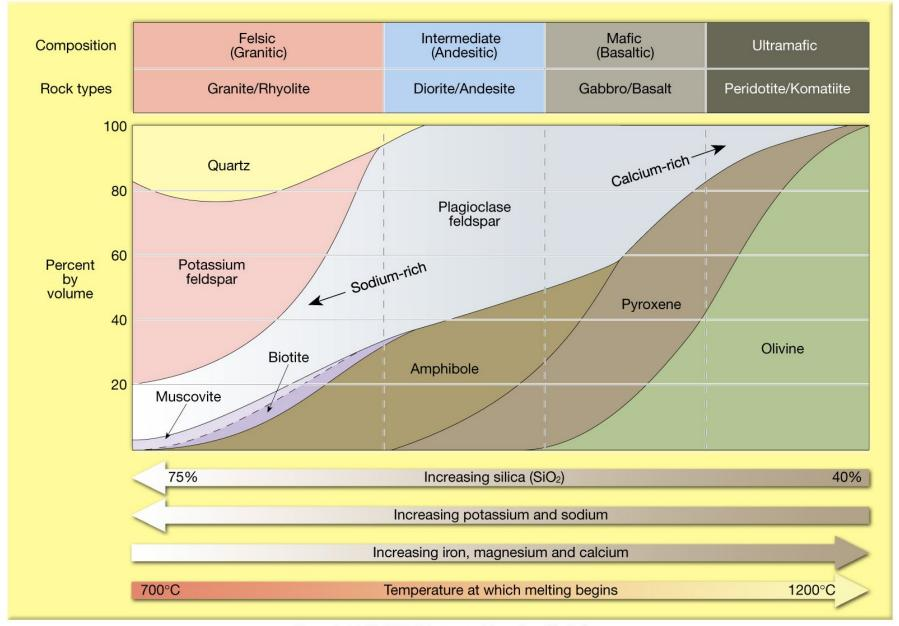
Proterozoic rocks

Granitoids and gneisses are present but less common in the Proterozoic than the Archean. An unusual type of plutonic rock called **anorthosite is very common** in the Proterozoic (in particular during the Grenville orogeny) but uncommon in earlier or later rocks. Anorthosite is composed of greater than 90 percent **plagioclase**, and represents a puzzle for geologists who study the origin of igneous rocks (igneous petrologists) because it requires very unusual conditions for its production in the mantle and emplacement in the crust.

Proterozoic greenstone belts do occur, but without ultramafic volcanics

Both **komatiite** lavas which represent large percents of partial melt, and alkaline lavas which represent small percents of partial melt are **rare** in the Proterozoic.

Figure 4.7



Copyright © 2005 Pearson Prentice Hall, Inc.

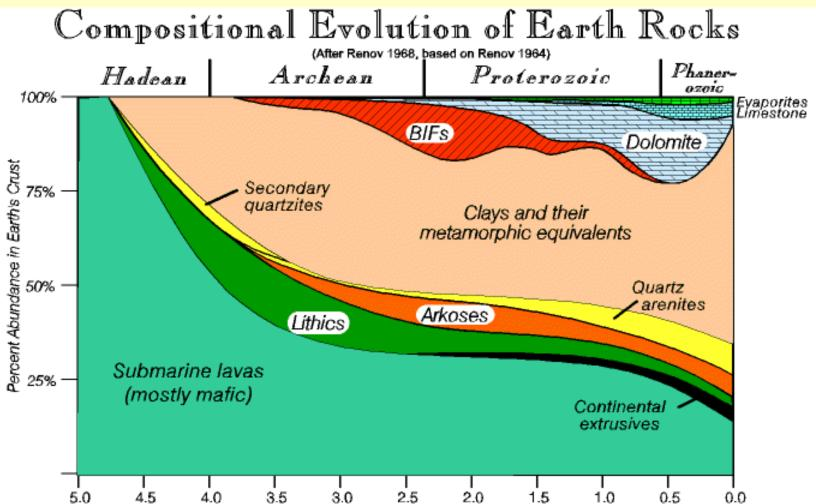
Figure 4.8

Chemical Composition		Granitic (Felsic)	Andesitic (Intermediate)	Basaltic (Mafic)	Ultramafic
Dominant Minerals		Quartz Potassium feldspar Sodium-rich plagioclase feldspar	Amphibole Sodium- and calcium-rich plagioclase feldspar	Pyroxene Calcium-rich plagioclase feldspar	Olivine Pyroxene
Accessory Minerals		Amphibole Muscovite Biotite	Pyroxene Biotite	Amphibole Olivine	Calcium-rich plagioclase feldspar
T E X T U R E	Phaneritic (coarse-grained)	Granite	Diorite	Gabbro	Peridotite
	Aphanitic (fine-grained)	Rhyolite	Andesite	Basalt	Komatiite (rare)
	Porphyritic	"Porphyritic" precede	Uncommon		
	Glassy	0			
	Pyroclastic (fragmental)	Tuff Volcanic Bre			
Rock Color (based on % of dark minerals)		0% to 25%	25% to 45%	45% to 85%	85% to 100%

Copyright © 2005 Pearson Prentice Hall, Inc.

Sediments

Shelf sediments including clean quartz sandstone, **limestones**, arkoses, and shales are common in the Proterozoic as are deeper-water, poorly-sorted sandstones (graywackies). Most of the modern sediment types were common except **gypsum** (CaSO4.H2O) and **anhydrite** (CaSO4) which require higher amounts of dissolved oxygen than was present in the Proterozoic ocean.




Time in Billions of Years

THREE MAJOR TYPES OF SEDIMENTS

- •1. Widespread Shallow-marine **Quartzite-Carbonate-Shale Assemblages**
- •REPRESENT <u>DEPOSITION ON & AT PASSIVE CONTINENTAL MARGINS</u> OF WIDESPREAD STABLE CRATONS
- •Most of the modern sediment types were common except **gypsum** (CaSO4.H2O) and **anhydrite** (CaSO4) which require higher amounts of dissolved oxygen than was present in the Proterozoic ocean.
- 2. <u>Tillites/Diamictites</u> (pebbly mudstones)
- •REPRESENT TWO (2) EPISODES OF CONTINENTAL GLACIATION
- •<u>Late Archean/Early Proterozoic</u> (2700-2300 my ago) Bruce & Gowganda sequences in North America; numerous localities elsewhere
- •Late Proterozoic (900-600 my ago) globally, even on continents along the equator!
- •Continental glaciation also in the Ordovician-Silurian, Pennsylvanian-Permian, & Cenozoic
- •3. Iron Ores
- •RECORD CHANGING OXYGEN CONTENT OF ATMOSPHERE
- •Atmospheric oxygen content is a balance between sources & sinks
- •<u>main source</u> of oxygen is <u>photosynthetic organisms</u>, which developed in the Archean [~3.5 by ago]
- •<u>main sink for oxygen during the Archean & Earliest Proterozoic</u> was <u>previously dissolved iron</u> (Fe+2)
- •<u>main sink for oxygen after the Latest Early Proterozoic</u> (from \sim 2000 my ago to the present) has been <u>weathering of iron-rich rocks</u>
- •<u>Latest Archean/Earliest Proterozoic</u> <u>Banded Iron Formations</u> (BIFs) [iron oxide & chert] {mostly (92%) Earliest Proterozoic}
- •Archean & Earliest Proterozoic <u>oxygen combined with previously dissolved iron</u> (Fe+2) to <u>form BIFs</u> & <u>did NOT accumulate in the atmosphere</u>
- •By the <u>end of Early Proterozoic</u> time, the <u>iron sink</u> was <u>used up</u> & <u>free oxygen</u> began to accumulate <u>in the atmosphere</u>
- •Latest Early Proterozoic to the present (after 1800 my) Redbeds
- •Redbeds result from hematite produced during weathering of iron-rich rocks in an oxidizing atmosphere

Banded iron formations in the Proterozoic provide the majority of the worlds iron ore deposits. These rocks are composed of alternating layers of magnetite, **hematite** (Fe2O3) and **quartz** (SiO2) precipitated in the marine environment. One suggestion is that they represent a mechanism by which primitive life, for which oxygen was a poison, was able to remove oxygen from the environment. the hematite layers are **sinks for excess oxygen** while the quartz layers represent a silica gel in which these organisms lived.

 92% of BIF are Proterozoic (2.5-2.0 Ga)





THE LESS-PRIMORDIAL EARTH

The Paleoproterozoic Era

Banded Iron Formation Animikie Group western margin of Lake Superior



Indicates that photosynthesis was occurring and O₂


Glaciations

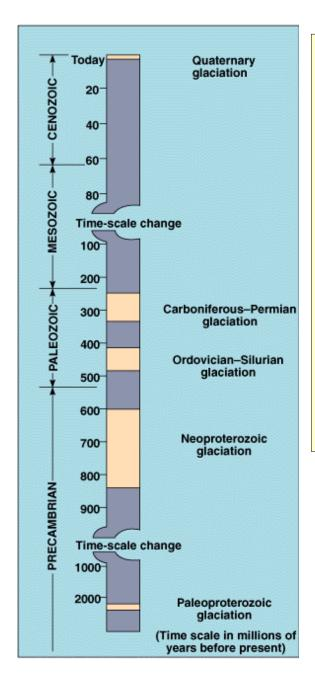
in both Early and Late Proterozoic (about 2.1 to 2.6 by, and later at 1.0 by to 0.54 by = 544 my).

Laminated mudstone with scattered pebbles and sand grains dropped from above. Gowganda Formation, Blind River Ontario. This textures suggests the stones dropped from a drifting iceberg.

Copyright © The McGraw-Hill Companies, Inc. Permission required for reproduction or display.

Copyright @ The McGraw-Hill Companies, Inc. Permission required for reproduction or display.





2.0 GA Glaciation

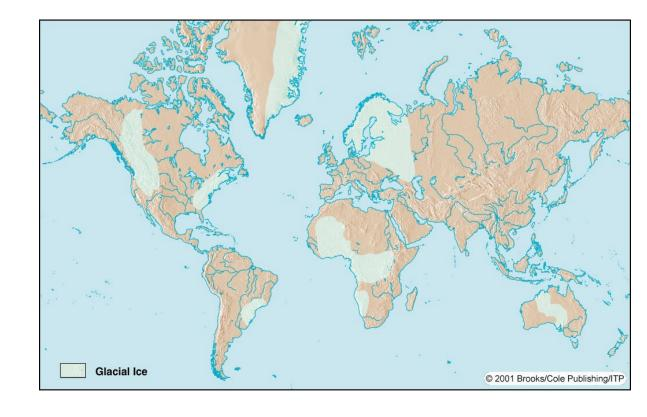
Evidence for global cooling comes from the first glacial deposits found in the rock record at about **2.0 Ga** (Gowgonda Tillite, Huronian Supergroup, Canada).

Global cooling and the formation of high latitude ice sheets caused cold polar water to begin to flow through the deep ocean, mixing the formerly stratified water column. This mixing and oxygenation of the deep ocean prevented the buildup of large amounts of iron (iron released into the water was oxidized immediately and locally) and shut down the production of BIFs.

second, apparently more extensive series of glaciations occurred in the Late Proterozoic between about 850 and 600 Ma. Glacial deposits from this age are found as a series of formations on all continents but Antarctica, suggesting a widespread and prolonged episode of cooling of the Earthâs climate.

Tillites and glacial features on all continents except Antarctica 900 to 600 m.y. ago, not continuous, but 4 episodes.

Greatest extent in Earth history, with some in apparent near- equitorial areas.



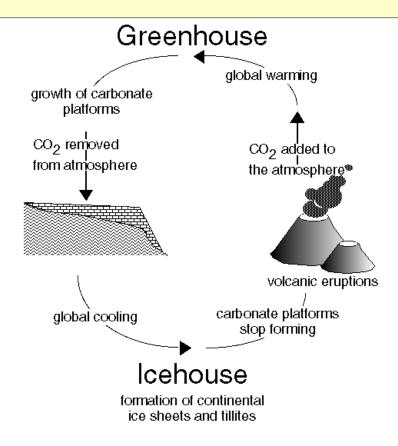
Ice sheets shown above may not have been present at the same times.

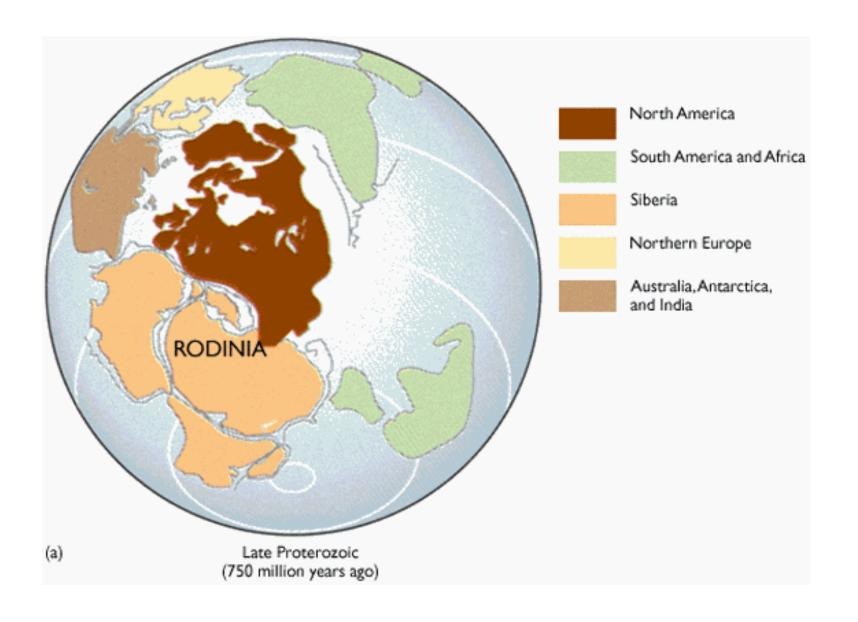
Carbon Dioxide

By the early Proterozoic, large regions of continental shelf existed. These new expanses of shallow water covered with algal mats led to the production of extensive **carbonate platforms** (such as exist today in tropical regions - e.g. the Bahamas).

Carbonate formation, like photosynthesis, uses atmospheric $\mathbf{CO_2}$ as the raw material. However, unlike the organic matter produced by photosythesis which is rapidly reoxidized, releasing $\mathbf{CO_2}$ back into the atmosphere, carbonate is deposited as sedimentary rock, removing the $\mathbf{CO_2}$ for geological spans of time. Thus the **growth of carbonate platforms led to a decline in atmospheric \mathbf{CO_2}** and a decrease in the global greenhouse.

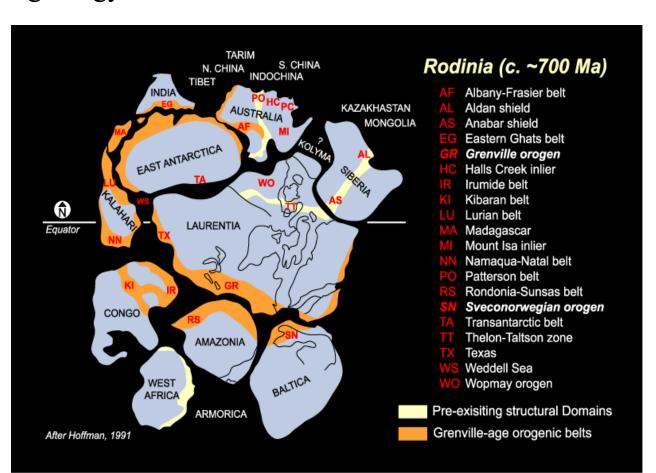
Even more remarkable is the fact that paleogeographic reconstructions for this time suggest that most continents were in **low latitude**, equatorial positions. Glaciers do not usually form in equatorial regions except at high altitudes. The presence of thick deposits of **carbonates** (developed in equatorial to subtropical oceans) interlayered with glacial **tillites** (found in the Rapitan Group of the Canadian Cordillera and in Namibia) argues strongly for a rapidly shifting climate that brought glacial conditions almost to the equator. Such an extreme icehouse climate may have been triggered by the presence of so much highly reflective **landmass distributed across the equator** (equatorial oceans are much better collectors of solar heat) combined with extensive carbonate shelves drawing CO2 out of the atmosphere.

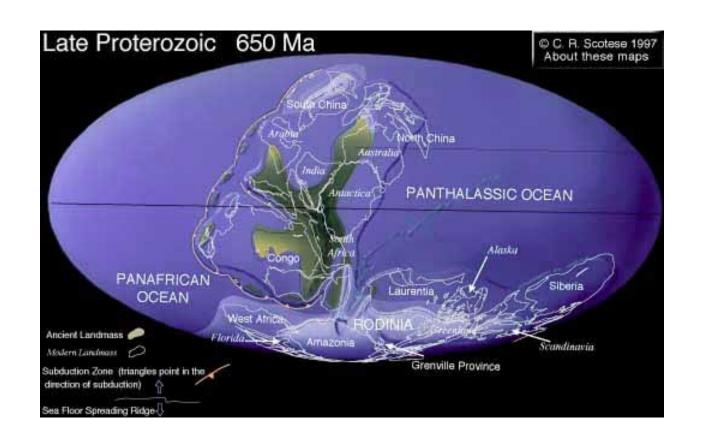


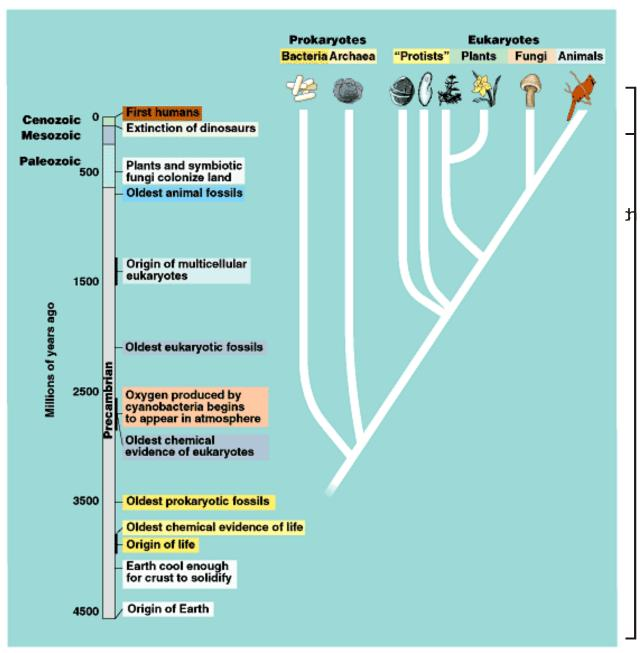


More plate tectonics....

3. Assembly of the supercontinent of Rodinia ~ .600- .550 bybp. The breakup of this supercontinent ~ 550 mybp left a thick sequence of sediments recording this rifting, exposed in the geology of western Vermont







Copyright @ Pearson Education, Inc., publishing as Benjamin Cummings.

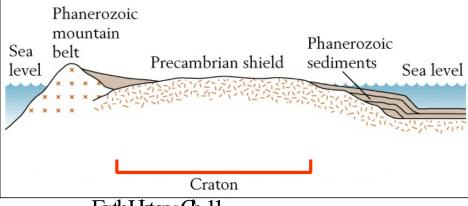
Regional occurrences

Prearbiantels

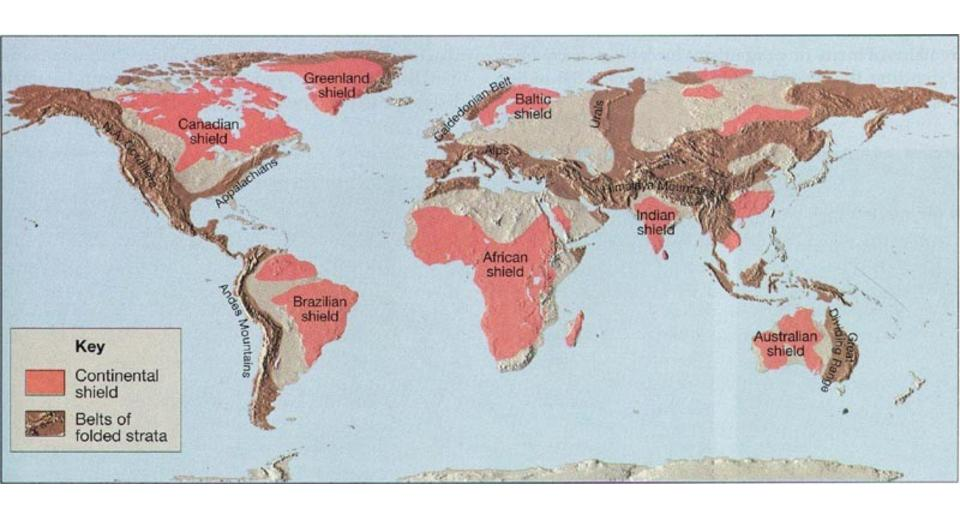
• Gators are the large, stable, interior regions of continents that have not undergone major afformation since Precontain are any Property in the Property in

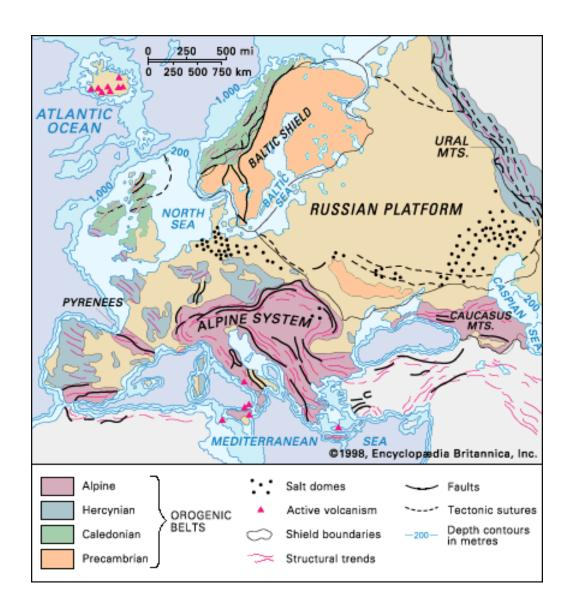
• Most Precarbian rocks are confined to craters, where they may be exposed in a 'Precarbrian'

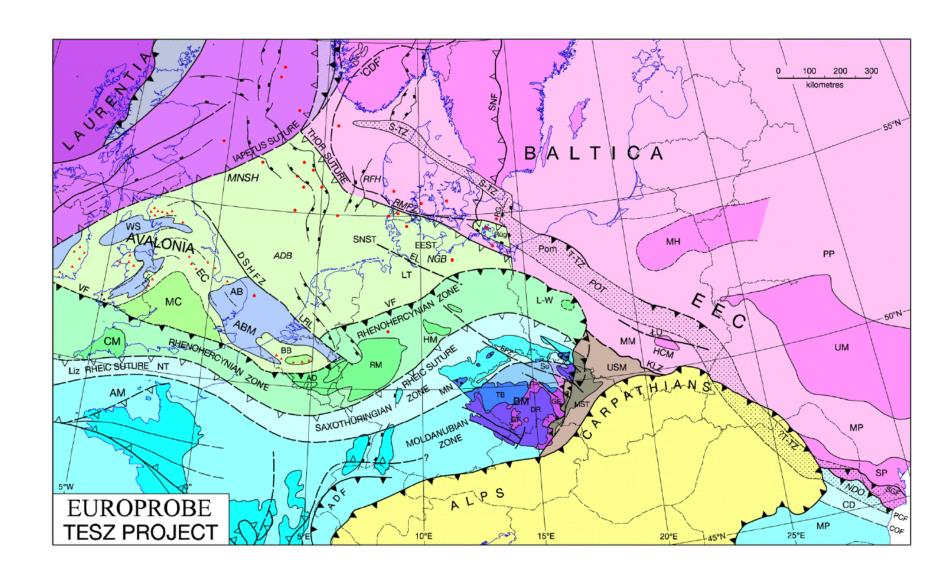
Phanerozoic mountain Sea belt



Earth Hstory, Ch 11







Východoevropský kraton se člení na

Fennoscandii – tvořena baltickým štítem a přilehlou platformou

Sarmatii

Volžsko.-uralskou oblast

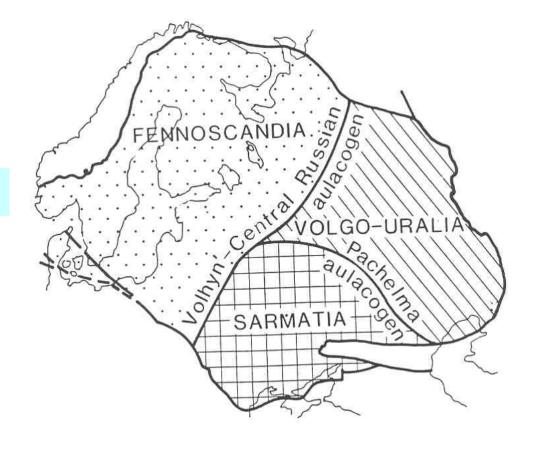


Fig. 2 Crustal segments of the East European Craton seperated by Paleozoic rifts. Here, Fennoscandia applies to the Baltic Shield and its buried equivalent [Gorbatsheev, 1993 #6].

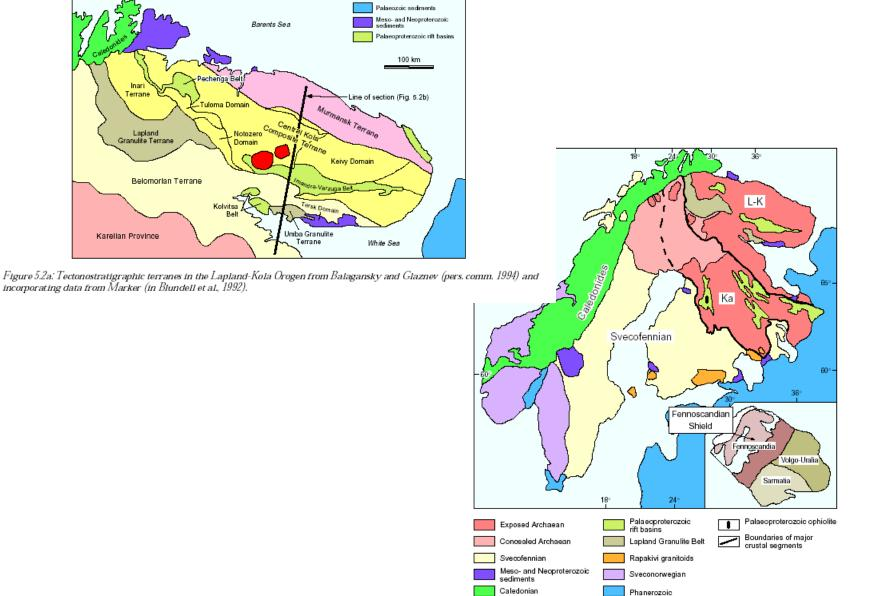


Figure 5.1: Simplified geological map of the Baltic Shield and surroundings (modified from Boyd et al., 1985 and Öhlander et al., in Gorbatschev, 1993; inset showing the subdivision of the East-European Craton from Gorbatschev and Bogdanova, in Gorbatschev, 1993). Generalized tectonic boundaries between the Lapland-Kola Orogen (L-K) and the Karelian Province (Ka) and between the latter and the Svecofennian Orogen are shown as heavy lines, dashed to indicate greater uncertainty. Proterozoic rift basins are omitted in the region labelled 'concealed Archaean'.

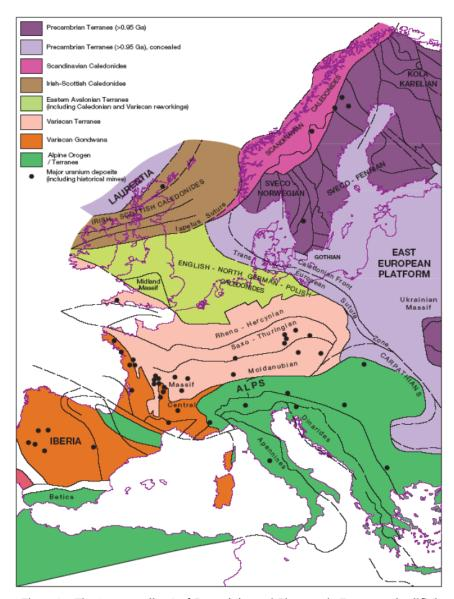


Figure 1. The 'terrane collage' of Precambrian and Phanerozoic Europe, a simplified sketch. Sutures and orogenic fronts are shown as bold lines, internal borders as thin or thin broken lines. Note that the size and shape of the terranes do not change significantly with time (approximate direction of younging is from north to south) (Reproduced with permission from Blundell *et al.* 1992, and Plant *et al.* 2003, Fig. 1, p. B229).

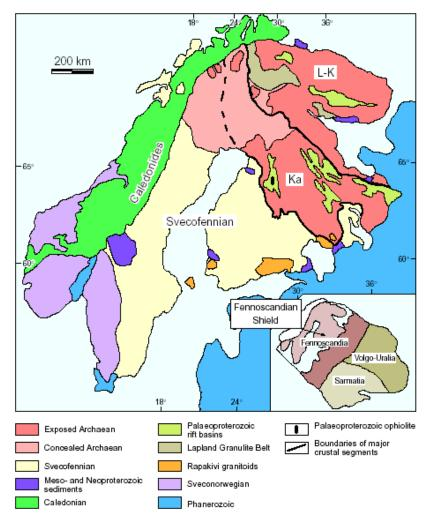


Figure 5.1: Simplified geological map of the Baltic Shield and surroundings (modified from Boyd et al., 1985 and Öhlander et al., in Gorbatschev, 1993; inset showing the subdivision of the East-European Craton from Gorbatschev and Bogdanova, in Gorbatschev, 1993). Generalized tectonic boundaries between the Lapland-Kola Orogen (L-K) and the Karelian Province (Ka) and between the latter and the Svecofennian Orogen are shown as heavy lines, dashed to indicate greater uncertainty. Proterozoic rift basins are omitted in the region labelled 'concealed Archaean'.

Saamská orogeneze	cca 3 Ga	kolize svekobaltského(SVK) a karelského kontinentu(KK)
Kuhmo-belomorská orogen	neze 2,8 Ga	Wilsonův cyklus mezi SVK a KK
Sfekobaltská orogeneze	2,2 Ga	další Wilsonův cyklus mezi SVK a KK
Sfekofenská orogeneze	2,0 Ga	další Wilsonův cyklus mezi SVK a KK
Gotská orogeneze	1,7-1,5	?? Akrece oblouků, mikrokontinentu, Amazonie
Sfekonorvegská orogeneze	2 1,0	kolize s Laurentii

Český masiv

Představuje hrásťovou strukturu variského orogenu ovlivněnou alpínskou orogenezí. Období proterozoika a paleozoika formovaly území Českého masívu dvě orogeneze, někdy také označované jako geotektonické cykly:

•kadomský

v podstatě vytvořil původní stavbu Českého masívu, dnes jsou produkty kadomské orogeneze (obr. 41) zachovány nejlépe v moravsko-slezské (např. brněnský masív) a lugické oblasti (lužický pluton)

variský (někdy označovaný jako hercynský)

výrazně přetvořil především centrum Českého masívu - spojen s metamorfními pochody v celé oblasti a vznikem velkých těles vyvřelých hlubinných hornin, např. centrální masív moldanubika a středočeský pluton (obr. 42).

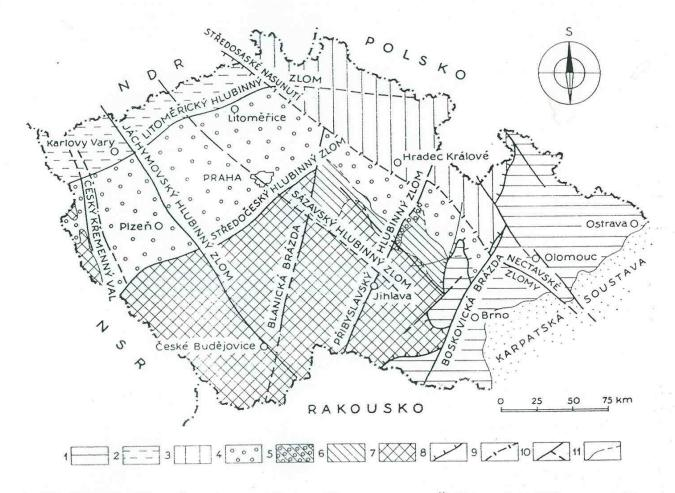
Poslední orogeneze **alpínská** Český masív jen ovlivnila, ale nepřetvořila. Způsobila tektonické pohyby bloků podél hlubinných zlomů, které se označují jako *saxonská tektonika*.

Vývoj Českého masívu je dělen na dvě etapy:

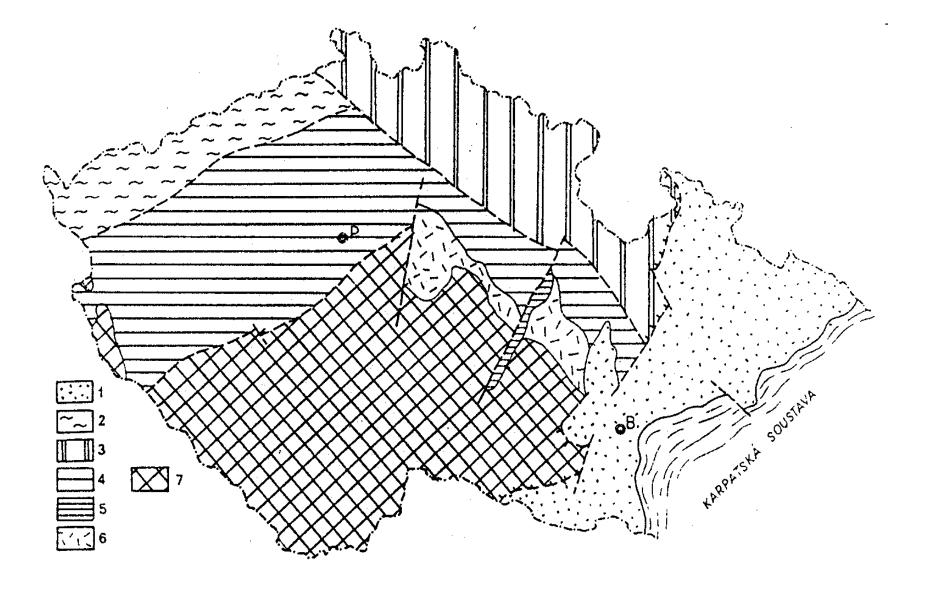
- •**předplatformní**, tzn. do úplného skončení variského geotektonického cyklu (konec prvohor). K předplatformním krystalinickým jednotkám a zvrásněnému paleozoiku se řadí:
- ·moldanubická oblast
- ·kutnohorsko-svratecká oblast
- •středočeská oblast
- ·krušnohorská oblast
- ·lugická oblast
- ·moravsko-slezská oblast

Zvláštní postavení mají **sedimenty limnického permokarbonu**, které tvoří přechod mezi předplatformním a platformním vývojem Českého masívu (v počátcích jejich sedimentace ještě doznívaly poslední pohyby patřící do variského geotektonického cyklu).

- •platformní celá oblast je stabilní a postupně ji překrývají pouze další komplexy sedimentárních hornin. K platformním jednotkám patří:
- •jura
- •křída
- •terciér
- •kvartér



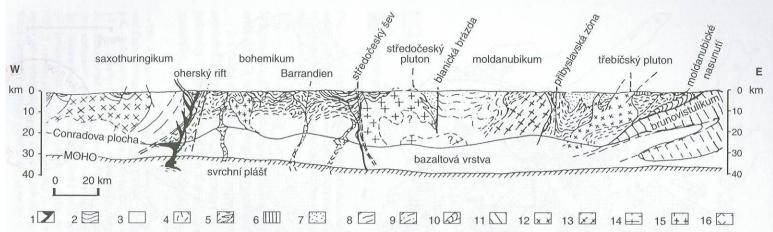
Základní rozdělení Českého masívu na oblasti na území ČSSR a nomenklatura používaná dále v textu (orig.); 1 moravskoslezská oblast, 2 krušnohorská oblast, 3 lugická oblast, 4 středočeská oblast, 5 hlinská zóna středočeské oblasti, 6 kutnohorsko-svratecká oblast, 7 moldanubická oblast, 8 moravskoslezské zlomové pásmo, 9 jižní okraj lugické oblasti, 10 základní zlomy důležité pro vymezení oblastí, 11 hranice oblastí



Bloková stavba Českého masívu. Oblasti: 1 - moravsko-slezská, 2 - krušnohorská, 3 - lugická, 4 - středočeská, 5 - hlinská zóna, 6 - kutnohorsko-svratecká, 7 - moldanubická.

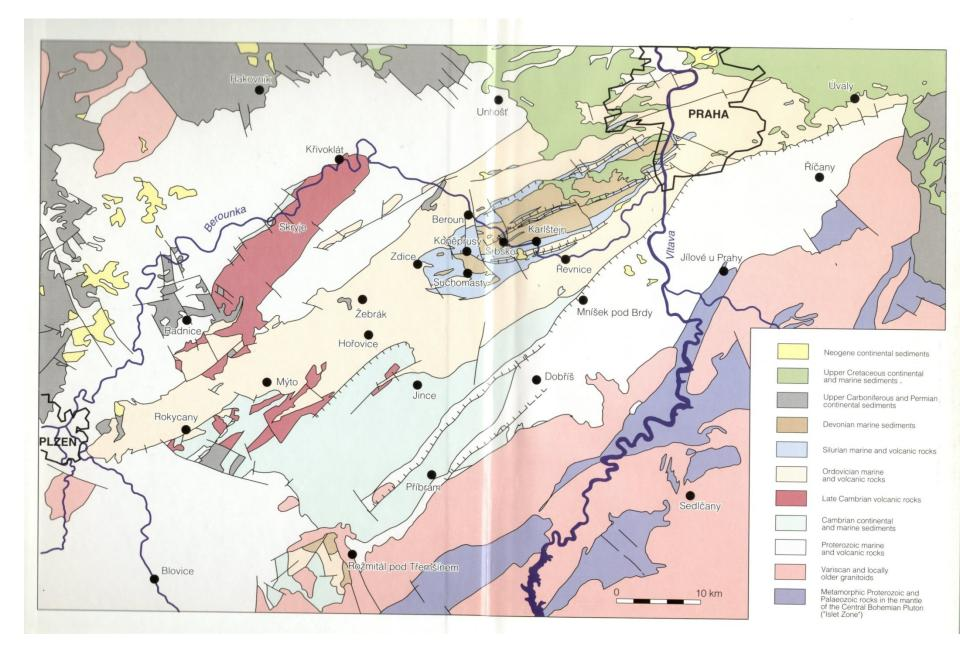
Cadomian orogenic cycle


Proterozoic of Tepla-Barrandian region



Obr. 5. Hypotetický profil Českým masivem od Saska po západní Moravu (podle Z. Mísaře 1992, průběh Conradovy a Mohorovičičovy plochy podle M. Suka – J. Weisse 1981, zjednodušeno). 1 – neovulkanity; 2–5 – proterozoické a paleozoické sedimenty a vulkanity; 6–9 – moldanubikum (6 – gföhlská jednotka, 7, 8 – pestrá skupina, 9 – jednotvárná skupina); 10 – moravikum; 11 – brunovistulikum; 12–16 – převážně variské granitoidy.

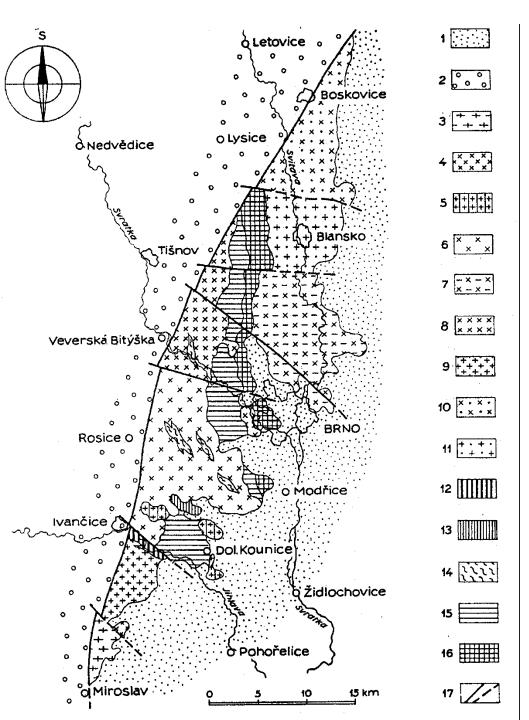
Pozn. k obr. 5. Dosavadní koncepce o hlubší stavbě Českého masivu a stylu jeho tektonické stavby jsou velmi rozdílné. Zatím co celková shoda panuje o hloubce Mohorovičičovy diskontinuity (MOHO), tj. rozhraní, které odděluje zemskou kůru od svrchního pláště Země pod Českým masivem mezi 30–40 km, význam tzv. Conradovy diskontinuity novější výzkumy nepotvrdily. Značnou dávkou subjektivity i vlivem jednotlivých geologických škol jsou pak poznamenány představy o stavbě mělčích částí zemské kůry, zejména krystalinických celků. Zde proti sobě stojí hypotézy zdůrazňující převahu klenbových a vrásových struktur (např. obr. 5), blokových staveb a koncepce dalekosáhlých plochých násunů a příkrovů směřujících z centra masivu na periferii (např. Matte et al. 1991). Mezi jednotlivými směry pak existuje řada kompromisních variant. Veškeré celkové geologické řezy Českým masivem je proto třeba hodnotit v současném stavu výzkumů jako značně hypotetické.





Obr. 4. Stratigrafické schéma proterozoika Barrandienu (podle J. Maška 1982). 1 – střídání prachovců a jílových břidlic; 2 – střídání prachovců, drob a jílových břidlic; 3 – sc; 4 – černé břidlice; 5 – buližníky; 6 – pyroklastika kyselých a intermediálních vulkanitů; selé vulkanity; 8 – intermediální vulkanity; 9 – bazické vulkanity ("spility").

V severozápadní části Železných hor se vyskytují silně tektonicky postižené mírně regionálně metamorfované svrchoproterozoické sedimenty. Ekvivalent kralupsko-zbraslavské skupiny se vyznačuje větším podílem černých břidlic se sulfidy (pyrit, pyrhotin) a manganolity. Ložisko Fe-Mn rud u Chvaletic představuje významný stratigrafický horizont, který rozděluje vrstevní sledy na 1) předložiskové s převahou fylitů a drob a s polohami bazických vulkanitů, 2) ložiskové s karbonátovými rudami Mn a Fe a břidlicemi s pyritem a 3) položiskové, charakterizované zvýšeným podílem kyselého vulkanického materiálu. V nadloží pak vystupuje soubor označovaný někdy jako subkambrium, který je srovnáván se štěchovickou skupinou tepelsko-barrandienské podoblasti. Na rozdíl od ní jsou zde však zastoupeny vulkanity a jeho ohraničení vůči nadložnímu kambriu není ostré.

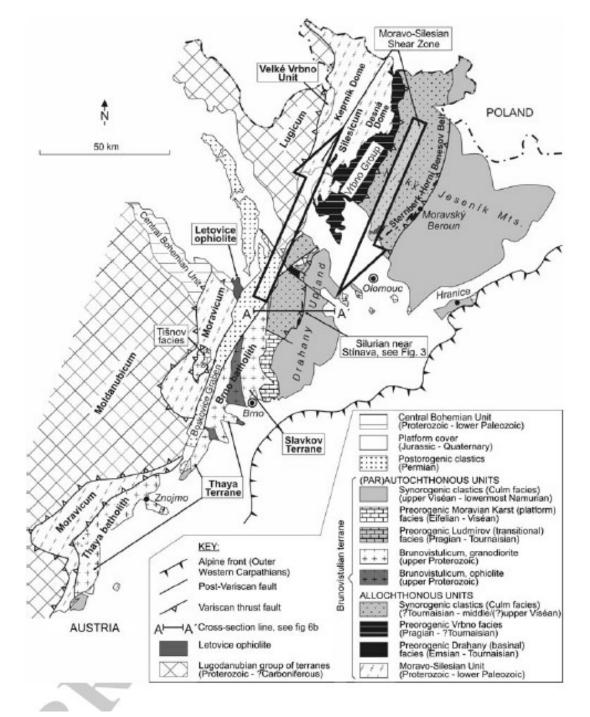


•Brunovistulikum

Spolu s moravikem a silesikem součást moravskoslezské oblasti.

Je to velká krystalinická jednotka tvořená převážně hlubinnými magmatickými horninami a částečně metamorfity, která se nachází v podloží téměř celé Moravy a Slezska. Z větší části je zakryta sedimentárními horninami. Na východ se brunovistulikum noří pod karpatské příkrovy a jeho východní okraj není znám. Na povrch vystupuje jako brněnský masív a drobná tělesa granitoidů v okolí Olomouce

Fig. 2 Simplified geological sketch and subdivision of the Brunovistulian terrane and its position at the easten margin of the Bohemian Massif

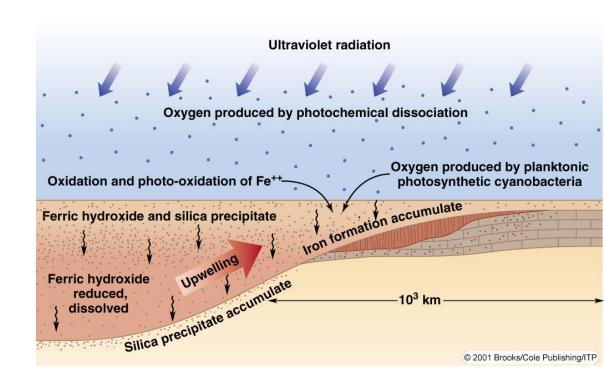


• as precentinent formed in the Neproteroxic (Rodina) • pan-African crogeny (ca. 950450 Ma) - very largelasting certainly dachronus, may be multiple events, many acasent well dated - dear evidence for modern style plate tectorics - chiclites, calcalkaline bath diths, major horizontal displacements, flyschandinolasse - also much graulite facies metamorphism (extensive uplification continental collision?) • Pan-African is best developed in East Africa - also includes West African crogens (Dahmeyan Pharusian) - Baziliano (Bazil) - Cadmian (Eurore)

- - -Cadmian(Europé)
 - Avalorian?

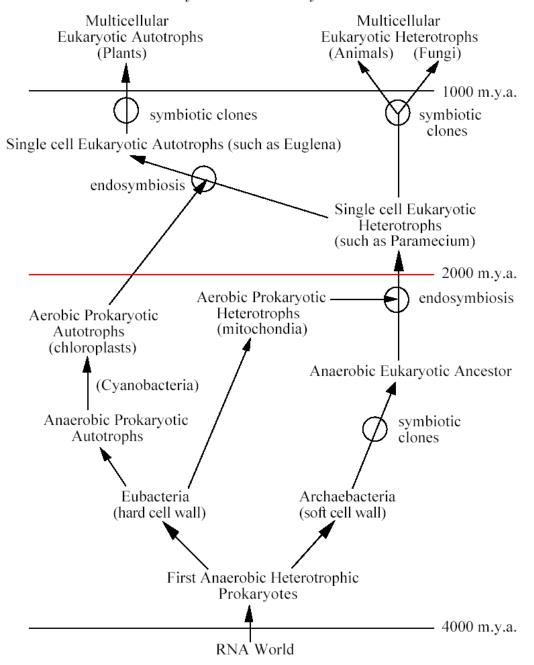
Model for origin of BIF

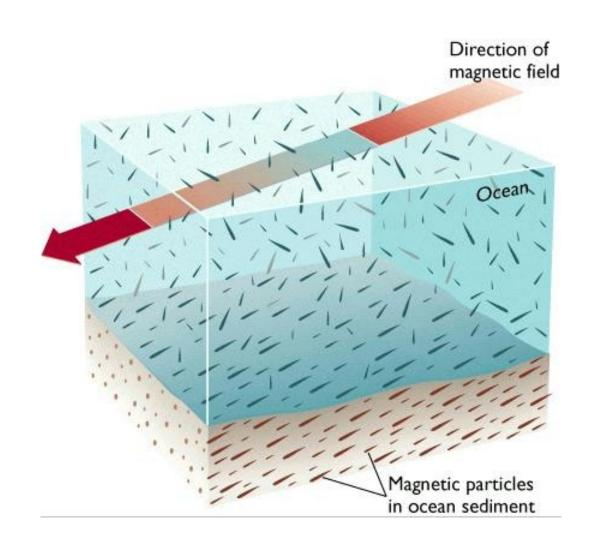
- Oxygen-rich upper ocean
- Oxygen-poor deep ocean
- Upwelling brings Fe and Si-rich water up
- Precipitation occurs



Beginning 2.3 Bya, iron minerals in soils on land began to be oxidized (rusted) during weathering. Soils turned red. The atmosphere must have contained O_2 for this to occur.


Endosymbiosis & Eukaryotic Cells



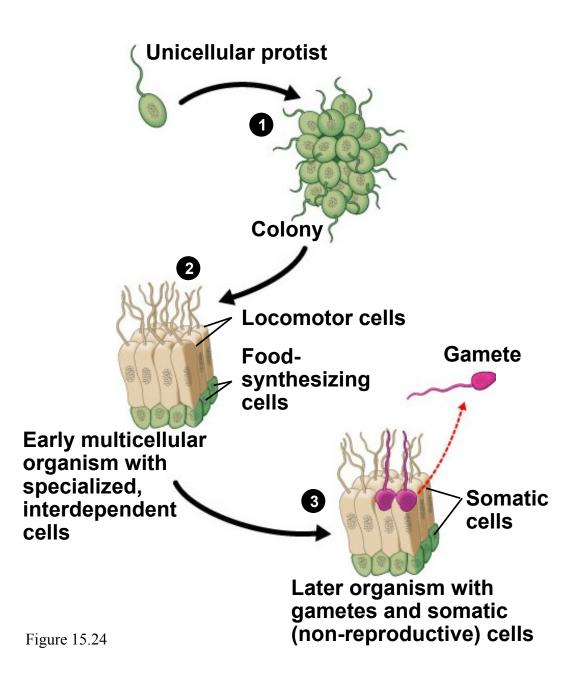


Next step:

• 1.4 Ga multicellular algae (?) Montana



• The evolutionary links between unicellular and multicellular organisms were probably colonial protists



Diversification of Multicellular Algae

- Early Multicellular EK
- Allowed for larger size and cell specialization
- Oldest multicellular organism (Fig 4.9)
 - Red Algea about 1.0 Ga

Cambrian-Precambrian Transition

~ 670 Ma		- 600 Ma ~ 58	30 Ma ~ 560) Ma	
LATE PRECAMBRIAN (VENDIAN)		-3-3-3-3-	EARLY CAMBRIAN		
	Ediacarian		Tommotian	Atdabanian	
	Ediacaran soft-bodied fauna	Low-diversity shelly fauna	Moderate-diversity shelly fauna	High-diversity shelly fauna	
		II	III	TRILOBITES	
			LAPWORT	HELLA	
Soic		to Receive the	ARCHAEOCYAT	HANS	
HOZ			BRACHIOPODS		
PROTEROZOIC			DEEP VERTICAL	. BURROWS	
LATE	SIMPLE TRACES	SIMPLE TRACES COMPLEX TRACES (anthropods, worms, etc.)			
5		ANABARIT	ES		
		PROTHER	TZINA	CONTROL OF THE OPENING SEC.	
	SINOTUBULITES				
	CLOUDINA	>			
EDIACAR	SAN FAUNA				