

Geographical and ecological differentiation of *Fagus* forest vegetation in SE Europe

A. Marinšek, U. Šilc & A. Čarni

Keywords

Balkans; Beech forest; Chorotypes; Classification; Gradients; Phytogeography; Plant traits; Syntaxonomy

Abbreviations

BF = beech forests; EIV = ecological indicator values; ICPN = International Code of Phytosociological Nomenclature (Weber et al. 2000)

Nomenclature

Flora Europaea (Tutin et al. 1964–1993); International Code of Phytosociological Nomenclature (Weber et al. 2000).

Received 8 August 2011 Accepted 30 March 2012 Co-ordinating Editor: Joop Schaminée

Marinšek, A. (Corresponding author, marinsek@zrc-sazu.si), Šilc, U. (urban@ zrc-sazu.si) & Čarni, A. (carni@zrc-sazu.si): Institute of Biology, Scientific Research Centre of the Slovenian Academy of Sciences and Arts, Novi trg 2, Ljubljana, 1000, Slovenia Čarni, A.: University of Nova Gorica, Vipavska 13, Nova Gorica, 5000, Slovenia

Abstract

Questions: What is the main syntaxonomical pattern within beech forests in SE Europe? What macroecological and ecological factors distinguish these forests?

Location: SE Europe: Balkan Peninsula, from the SE Alps in Slovenia, through Croatia, Bosnia and Herzegovina, Serbia, Montenegro and the Republic of Macedonia to N and NE Greece and Bulgaria, covering ca. 400 000 km² over a length of 1000 km.

Methods: With a view to differentiating beech and beech–fir forests, a data set of 5952 published and unpublished phytosociological relevés were surveyed. After stratification, 997 relevés remained. Cluster analysis of the data set was used to calculate diagnostic species for each cluster. Ecological indicator values (EIV) were used to estimate ecological conditions. Average EIV, altitude, latitude and longitude for relevés of each cluster were plotted in a detrended correspondence analysis (DCA) diagram for ecological interpretation of clusters and relationships between clusters. Correlations between DCA relevé scores and explanatory variables (EIV, portion of life forms and chorotypes, altitude, latitude and longitude) were subsequently calculated.

Results: Cluster analysis divided mesophilous beech forests of SE Europe into two major clusters. Beech forests can therefore be classified into two alliances, *Aremonio-Fagion* and *Fagion moesiacae*. Further division revealed seven beech and beech–fir forest types, which we interpreted geographically and ecologically. A significant increase in the proportion of chamaephytes, hemicryptophytes and therophytes was detected along the main macroecological gradient towards the S and E. At the same time, the proportion of geophytes and phanerophytes significantly decreased in the same direction. There was also a significant increase in the proportion of Stenomediterranean, Eurymediterranean, Mediterranean-Montane, and Eurasian species, while Boreal species, as expected, decreased toward the southeast. The main differentiation of beech forests in SE Europe is due to macroecological factors (macro-climatic and historical development of vegetation), whereas local ecological factors (particularly temperature and moisture) are reflected in the differentiation of sub-alliances.

Conclusions: Our study confirmed two major groups of beech forests in the research area, which could be classified into two alliances. It also revealed that there is not just an altitudinal distribution of beech forests in the SE part of the research area, but also structural and functional changes of communities as a result of the altitudinal limitation of beech forests and changed macroclimatic factors.

Introduction

Beech forests (BF) make up a remarkably high proportion of the European forest landscape (Bohn et al. 2004). In

Central Europe, BF occupy various sites and have a wide altitudinal range, while in S Europe, within their range limit, they can only be found in humid mountain areas (Bergmeier & Dimopoulos 2001; Dierschke & Bohn 2004).

In general, differences among *Fagus* forests are due to broad scale (historic, phytogeographic, macroclimatic and macroecological) and regional (edaphic, meso-climatic and ecological) factors (Bergmeier & Dimopoulos 2001). Soil ecology is usually considered to be the principal factor on a regional scale (Ellenberg 1996), while on a broader scale macroecological (geography and climate) differentiation has precedence (Dierschke 1990; Dierschke & Bohn 2004). Dierschke & Bohn (2004) proposed a differentiation of European BF into nine regional, geographically based alliances, with subsequent partition towards various suballiances, based on the combination and gradual disappearance of several groups of plant species, due to changed ecological factors.

Which factors should be considered more important for classification is an ongoing topic among syntaxonomists dealing with the classification of European *Fagus* forests (Soó 1964; Horvat et al. 1974; Török et al. 1989; Dierschke 1990; Dierschke & Bohn 2004). Willner (2002) and Tzonev et al. (2006) follow an approach based on ecological factors, while Dierschke (1990), Dierschke & Bohn (2004), Dzwonko & Loster (2000) and Bergmeier & Dimopoulos (2001) emphasize geographical differentiation. Various comparative studies suggest that classifications based on both ecological and geographical differentiation are generally more adequate than those that consider ecological or geographical differences alone (e.g. Dzwonko & Loster 2000).

The syntaxonomy of BF of the Balkans is far less clear than that in Central and Western Europe (Dzwonko & Loster 2000). A number of different classifications exist, mostly regional (Dzwonko & Loster 2000; Bergmeier & Dimopoulos 2001; Tzonev et al. 2006; Tsiripidis et al. 2007), as well as several check lists (Stefanović 1986; Marinček et al. 1992; Vukelić & Baričević 2002; Redžić 2007; Rexhepi 2007; Trinajstić 2008; Šilc & Čarni 2012), but without a synthesis over the whole area.

In earlier studies, BF of the investigated area were distinguished as regional alliances of Fagus sylvatica forests. Horvat (1938) mentioned the possibility of including forests from the SE Alps to Albania and Greece in the special genetic-geographic group called Fagion sylvaticae illyricum. Horvat (1950) later classified beech forests from Macedonia and Serbia into the Fagion illyricum alliance and pointed out their different floristic composition and smaller number of Illyrian elements in comparison with BF in the N Balkans (Slovenia and Croatia). BF of SE Serbia and Bulgaria were assigned by Soó (1963, 1964) to the Fagion dacicum alliance, although many diagnostic species of this alliance are not present in these areas. He designated them Moesian BF, with Fagus moesiaca as the differential species. Dafis (1973) used the name Fagion moesiacae to comprise Hellenic Fagus forests (today it is designated Geranio versicoloris-Fagion), although the alliance Fagion moesiacae was

considered valid in Blečić & Lakušić (1970) for Montenegro. Horvat et al. (1974) analysed some new data and described and validated the *Fagion moesiacum* alliance, distributed in the C and E Balkans, but they used an illegitimate name, as Fukarek (1969) had invalidly used the same name for the alliance even earlier – for acidophilous BF. They delineated the geographical range of the *Fagion moesiacum* alliance according to the range of the putative taxon *Fagus moesiaca*. This opinion was largely accepted for the region (Jovanović et al. 1986). The illegitimately described name *Fagion illyricum* was replaced (Török et al. 1989) with a new name, *Aremonio-Fagion*. A nomenclatural revision of the associations classified within the alliance *Aremonio-Fagion* was made by Marinček et al. (1992).

During our research, we were faced with difficulties because there was no unified viewpoint concerning the syntaxonomical classification of BF, and we found that these forests have been classified into various alliances. Many authors have examined BF in the C and E part of the Balkans in the last 10 years. The proposed classification of BF of SE Serbia, the Republic of Macedonia and N and C Greece by Dzwonko & Loster (2000) did not consider Fagion moesiacae and included BF in the Aremonio-Fagion alliance. Bergmeier & Dimopoulos (2001) classified Greek BF into Fagion sylvaticae. Rodwell et al. (2002) proposed that beech and fir-beech forests of the area E of the River Drina and on the Rhodope Mountains should be classified into Doronico orientalis-Fagion moesiacae. Dierschke & Bohn (2004) placed BF of this area into two alliances: those of the C Balkans (from S Serbia and Macedonia to W Bulgaria) into Doronico columnae-Fagion moesiacae and those of NE and C Greece into Doronico orientalis-Fagion moesiacae. Tzonev et al. (2006) also did not support the concept of the alliance Fagion moesiacae and pointed to the relationship of Bulgarian mesophilous and acidophilous BF to Doronico columnae-Fagenion moesiacae and thermophilous BF to Doronico orientalis-Fagenion moesiacae but they included Bulgarian BF in three different alliances (Luzulo-Fagion, Asperulo-Fagion and Cephalanthero-Fagion) that were very close to the proposal of Willner (2002) for the S-C European beech forests. The name Fagion moesiacae was not considered in the case of BF in Bosnia and Herzegovina and was replaced with a new but invalid name, Seslerio-Fagion sylvaticae (Redžić & Barudanović 2010).

Faced with a similar question to that of Bergmeier & Dimopoulos (2001), as to how Greek *Fagus* forest communities syntaxonomically correspond to their Balkan and European counterparts, we tried to answer the question within the framework of SE Europe.

The goals of our study were: (1) to establish the main vegetation types of BF communities in SE Europe (excluding acidophilous types) and to discuss the possible syntaxonomical interpretations of the distinguished vegetation types; and (2) to detect the major factors that influence BF vegetation in SE Europe.

Taxonomic remarks

At the subspecies level of Fagus taxa, the situation in the investigated area is complicated. There are two welldefined subspecies: Fagus sylvatica subsp. sylvatica and F. sylvatica subsp. orientalis (Denk 1999) but, in 1933, Czeczott reported Fagus moesiaca in the Balkan Peninsula as a species having intermediate morphological characters between these two subspecies. In terms of the latest and most accepted taxonomic classification, it is a species whose taxonomic status is still unclear and it has been the subject of a number of studies (Gömörv et al. 1999; Magri et al. 2006; Gömöry & Paule 2010). Many authors, mainly from Serbia, still distinguish it (Cvjetićanin 2003; Cvjetićanin & Novaković 2004; Čurović et al. 2011) and many authors allow its existence with some reservations (Gömöry et al. 1999; Magri et al. 2006; Brus 2010; Gömöry & Paule 2010). Distinguishing F. moesiaca as a separate taxon (whatever the rank) does not seem justified in the opinion of Gömöry & Paule (2010). If such a taxon was to be used for European populations originating from Balkan glacial beech refugia, then it must be reserved for populations in the very southern part of the Balkans, as proposed by Magri et al. (2006).

Methods

Our study comprises forests of *F. sylvatica* subsp. *sylvatica* in the SE part of Europe; from the SE Alps in Slovenia, through Croatia, Bosnia and Herzegovina, Serbia, Montenegro, Bulgaria and Macedonia to N and NE Greece (Fig. 1).

In terms of the long gradient (approximately 1000 km), climatic conditions in the SE are different from those in the NW. Generally, the temperature in the S part is higher and the precipitation is lower. A sub-mediterranean mountainous climate prevails, characterized by high winter precipitation and markedly low summer precipitation (Fig. 2).

Published and unpublished relevés of BF made in this area were taken into consideration for the purpose of the study (Appendix S1). All the relevés were made according to the Braun-Blanquet approach (Braun-Blanquet 1964) and were stored in the TURBOVEG database (Hennekens & Schamineé 2001). From the total number of collected relevés (n = 5952), we selected those of BF in which *F. sylvatica* subsp. *sylvatica* had a cover value of at least two in the tree layer according to the Braun-Blanquet scale. We treated *F. moesiaca* as *F. sylvatica* subsp. *sylvatica*, as many authors have also done in previous studies (Dzwonko et al. 1999; Bergmeier & Dimopoulos 2001;

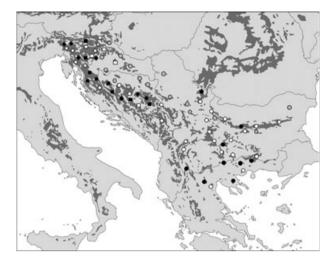


Fig. 1. Study area on a segment of the vegetation map of SE Europe (Bohn et al. 2004) with the distribution of beech forests (dark grey) and symbols that mark positions of each beech forest vegetation type separately. Legend: squares – alliance *Aremonio Fagion*, circles – alliance *Fagion moesiacae*, \Box – Cluster 1, \blacksquare – Cluster 2, \Diamond – Cluster 3, \blacklozenge – Cluster 4, \bigcirc – Cluster 5, \circ – Cluster 6, \blacklozenge - Cluster 7. Symbols for clusters are placed subjectively on the map in relation to the highest frequency of occurrence.

Tzonev et al. 2006). *Fagus sylvatica* subsp. *orientalis* forests were not within the focus of our research and were not taken into consideration. We also omitted relevés of the alliances *Luzulo-Fagion* and *Geranio versicolor-Fagion*. The first was omitted because of the acidophilous site characteristics of BF combined in this alliance. The second, BF of the alliance *Geranio versicolor-Fagion*, appear in NW Greece and show a trans-Adriatic distribution pattern with considerable floristic deviation from other *Fagus* forest types in eastern parts of N Greece (Bergmeier & Dimopoulos 2001; Di Pietro 2009). It was first described as *Fagion hellenicum* (Quézel 1967).

In order to avoid an unequal proportion of communities with a high number of samples (oversampling), where possible we chose a maximum ten relevés from each beech forest association, defined by name. Selection was made in such a way that different authors, different publications and different locations within the area were represented (Košir et al. 2008; Čarni et al. 2009). We a posteriori georeferenced 997 relevés that remained after this selection. Where the occurrence of individual species was specified for different layers, all strata were amalgamated into one layer, by default function in the JUICE 7.0 program (Tichý 2002). In order to reduce noise in the analysis, taxa occurring in six or fewer relevés were omitted from the analysis (Tsiripidis et al. 2007). Taxa treated at different taxonomic levels (e.g. subspecies, variety) were aggregated to the upper level. Records of species determined to genus level were deleted from the data set. We also excluded moss and lichen species,

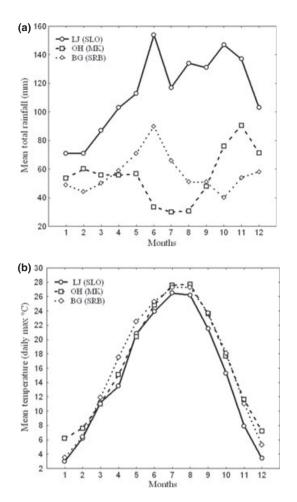


Fig. 2. Mean total rainfall (**a**) and mean monthly temperatures (**b**) in the research area. Climatological information for Ljubljana (Slovenia – SLO) and Ohrid (Republic of Macedonia – MK) is based on monthly averages for the period 1971–2000 and for Belgrade (Serbia – SRB) for the period 1961–1990 according to World Meteorological Organization data (http://www.wmo.int/pages/index_en.html).

since many authors did not record them. In total, 385 species remained in the data set. Species nomenclature is according to Flora Europaea (Tutin et al. 1964–1993).

As beech forest species we selected species with their ecological optima in BF, they are shade-tolerant and adapted to mesic conditions (Ellenberg 1996). For comparison of such species between clusters, we used the beech forest species list from Willner et al. (2009).

For estimation of ecological conditions, we used species ecological indicator values (EIV) for light (L), temperature (T), moisture (M), soil reaction (S), continentality (C) and nutrients (N) (Pignatti et al. 2005). These indicator values have been used in various studies in the Balkans (Bergmeier & Dimopoulos 2008; Šilc et al. 2009; Kavgaci et al. 2010). We were unable to obtain EIV for 25 out of the 385 species; i.e. 6.5% of the total number of species. With up to

20% of taxa excluded from the relevés, environmental indicator values are only weakly affected (Ewald 2003a). We also used chorotypes and life forms (Raunkiaer 1934; Jordanov 1963–1979; Josifović 1970–1977; Pignatti et al. 2005) to support interpretation of the classification.

We carried out cluster analysis of the data set in the program PC-ORD 5 (MjM Software Design; Gleneden Beach, OR, USA), using relative Sörensen (Rel. Manh.) as a distance measure and Ward's algorithm for dendrogram construction.

Diagnostic species of each of the clusters were calculated in JUICE 7.0 (Tichý 2002) by calculating the fidelity of each species to each cluster using the phi-coefficient as a fidelity measure (Bruelheide 2000; Chytrý et al. 2002). In our calculations, each cluster was compared with the other relevés in the data set, which were taken as a single, undivided group. The threshold phi-value for the species to be considered diagnostic was set at 0.20. Fidelity calculation was made using presence/absence data. Clusters consisted of unequal numbers of relevés and higher phi-values for larger clusters were therefore expected. In order to avoid this, each of the *n* clusters was virtually equalized to 1/*n* of the size of the entire data set (Tichý & Chytrý 2006). The statistical significance of the concentration of each species in each cluster was measured with Fisher's exact test (P < 0.001) (Chytrý et al. 2002). A data set divided into two main clusters was used for estimation of diagnostic species of the alliances. The same procedure was used as for the individual clusters. The results of the classification are presented in a synoptic table, in which both percentage species frequencies and phi-values higher than 0.20 are indicated. The description of the new syntaxon was done according to the ICPN.

Detrended correspondence analysis (DCA) was performed using JUICE 7.0 (Tichý 2002) in the environment of R software (R Development Core Team 2008; R Foundation for Statistical Computing, Vienna, AT, USA), using the *vegan* package. For better ecological interpretation and the relationships between these clusters, average EIV and the altitude of each relevé were used in a diagram as supplementary environmental data. Original releves were plotted as centroids. Correlations between DCA relevé scores and explanatory variables (EIV, life forms, chorotypes, altitude, latitude and longitude) were calculated, using the non-parametric Kendall-Tau coefficient in the program Statistica 7.0 (2004; http://www.statsoft.com).

It is accepted (Čarni et al. 2009) that the main macroecological gradient goes along the Dinaric Alps in a direction from NW to SE. We therefore projected the longitude and latitude of a single relevé onto this gradient. We obtained the distance along the major gradient for all the relevés, to be used as an explanatory variable for vegetation patterns. The Mann–Whitney *U*-test was used to test differences between the two separated groups of clusters (northern group = clusters 1-4, southern group = clusters 5-7).

Results

Classification of the selected 997 phytosociological relevés is presented in the dendrogram (Fig. 3) and in the synoptic table (Table 1). The first division of the clusters is at the level of two major groups of BF, and reveals BF of the NW part of the investigated area, traditionally classified in the alliance *Aremonio-Fagion* (northern group) and BF of the central and eastern part in the alliance *Fagion moesiacae* (southern group). Further division continues into seven clusters – units that can be best interpreted ecologically and geographically. Diagnostic species for each of the accepted clusters are presented in Table 1. The distribution of the vegetation units is presented in Fig. 1.

Cluster 1 combines relevés that represent montane BF of the NW part of the investigated area and are traditionally treated as *Lamio orvalae-Fagenion*, a central suballiance of the *Aremonio-Fagion* alliance. Such BF mostly occur in Slovenia and along the Dinaric Alps to Bosnia and Herzegovina, at an average of 840 m a.s.l. (Figs 1, 3 and 5). Diagnostic species are *Corydalis cava, Isopyrum thalictroides, Paris quadrifolia, Arum maculatum* and others (Table 1).

Cluster 2 incorporates mostly relevés of beech–fir forests. These forests are part of the *Lamio orvalae-Fagenion* suballiance. The area of distribution of such forests is very similar to that of Cluster 1, with an average altitude of 1086 m. Diagnostic species are *Abies alba, Rubus fruticosus, Oxalis acetosella, Rhamnus alpinus* subsp. *fallax,* etc. (Table 1).

Cluster 3 consists of thermophilous BF of the NW part and syntaxonomically corresponds to the suballiance *Ostryo-Fagenion*. The vegetation of this type can be found on

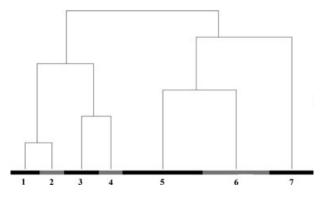


Fig. 3. Classification of seven relevé groups of beech forest vegetation of SE Europe. Two large groups of clusters, revealing two alliances (*Aremonio-Fagion* and *Fagion moesiacae*), are distinguished. Numbers refer to Table 1.

southern, dry and warm slopes, with an average altitude of 612 m a.s.l, mostly in Slovenia. *Fraxinus ornus, Cyclamen purpurascens, Tanacetum corymbosum, Carex flacca, Solidago virgaurea* and others are diagnostic species for this vegetation unit (Table 1).

Cluster 4 mainly includes relevés of altimontane and subalpine BF, as well as relevés of a community of lower altitudes thriving on northern slopes (*Arunco-Fagetum*). It syntaxonomically corresponds to the suballiance *Saxifrago rotundifoliae-Fagenion*. It represents BF vegetation of the highest altitudes, mostly from Slovenia to the central part of Bosnia and Herzegovina (average altitude 1256 m a.s.l). Diagnostic species are *Asplenium viride, Rubus saxatilis, Rosa pendulina, Clematis alpina, Lonicera alpigena*, etc. (Table 1).

Cluster 5 represents communities that are situated in the lowlands on the southern edge of the Pannonian plain and on the plains of NE Bulgaria (Danubian plain). It combines BF that grow mainly in the rare solitary mountains in the Pannonian region in the NE part of the research area and lowland BF, mainly from Serbia and C and E Bulgaria (average altitude 662 m a.s.l). These are not the most favourable habitats for BFs. Due to high temperatures and low precipitation they are more suitable for oak forests. Only a limited number of species characteristic of BF appear in this cluster and the phytogeographic pattern is thus not clear. We suggest *Tilio tomentosae-Fagenion sylvaticae* as the name of this new suballiance, with *Tilia cordata*, *Glechoma hirsuta* and *T. tomentosa** (see Appendix 1) as diagnostic species (Table 1).

Cluster 6 incorporates relevés of montane BF that thrive in the Republic of Macedonia, SE Serbia, W Bulgaria and N Greece; at the highest altitudes, at an average of 1262 m a.s.l. (Figs 1, 3 and 5). It is traditionally treated as *Doronico columnae-Fagenion moesiacae*. Diagnostic species are *Lapsana communis, Moehringia trinervia, Melica uniflora, Poa chaixii, Pulmonaria rubra, Helleborus cyclophyllus* and others (Table 1).

Cluster 7 consists of BF under the influence of the mediterranean climate. They thrive in N Greece, Bulgaria and the Republic of Macedonia, at an average altitude of 1220 m a.s.l. (Figs 1, 3 and 5) and correspond to *Doronico orientalis-Fagenion sylvaticae*. Diagnostic species are *Abies borisii-regis*, *Orthilia secunda*, *Lathyrus alpestris*, *Silene multicaulis*, *Monotropa hypopitys*, *Doronicum orientale* and others (Table 1).

The results of cluster analysis were used in ordination, using DCA with passively projected EIV and geographic indicators (altitude, latitude and longitude; Fig. 4). Axis 1 is highly correlated with latitude and longitude, while Axis 2 shows a higher correlation with altitude. It can be seen that temperature and moisture correlate with both Axis 1 and 2. They change in a NW–SE direction, as shown in Table 2, although they also change on a local scale **Table 1.** Synoptic table of SE European beech forests. Species values are percentage frequencies. Diagnostic species of individual suballiances are shaded and ranked by decreasing fidelity. Only species with $\phi > 0.20$ are included among diagnostic species. Diagnostic species of alliances are indicated in the first column.

Diagnostic spec. for alliances	Alliance		A	F			Fm	
	Group No. (Clusters)	1	2	3	4	5	6	7
	No. of relevés	97	80	78	114	263	219	146
	Average number of species	36	35	37	37	24	27	13
	Average number of beech forest species	18	17	11	13	1	9	3
Montane BF (<i>Lamio orvalae-</i> F								
AF	Corydalis cava	36	-	-	-	3	2	-
	Isopyrum thalictroides	36	1	_	2	3	2	_
	Paris quadrifolia	72	40	14	25	7	13	-
	Arum maculatum	42	9	3	-	11	9	1
	Galanthus nivalis	25	1	4	1	2	1	_
	Leucojum vernum	19	2	-	1	-	1	-
	Cardamine waldsteinii	26	9	-	3	1	2	-
	Sambucus nigra	42	18	6	3	18	8	1
	Cardamine bulbifera	80	39	15	29	40	64	19
	Cardamine kitaibelli	19	5	1	—	1	1	-
	Lunaria rediviva	20	8	-	-	2	1	-
	Adoxa moschatellina	20	4	1	4	1	4	_
	Asplenium scolopendrium	26	16	5	_	5	1	_
	Dryopteris filix-mas	84	72	28	46	38	58	20
AF	Acer pseudoplatanus	86	69	72	61	52	20	10
	Stellaria nemorum subsp. glochidisperma	8	-	-	-	-	-	-
	Allium ursinum	22	5	3	3	2	9	-
	Polygonatum multiflorum	43	20	37	8	19	1	_
	Vicia oroboides	22	_	5	12	4	_	1
AF	Lamium orvala	36	28	21	12	3	3	1
AF	Ranunculus lanuginosus	18	6	-	12	1	-	-
	Anemone ranunculoides	14	1	_	2	1	9	_
	Corydalis solida	9	_	—	-	2	2	1
	Anemone nemorosa	55	42	21	44	20	32	1
AF	Senecio nemorensis subsp. fuchsii	32	12	27	24	4	_	_
	Ranunculus ficaria	9	_	—	-	4	1	_
	Ulmus glabra	32	25	21	4	14	3	1
AF	Actaea spicata	43	38	24	28	7	14	2
	Veratrum album	23	5	3	21	2	7	_
AF	Aconitum vulparia	16	5	6	10	-	-	-
Beech-fir forests (Lamio orva	lae-Fagenion)							
AF	Abies alba	25	99	15	43	24	11	3
	Rubus fruticosus	1	35	-	3	3	1	-
AF	Oxalis acetosella	49	82	10	39	14	35	5
AF	Rhamnus alpinus subsp. fallax	11	44	5	19	3	4	-
	Senecio nemorensis agg.	14	45	8	11	6	16	1
	Ajuga reptans	5	44	8	14	21	10	2
	Sambucus racemosa	2	20	3	-	5	1	-
	Sanicula europaea	44	71	23	26	37	36	9
	Hordelymus europaeus	10	28	-	1	3	15	-
	Athyrium filix-femina	51	64	14	23	31	25	8
	Carex sylvatica	38	51	18	11	27	3	5
AF	Cardamine trifolia	22	36	8	24	2	-	-
4F	Lonicera nigra	3	21	-	14	1	-	-
	Dryopteris dilatata	4	19	1	5	1	5	-
	Polystichum aculeatum	27	49	10	32	17	19	4
	Viola reichenbachiana	34	65	26	33	41	46	15
	Rubus idaeus	11	38	4	24	5	23	15
AF	Festuca altissima	11	22	3	15	3	1	_
	Adenostyles alliariae	9	20	_	13	1	5	1
	Solanum dulcamara	3	10	1	_	2	_	_
	Euphorbia amygdaloides	39	68	37	55	32	48	18
	Myosotis sylvatica	12	20	_	4	3	9	3

Thermophilous BF (Ostryo-Fagenion)							
AF	Fraxinus ornus	11	1	76	10	19	7	5
	Cyclamen purpurascens	42	21	91	42	6	1	_
	Tanacetum corymbosum	3	_	36	1	4	1	_
	Carex flacca	_	_	28	_	2	_	_
AF	Solidago virgaurea	9	5	62	28	12	1	2
	Ostrya carpinifolia	4	2	47	10	5	7	4
AF	Sorbus aria	8	8	55	31	3	1	2
	Melittis melissophyllum	4	_	44	8	15	2	3
	Primula vulgaris	7	_	45	11	10	7	3
	Clematis vitalba	16	5	47	3	15	5	1
	Convallaria majalis	9	_	40	11	3	6	1
	Rosa arvensis	12	_	40	_	14	5	4
		7	4	38	3	9	7	4
	Campanula trachelium				э 1			
	Peucedanum oreoselinum	-	-	17		- 1	-	-
	Laserpitium latifolium	1	1	19	4	1	-	-
	Vincetoxicum hirundinaria	_	-	19	4	2	1	_
	Sesleria autumnalis	1	1	23	4	6	2	_
	Tamus communis	13	-	33	4	15	4	1
	Acer campestre	13	-	36	1	25	5	1
	Berberis vulgaris	1	_	12	_	-	-	_
	Sorbus torminalis	-	-	21	-	8	4	1
	Cornus sanguinea	9	_	22	4	3	1	-
	Asarum europaeum subsp. caucasicum	2	_	13	1	-	-	-
AF	Aposeris foetida	27	2	40	25	6	2	-
	Euphorbia dulcis	19	2	28	2	8	-	-
	Viburnum lantana	7	_	23	4	6	4	_
AF	Carex digitata	18	9	40	28	8	7	1
	Centaurea montana	_	_	10	2	_	_	_
	Cornus mas	3	_	23	_	13	7	1
AF	Buphthalmum salicifolium	_	_	15	9	_	_	_
	Cruciata glabra	2	1	18	1	7	1	1
	Crataegus monogyna	3	2	28	7	19	5	_
AF	Helleborus niger	10	8	28	19	_	1	_
	Anthericum ramosum	_	_	20	1	_		_
AF	Erica herbacea	_	_	15	10	_	_	_
AF	Anemone trifolia	_	1	19	15	1	1	_
AI	Ligustrum vulgare	2	_	14	-	5	1	_
		12	5	36	28		4	1
	Galium sylvaticum agg.					14 3		
	Crataegus laevigata	-	-	10	-		_	-
	Melampyrum sylvaticum	2	1	14	4	2	1	_
	Salvia glutinosa	29	34	49	15	25	11	1
	Campanula persicifolia	_	—	14	1	2	5	2
	Peucedanum austriacum	2	-	13	3	2	-	1
AF	Hacquetia epipactis	21	9	27	11	2	-	-
AF	Lonicera xylosteum	18	18	36	21	3	12	1
	Rhamnus cathartica	1	-	8	-	1	-	-
AF	Galium laevigatum	2	-	17	14	1	-	-
	Brachypodium sylvaticum	18	9	36	6	25	12	4
	Acer obtusatum	3	2	21	3	8	8	2
	Staphylea pinnata	8	4	14	_	1	_	_
	Viburnum opulus	2	_	9	2	1	_	_
	Serratula tinctoria	2	_	8	_	1	1	_
	Mercurialis ovata	_	_	9	_	2	1	2
								-
	balpine BF (Saxifrago rotundifoliae-Fagenion)				_			
AF	Asplenium viride	1	1	-	39	-	1	_
AF	Rubus saxatilis	-	2	3	33	_	1	_
AF	Rosa pendulina	8	10	8	51	4	4	_
AF	Clematis alpina	_	_	1	26	_	_	_
AF	Lonicera alpigena	29	36	6	66	2	6	1
AF	Valeriana tripteris	1	1	17	37		1	1
-	Sorbus mougeotii	_	_	_	20	1	1	_
AF	Sorbus mougeotin Sorbus aucuparia	12	36	5	57	2	13	- 5
			70					

Differentiation of Fagus forests in SE Europe

Table 1. (Continued).

Table 1. (Continued).								
AF	Adenostyles alpina	5	4	1	27	_	_	_
AF	Phyteuma ovatum	_	_	3	18	_	_	_
	, Vaccinium myrtillus	_	26	4	45	3	11	7
	Valeriana montana	_	_	_	17	1	1	_
AF	Thalictrum aquilegiifolium	2	4	1	22	1	1	_
	Sesleria albicans	_	_	_	13	_	_	_
AF	Polygonatum verticillatum	20	25	_	45	4	14	1
	Polystichum lonchitis	6	9	1	32	2	8	6
AF	Gentiana asclepiadea	21	18	33	52	11	5	1
	Hypericum umbellatum		_	_	11	_	_	_
AF	Laserpitium krapfii	_	_	6	18	1	_	_
	Laburnum alpinum	_	_	5	17	1	1	_
AF	Homogyne sylvestris	4	11	23	33	1		_
AF	Calamagrostis varia	_	9	13	26	2	_	_
	Gymnocarpium dryopteris	4	1	-	17	_	1	_
	Rhododendron hirsutum	-	_	1	12	_	_	_
	Saxifraga cuneifolia		_	_	10	_	_	
	Luzula sylvatica	4	18	1	42	6	25	20
		4			42			20
	Carex ferruginea Rapupculus platapifolius	- 7	_ 5	-	19	- 1	- 2	_
	Ranunculus platanifolius Salix appondiculata			_			2	_
	Salix appendiculata	1	-	—	10	-	-	-
	Saxifraga rotundifolia	12	16	—	37	2	22	8
	Homogyne alpina	1	-	_	9	-	1	-
	Asplenium ruta-muraria	1	1	6	18	1	1	3
	Aster bellidiastrum	—	_	-	8	_	_	_
	Thymus serpyllum	_	-	-	9	1	-	-
	Aquilegia vulgaris	1	-	1	11	1	-	-
AF	Aconitum lycoctonum subsp. vulparia	3	-	3	12	-	_	_
	Calamagrostis arundinacea	1	1	18	26	1	5	10
	Carex brachystachys	_	_	_	7	_	_	_
	Melica nutans	5	1	13	23	7	3	_
AF	Maianthemum bifolium	5	14	10	24	3	-	-
	Larix decidua	_	—	-	6	-	1	_
	Cicerbita alpina	3	5	-	13	1	3	_
	Gymnocarpium robertianum	1	4	3	11	1	-	-
Lowland BF (Tilio tomentosa	e-Fagenion svlvaticae)							
	Carpinus betulus	19	1	15	4	54	3	6
	Quercus petraea	18	_	19	_	33	1	5
	Circaea lutetiana	24	9	_	_	29	10	1
	Festuca drymeja	9	16	3	7	37	19	16
	Rubus hirtus agg.	23	30	18	12	54	42	16
	Tilia cordata	1	1	12	1	16	42	- 10
	Stellaria holostea	3	-	12	3	14	5	_
	Galeopsis tetrahit	3	-	-	э _	14	5 4	-
	Gleopsis tetranit Glechoma hirsuta	з 9	15	-		25	4 5	1
		У	10	- 1	11	25		1
	Viola odorata	-	_	I	_	9	4	_
Montane BF of the central an	d south-eastern part (Doronico columnae-F	agenion moe	esiacae)					
Fm	Lapsana communis	_	-	-	1	2	15	1
Fm	Moehringia trinervia	3	2	1	2	8	26	10
	Melica uniflora	5	2	18	1	22	32	4
	Poa chaixii	_	_	_	1	-	8	_
	Pulmonaria rubra	_	_	_	1	1	9	1
	Helleborus cyclophyllus	_	_	_	_	1	8	_
Fm	Potentilla micrantha	4	1	6	1	7	28	24
Fm	Geum urbanum	1	1	_	3	15	21	5
	Epilobium montanum	8	35	_	18	15	40	20
	Campanula sparsa	_	_	_	_	1	10	5
	Luzula luzulina	_	2	_	1	_	8	_
Fm	Lathyrus laxiflorus	_	_	_	_	7	18	17
	Digitalis viridiflora	_	_	_	_	_	5	_
	Veronica officinalis	_	8	_	4	8	20	10
	. er er neur er neur und		5		r	5	20	
								-

Table 1. (Continued).

Fm Abis borisings	BF of the SE part, und	ler the influence of a Mediterranean climate (Do	ronico orientali	s-Fagenio	n sylvatica	ne)			
Fm Lathyrus algestris -	Fm	Abies borisii-regis	_	_	-	_	-	9	30
Since multicaulis -		Orthilia secunda	_	2	1	16	2	12	35
Mandroga hypopitys 1 - - - - - 1 Fm Luzul forsteri 1 - 1 - 2 12 Species diagnostic for more than one subaliance -	Fm	Lathyrus alpestris	_	_	_	_	-	6	18
Viscum oblum slat. - 1 -		Silene multicaulis	_	_	_	_	_	_	10
Fm Luxulo forstari 1 - 1 - 2 12 Doronicum orientale - - - - 6 Species diagnostic for more than one subaliance - - - 6 32 5 5 AF Cardomine enneaphylos 64 72 18 52 6 33 10 AF Mercurolis perenns 43 1 55 6 83 10 AF Preanothes purpurea 36 104 33 18 322 AF Preanothes purpurea 36 104 33 18 322 AF Preanothes purpurea 36 104 13 16 11 AF Usphane meereum 54 45 16 18 12 12 AF Crisuin morinolis 2 10 13 16 14 11 AF Carex aba - 2 10 11 10		Monotropa hypopitys	1	_	_	_	_	1	12
Doronicum orientale - - - - - - - - - 6 Species diagnostic for more than one suballiance AF Cardarnine emerphyllos 64 22 19 52 5 5 Gallum odoratum 88 72 18 22 02 28 10 AF Mercanolis per emis 59 30 63 54 23 14 AF Mercanolis per emis 52 30 63 18 32 AF Prenantifes pupurea 36 64 33 63 18 32 AF Prenantifes pupurea 36 64 33 63 18 32 AF Daphre mezereum 54 45 68 10 15 7 7 AF Carex olo - 13 18 10 14 31 14 31 Ular species diagnostic for allance Aremonio-Gay 33 14 10 <		Viscum album s.lat.	_	1	_	1	_	_	9
Species diagnostic for more than one suballiance AF Cardomine emergh/lylos 6	Fm	Luzula forsteri	1	_	1	_	2	12	16
AF Cardomine ennecphyllos 64 22 19 52 5 5 Gallum adornatin 43 1 52 6 10 AF Mercunalis perennis 59 30 63 12 26 18 AF Mercunalis perennis 59 30 63 53 26 15 AF Prenanthes purpurea 36 66 33 65 73 32 AF Veronica urticiola 2 31 12 23 33 16 15 AF Veronica urticiola 2 44 58 86 5 3 AF Orgohne mescenum 2 49 29 13 16 15 AF Crave aba - 2 19 18 - - AF Crave aba - 2 19 18 16 11 - 10 11 - 12 10 11 - 12 11 - - 12 11 11 - 12		Doronicum orientale	_	-	-	_	_	6	10
AF Cardamine enneaphyllos 64 22 19 32 5 5 Gallum adorsham 63 72 18 32 62 10 AF Mercunalis perensis 50 30 63 51 23 14 AF Mercunalis perensis 32 81 22 56 8 88 AF Mercunalis perensis 32 81 22 50 75 75 AF Prenantines purpurea 36 66 93 63 15 75 75 AF Veronicu urticitalia 2 44 58 86 75 73 AF Organe mesitabules 2 9 92 138 76 73 AF Carex aba - 2 19 18 76 72 AF Mepatica notiso 33 14 28 7 72 AF Carex aba - 2 19 14 31 71 71 AF Carex aba - 10	Species diagnostic fo	r more than one suballiance							
Galum odoratum B8 72 18 22 60 18 AF Mercurialis perennis 59 30 63 54 23 14 AF Picea ables 32 81 22 55 88 8 AF Picea ables 32 81 22 55 7 7 AF Prenanthes purpurea 36 67 33 63 18 32 AF Prenanthes purpurea 36 67 33 65 7 <td< td=""><td></td><td></td><td>64</td><td>22</td><td>19</td><td>52</td><td>5</td><td>5</td><td>_</td></td<>			64	22	19	52	5	5	_
Hedera helix 43 1 63 6 33 10 AF Mercurialis perensis 59 30 65 56 23 14 AF Mercurialis perensis 59 30 65 56 18 22 14 2 24 57									30
AF Mercunialis perennis 59 30 63 54 23 14 AF Picea ables 32 81 22 56 8 8 Galium rotundifolium 2 81 72 68 15 AF Prenanthes purpureo 36 60 33 63 18 32 AF Daphne mezereum 54 45 68 85 10 15 AF Daphne mezereum 54 45 68 85 10 15 AF Daphne mezereum 54 45 68 85 10 15 AF Hegatica nobilis 9 - 32 35 5 3 AF Hegatica nobilis 9 10 11 18 16 11 Other species diagnostic for alliance Aremonic-Fogion 10 14 10 8 1 - Other species diagnostic for alliance Fagion moesiace Veronica channeedrys 10 11 18 2 10 Other species diagnostic for alliance Fagion moesiace <td></td> <td></td> <td></td> <td></td> <td></td> <td></td> <td></td> <td></td> <td>4</td>									4
AF Prea a bies 32 81 22 56 8 8 Galium rotundifolium 2 45 - 2 6 15 AF Prenonthes purpure 36 60 33 63 18 32 AF Veronica urticiolia 2 31 12 42 5 7 AF Daphen enzereum 54 45 68 50 33 - - AF Carsium erisithales 2 9 32 35 5 33 AF Carex alba - 2 19 18 - - Fm Pao nemoralis 2 33 14 20 10 14 31 Lifum matagon 33 14 10 81 2 1 1 - 12 10 11 1	ΔF								4
Gallum rotundifolium 2 45 2 6 15 AF Prenomthes purpurea 36 69 33 63 18 32 AF Daphne mezreum 54 45 68 68 10 15 AF Daphne mezreum 54 45 68 68 10 15 AF Headica nobilis 9 23 35 5 3 AF Headica nobilis 9 23 35 5 3 AF Carex alba 2 43 35 21 39 14 31 The Poa nemoralis 2 43 35 21 39 14 31 Lillum matrogon 33 14 16 18 2 10 Other species diagnostic for alliance Aremonio-Fagion 10 14 10 8 1 - Cother species diagnostic for alliance Aregio moesiace - - <td></td> <td></td> <td></td> <td></td> <td></td> <td></td> <td></td> <td></td> <td>3</td>									3
AF Prenuntice purpurea 36 69 33 62 18 32 AF Veronica urticiolia 2 31 12 42 5 77 AF Daphre mecereum 54 45 68 58 5 32 AF Cirsium ersithales 2 9 37 - - AF Carex alba - 2 19 18 16 07 AF Carex alba - 2 19 18 16 07 Other species diagnostic for alliance Aremonio-Fagion 33 14 10 8 1 - Ompholodes verna 10 14 10 8 1 - Phyteuma spicatum 14 11 8 15 17 37 Gallum oponine 10 11 3 15 17 37 Gallum oponine crubiense - - 2 10 11 1 10 11 11 10 11 10 11 14 14 14 <td< td=""><td></td><td></td><td></td><td></td><td></td><td></td><td></td><td></td><td>39</td></td<>									39
AF Veronica uriacifolia 2 31 12 82 5 7 AF Daphne mesereum 54 45 68 85 10 15 AF Mepatica nobilis 9 - 37 35 5 3 AF Mepatica nobilis 9 - 37 35 5 3 AF Carex olba - 2 4 3 18 16 47 Other species diagnostic for alliance Aremonic-Gagion 3 14 26 28 7 12 Omphalodes verna 10 14 10 8 1 - 12 Other species diagnostic for alliance Region mesiacae Veronica chamaedrys 10 11 3 15 17 37 Galium aparine 1 1 - - - 2 10 10 Other species with high frequncy Veronica chamaedrys 10 100 100 100 100 100 100 100 100 100 100 100 100 11 <t< td=""><td>۸۲</td><td></td><td></td><td></td><td></td><td></td><td></td><td></td><td>12</td></t<>	۸ ۲								12
AF Daphne mezereum 54 45 68 85 10 15 AF Cirsium erisithales 9 - 37 - - AF Carex alba - 2 19 18 - - Fm Paa nemoralis 2 2 19 18 - - Other species diagnostic for alliance Aremonio-fragion 33 14 26 28 7 12 Other species diagnostic for alliance Aremonio-fragion 33 14 26 28 7 12 Ompholods verna 10 14 11 18 18 2 1 Other species diagnostic for alliance Aremonio-fragion 10 11 18 17 37 Galium aparine 1 1 18 17 37 Galium aparine 10 10 100 100 100 100 Lineriastrum galeobdolon agg. 56 54 31 24 44 46 Mycelis muralis 41 72 24 53 48 74									
AF Cirsium erisithales 2 9 29 37 AF Hepatica nobilis 9 37 35 5 3 Fm Poa nemoralis 2 4 3 18 16 47 Other species diagnostic for alliance Aremonic-Gagion 3 14 26 28 7 12 Omphalodes verna 10 14 10 88 1 - Phyteuma spicatum 14 10 18 1 - Other species diagnostic for alliance Fagion moesiace Veronica charmaedrys 10 11 3 15 17 37 Galum aparine 1 1 - - - 2 10 Other species with high frequncy 100									1
AF Hepatica nobilis 9 - 37 35 5 3 AF Carex alba - 2 19 18 - - Pao nemoralis 2 4 3 18 - - - Other species diagnostic for alliance Aremonio-Fagion 33 34 26 28 7 12 Omphalodes verna 10 14 10 8 1 - - Phyteuma spicatum 14 11 18 15 77 37 Galium aparine 1 1 - 1 10 11 Physospermum cornubiense - - - 2 2 100 Other species with high frequncy 100 12 4 4 4 4 4 4 4 4 15 <td></td> <td>,</td> <td></td> <td></td> <td></td> <td></td> <td></td> <td></td> <td>-</td>		,							-
AF Carex alba - 2 19 18 - - Fm Poa nemoralis 2 4 3 18 16 47 Other species diagnostic for alliance Aremonio-Fagion 3 35 21 39 14 31 Lilium martagon 33 14 26 28 7 12 Omphalodes verna 10 14 10 8 1 - Phyteuma spicatum 14 11 18 18 2 1 Other species diagnostic for alliance Fagion moestace Veronica chamaedrys 10 11 3 15 17 37 Galium aparine 1 1 - - 2 10 11 Phytesopermum comubiense - - - 2 10 10 100 11 24 44 46 47 <									-
Fm Poa nemoralis 2 4 3 18 16 47 Other species diagnostic for alliance Aremonio-Fagion 3 35 21 39 14 31 Ullium martagon 33 14 26 28 7 12 Omphalodes verna 10 14 10 8 1 - Phyteuma spicatum 14 11 18 8 2 1 Other species diagnostic for alliance Fagion moesiacae Veronica chamaedrys 10 11 3 15 17 37 Galium aparine - - - - 2 10 Other species with high frequncy 10 100 100 100 100 100 100 100 100 100 100 100 100 100 100 124 44 46 46 41 72 24 53 54 31 4 28 15 14 34 28 15 <t< td=""><td></td><td>1</td><td></td><td></td><td></td><td></td><td></td><td></td><td>-</td></t<>		1							-
Other species diagnostic for alliance Aremonio-Fagion 33 43 35 21 39 14 31 Lilium mortagon 33 14 26 28 7 12 Ornpholodes verna 10 14 10 8 1 - Phyteuma spicatum 14 11 18 18 2 1 Other species diagnostic for alliance Fagion moesiacae Weronica chanmedrys 10 11 3 15 17 37 Galium aparine - - - - - 2 10 Other species with high frequncy - - - - 2 10 Other species with high frequncy - - - - 2 10 Other species muralis 41 72 24 53 48 71 Acer platanoides 35 14 30 4 28 14 28 15 Pulmonaria officinalis 34 16 40									
Symphytum tuberosum agg. 43 35 21 39 14 31 Lilium martogon 33 14 26 28 7 12 Ompholodes verna 10 14 10 8 1 - Phyteuma spicatum 14 11 18 18 2 1 Other species diagnostic for alliance Fagion moesiacae Veronica chamaedrys 10 11 3 15 17 37 Galium aparine 1 1 - - - 2 10 Other species with high frequncy Fagus sylvatica 100 124 41	Fm	Poa nemoralis	2	4	3	18	16	47	55
Lilium martagon 33 14 26 28 7 12 Omphalades verna 10 14 10 8 1 - Phyteuma spicatum 10 14 11 8 18 2 1 Other species diagnostic for alliance Fagion moesiacae Veronica chamaedrys 10 11 3 15 17 37 Galium apaine 1 1 - 1 - 1 10 11 Physospermum cornubiense 2 10 Other species with high frequecy Fagus sylvatica 100 100 100 100 100 100 100 Lamiastrum galeobdolon agg. 56 54 31 24 44 46 Mycelis muralis 41 72 24 53 48 71 Acer platanoides 35 14 33 4 28 155 Pulmonaria officinalis 34 16 40 11 24 15 Asarum europaeum 32 29 37 14 28 8 Geranium robertianum 30 41 5 21 27 444 Aremonia agrimonoides 29 60 18 42 19 57 Heracleum sphondylum 28 5 14 18 7 4 Pruns avium 25 2 26 3 30 100 Fragaria vesca 25 46 27 38 32 29 Lathyrus vernus 25 16 29 16 25 4 Euonymus latifolius 21 4 8 8 Corrylus avellana 22 8 12 9 4 8 Corrylus avellana 22 8 20 33 30 100 Fragaria vesca 25 46 27 38 32 29 Lathyrus vernus 25 16 29 16 25 4 Euonymus latifolius 21 4 8 9 8 14 Uritica diaca 18 2 - 3 6 13 Doronicum austriacum 16 8 1 8 2 8 Ruscus hypoglossum 16 10 12 3 21 2 Luzula luzuloides 15 10 10 11 22 24 Millum eflusum 15 10 10 11 22 24 Millum eflusum 15 10 10 2 3 21 Acepsona 23 8 32 29 Lathyrus exercu 24 8 10 8 14 Hillum eflusum 15 10 10 2 3 21 2 Luzula luzuloides 15 10 10 11 12 2 24 Millum eflusum 15 10 10 2 3 21 2 Luzula luzuloides 15 10 10 11 12 2 24 Millum eflusum 15 10 10 11 12 3 21	Other species diagno	stic for alliance Aremonio-Fagion						_	_
Omphalodes verna Phyteuma spicatum 10 14 10 8 1 Other species diagnostic for alliance Fagion moesiacae Veronica chamaedrys 10 11 18 15 17 37 Galium aparine 1 1 - 1 10 11 Physospermum cornubiense - - - - 2 10 Other species with high frequncy Fagus sylvatica 100 </td <td></td> <td>Symphytum tuberosum agg.</td> <td>43</td> <td>35</td> <td>21</td> <td>39</td> <td>14</td> <td>31</td> <td>1</td>		Symphytum tuberosum agg.	43	35	21	39	14	31	1
Phyteuma spicatum 14 11 18 18 2 1 Other species diagnostic for alliance Fagion moesiacae Veronica chamaedrys 10 11 3 15 17 37 Galium aparine 1 1 - - 2 10 Other species with high frequncy - - - 2 10 Other species with high frequncy Fagus sylvatica 100		Lilium martagon	33	14	26	28	7	12	4
Other species diagnostic for alliance Fagin moesiacae Veronica chamaedrys 10 11 3 15 17 37 Golium aparine 1 1 - 1 10 111 Physospermum cornubiense - - - - 2 100 Other species with high frequncy Fagus sylvatica 100 11 24 44 46 Mycelis muralis 41 72 24 53 44 15 21 27 44 45 15 16 11 24 15 15 16 21 27 44 44 15 21 27 44 44 15 16 21 27 44 4		Omphalodes verna	10	14	10	8	1	-	-
Veronica chamaedrys Galium aparine physospernum cornubiense 10 11 3 15 17 37 Galium aparine physospernum cornubiense 1 1 - 1 10 11 Physospernum cornubiense - - - 2 10 Other species with high frequncy Fagus sylvatica 100 100 100 100 100 100 Larniastrum galeobdolon agg. 56 54 31 24 44 46 Mycelis muralis 41 72 24 53 48 71 Acer platanoides 35 14 33 4 28 15 Pulmonaria officinalis 34 16 40 11 24 48 Geranium robertianum 30 41 5 21 27 44 Aremolia agrimonoides 29 60 18 42 19 57 Heracleum sphondylium 25 16 29 16 25 4		Phyteuma spicatum	14	11	18	18	2	1	_
Galium aparine 1 1 - 1 10 11 Physospermum cornubiense - - - 10 10 Other species with high frequncy Fagus sylvatica 100 110 11 24 15 15 16 100 11 24 15 15 16 16 18 12 16 18 18 17 44 15 21 27 44 44 46 10 12 30 10	Other species diagno	stic for alliance Fagion moesiacae							
Galium aparine 1 1 - 1 10 11 Physospermum cornubiense - - - 10 10 Other species with high frequncy Fagus sylvatica 100 110 11 24 15 15 16 100 11 24 15 15 16 16 18 12 16 18 18 17 44 15 21 27 44 44 46 10 12 30 10		-	10	11	3	15	17	37	36
Physospermum cornubiense - - - - 2 10 Other species with high frequncy Fagus sylvatica 100 110 11 16 13 11 16 13 11 13 13 100 110 11 12 100 11 <th1< td=""><td></td><td>, Galium aparine</td><td>1</td><td>1</td><td>_</td><td>1</td><td>10</td><td>11</td><td>5</td></th1<>		, Galium aparine	1	1	_	1	10	11	5
Fagus sylvatica 100 100 100 100 100 100 100 Lamiastrum galeobdolon agg. 56 54 31 24 44 46 Mycelis muralis 41 72 24 53 48 71 Acer platanoides 35 14 33 4 28 15 Pulmonaria officinalis 34 16 40 11 24 43 Asarum europaeum 32 29 37 14 28 8 Geranium robertianum 30 41 5 21 27 44 Aremonia agrimonoides 29 60 18 42 19 57 Heracleum sphondylium 28 5 14 18 7 4 Prunus avium 25 2 26 3 30 100 Fragaria vesca 25 16 29 16 25 4 Euonymus latifolius 22 8 12 9 4 8 Ocorylus avellana 21 4		Physospermum cornubiense	_	-	-	-	2	10	7
Fagus sylvatica 100 100 100 100 100 100 Lamiastrum galeobdolon agg. 56 54 31 24 44 46 Mycelis muralis 41 72 24 53 48 71 Acer platanoides 35 14 33 4 28 15 Pulmonaria officinalis 34 16 40 11 24 43 Asarum europaeum 32 29 37 14 28 8 Geranium robertianum 30 41 5 21 27 44 Aremonia agrimonoides 29 60 18 42 19 57 Heracleum sphondylium 28 5 14 18 7 4 Prunus avium 25 2 26 3 30 100 Frogaria vesca 25 16 29 16 25 4 Euonymus latifolius 22 8 12 9 4 8 Corylus avellana 21 4 8 9 </td <td>Other species with hi</td> <td>gh freguncy</td> <td></td> <td></td> <td></td> <td></td> <td></td> <td></td> <td></td>	Other species with hi	gh freguncy							
Lamiastrum galeobdolon agg. 56 54 31 24 44 46 Mycelis muralis 41 72 24 53 48 71 Acer platanoides 35 14 33 4 28 15 Pulmonaria officinalis 34 16 40 11 24 45 Asarum europaeum 32 29 37 14 28 8 Geranium robertianum 30 41 5 21 27 44 Aremonia grimonoides 29 60 18 42 19 57 Heracleum sphondylium 28 5 14 18 7 4 Prunus avium 25 2 26 3 30 10 Fragaria vesca 25 16 29 16 25 4 Euonymus latifolius 22 8 12 9 4 8 Corylus avellana 21 4 8 9 8 14 Urtica dioica 18 2 3 6	e the species man		100	100	100	100	100	100	100
Mycelis muralis 41 72 24 53 48 71 Acer platanoides 35 14 33 4 28 15 Pulmonaria officinalis 34 16 40 11 24 15 Asarum europaeum 32 29 37 14 28 8 Geranium robertianum 30 41 5 21 27 44 Aremonia agrimonoides 29 60 18 42 19 57 Heracleum sphondylium 28 5 14 18 7 4 Prunus avium 25 2 26 3 30 10 Fragaria vesca 25 16 29 16 25 4 Euonymus latifolius 22 8 12 9 4 8 Corylus avellana 22 18 27 9 29 11 Aegopodium podagraria 21 4 8 9 8 14 Urtica dioica 18 2 - 3 6		0 ,							9
Acer platanoides35143342815Pulmonaria officinalis341640112415Asarum europaeum32293714288Geranium robertianum30415212744Aremonia agrimonoides296018421957Heracleum sphondylium285141874Prunus avium2522633010Fragaria vesca254627383229Lathyrus vernus25162916254Euonymus latifolius22812948Corylus avellana21489814Urtica dioica182-3613Doronicum austriacum1681828Ruscus hypoglossum1610123212Luzula luzuloides1510-238Fraxinus excelsior136134144Daphne laureola11163135		· · · · ·							51
Pulmonaria officinalis 34 16 40 11 24 15 Asarum europaeum 32 29 37 14 28 8 Geranium robertianum 30 41 5 21 27 44 Aremonia agrimonoides 29 60 18 42 19 57 Heracleum sphondylium 28 5 14 18 7 4 Prunus avium 25 2 26 3 30 10 Fragaria vesca 25 46 27 38 32 29 Lathyrus vernus 25 16 29 16 25 4 Euonymus latifolius 22 18 27 9 29 11 Aegopodium podagraria 21 4 8 9 8 14 Urtica dioica 18 2 - 3 6 13 Doronicum austriacum 16 10 12 3 21 2 Luzula luzuloides 15 10 - 2 3		,							4
Asarum europaeum 32 29 37 14 28 8 Geranium robertianum 30 41 5 21 27 44 Aremonia agrimonoides 29 60 18 42 19 57 Heracleum sphondylium 28 5 14 18 7 4 Prunus avium 25 2 26 3 30 10 Fragaria vesca 25 46 27 38 32 29 Lathyrus vernus 25 16 29 16 25 4 Euonymus latifolius 22 8 12 9 4 8 Corylus avellana 21 4 8 9 8 14 Urtica dioica 18 2 - 3 6 13 Doronicum austriacum 16 8 1 8 2 24 Milium effusum 15 10 10 11 22 24 Milium effusum 15 10 - 2 3 8 <td></td> <td></td> <td></td> <td></td> <td></td> <td></td> <td></td> <td></td> <td>- 1</td>									- 1
Geranium robertianum 30 41 5 21 27 44 Aremonia agrimonoides 29 60 18 42 19 57 Heracleum sphondylium 28 5 14 18 7 4 Prunus avium 25 2 26 3 30 10 Fragaria vesca 25 46 27 38 32 29 Lathyrus vernus 25 16 29 16 25 4 Euonymus latifolius 22 8 12 9 4 8 Corylus avellana 21 4 8 9 8 14 Urtica dioica 18 2 - 3 6 13 Doronicum austriacum 16 8 1 8 2 8 Ruscus hypoglossum 16 10 12 3 21 2 Luzula luzuloides 15 10 - 2 3 8 Fraxinus excelsior 13 6 13 4 14 4									1
Aremonia agrimonoides 29 60 18 42 19 57 Heracleum sphondylium 28 5 14 18 7 4 Prunus avium 25 2 26 3 30 10 Fragaria vesca 25 46 27 38 32 29 Lathyrus vernus 25 16 29 16 25 4 Euonymus latifolius 22 8 12 9 4 8 Corylus avellana 21 4 8 9 8 14 Urtica dioica 18 2 - 3 6 13 Doronicum austriacum 16 8 1 8 2 8 Ruscus hypoglossum 16 10 12 3 21 2 Luzula luzuloides 15 10 10 11 22 24 Milium effusum 15 10 - 2 3 8 Praxinus excelsior 13 6 13 4 14 4									7
Heracleum sphondylium 28 5 14 18 7 4 Prunus avium 25 2 26 3 30 10 Fragaria vesca 25 46 27 38 32 29 Lathyrus vernus 25 16 29 16 25 4 Euonymus latifolius 22 8 12 9 4 8 Corylus avellana 22 18 27 9 29 11 Aegopodium podagraria 21 4 8 9 8 14 Urtica dioica 18 2 - 3 6 13 Doronicum austriacum 16 8 1 8 2 8 Ruscus hypoglossum 16 10 12 3 21 2 Luzula luzuloides 15 10 10 11 22 24 Milium effusum 15 10 - 2 3 8 Fraxinus excelsior 13 6 13 4 4 4									
Prunus avium 25 2 26 3 30 10 Fragaria vesca 25 46 27 38 32 29 Lathyrus vernus 25 16 29 16 25 4 Euonymus latifolius 22 8 12 9 4 8 Corylus avellana 22 18 27 9 29 11 Aegopodium podagraria 21 4 8 9 8 14 Urtica dioica 18 2 - 3 6 13 Doronicum austriacum 16 8 1 8 2 2 Luzula luzuloides 15 10 10 11 22 24 Milium effusum 15 10 - 2 3 8 Fraxinus excelsior 13 6 13 4 14 4 Daphne laureola 11 16 3 1 3 5		8							30
Fragaria vesca 25 46 27 38 32 29 Lathyrus vernus 25 16 29 16 25 4 Euonymus latifolius 22 8 12 9 4 8 Corylus avellana 22 18 27 9 29 11 Aegopodium podagraria 21 4 8 9 8 14 Urtica dioica 18 2 - 3 6 13 Doronicum austriacum 16 8 1 8 2 8 Ruscus hypoglossum 16 10 12 3 21 2 Luzula luzuloides 15 10 10 11 22 24 Milium effusum 15 10 - 2 3 8 Fraxinus excelsior 13 6 13 4 4 Daphne laureola 11 16 3 1 3 5									8
Lathyrus vernus25162916254Euonymus latifolius22812948Corylus avellana22182792911Aegopodium podagraria21489814Urtica dioica182-3613Doronicum austriacum1681828Ruscus hypoglossum1610123212Luzula luzuloides151010112224Milium effusum1510-238Fraxinus excelsior13613444Daphne laureola11163135									1
Euonymus latifolius 22 8 12 9 4 8 Corylus avellana 22 18 27 9 29 11 Aegopodium podagraria 21 4 8 9 8 14 Urtica dioica 18 2 - 3 6 13 Doronicum austriacum 16 8 1 8 2 8 Ruscus hypoglossum 16 10 12 3 21 2 Luzula luzuloides 15 10 10 11 22 24 Milium effusum 15 10 - 2 3 8 Fraxinus excelsior 13 6 13 4 14 4 Daphne laureola 11 16 3 1 3 5		0							13
Corylus avellana22182792911Aegopodium podagraria21489814Urtica dioica182-3613Doronicum austriacum1681828Ruscus hypoglossum1610123212Luzula luzuloides151010112224Milium effusum1510-238Fraxinus excelsior136134144Daphne laureola11163135									2
Aegopodium podagraria 21 4 8 9 8 14 Urtica dioica 18 2 - 3 6 13 Doronicum austriacum 16 8 1 8 2 8 Ruscus hypoglossum 16 10 12 3 21 2 Luzula luzuloides 15 10 10 11 22 24 Milium effusum 15 10 - 2 3 8 Fraxinus excelsior 13 6 13 4 14 4 Daphne laureola 11 16 3 1 3 5		,							1
Urtica dioica 18 2 - 3 6 13 Doronicum austriacum 16 8 1 8 2 8 Ruscus hypoglossum 16 10 12 3 21 2 Luzula luzuloides 15 10 10 11 22 24 Milium effusum 15 10 - 2 3 8 Fraxinus excelsior 13 6 13 4 14 4 Daphne laureola 11 16 3 1 3 5									3
Doronicum austriacum 16 8 1 8 2 8 Ruscus hypoglossum 16 10 12 3 21 2 Luzula luzuloides 15 10 10 11 22 24 Milium effusum 15 10 - 2 3 8 Fraxinus excelsior 13 6 13 4 14 4 Daphne laureola 11 16 3 1 3 5									-
Ruscus hypoglossum1610123212Luzula luzuloides151010112224Milium effusum1510-238Fraxinus excelsior136134144Daphne laureola11163135									5
Luzula luzuloides1510112224Milium effusum1510-238Fraxinus excelsior136134144Daphne laureola11163135			16	8			2		_
Milium effusum 15 10 - 2 3 8 Fraxinus excelsior 13 6 13 4 14 4 Daphne laureola 11 16 3 1 3 5		Ruscus hypoglossum	16	10	12	3		2	3
Milium effusum 15 10 - 2 3 8 Fraxinus excelsior 13 6 13 4 14 4 Daphne laureola 11 16 3 1 3 5		Luzula luzuloides	15	10	10	11	22	24	23
Daphne laureola 11 16 3 1 3 5			15	10	-	2	3	8	1
Daphne laureola 11 16 3 1 3 5		Fraxinus excelsior		6	13				2
									1
									_
Scilla bifolia 11 1 1 1 - 7									1

AF = alliance Aremonio-Fagion; Fm = alliance Fagion moesiacae; 1 = montane beech forests of Lamio orvalae-Fagenion; 2 = beech-fir forests of Lamio orvalae-Fagenion; 3 = Ostryo-Fagenion; 4 = Saxifrago rotundifoliae-Fagenion; 5 = Tilio tomentosae -Fagenion sylvaticae; 6 = Doronico columnae-Fagenion moesiacae; 7 = Doronico orientalis-Fagenion sylvaticae.

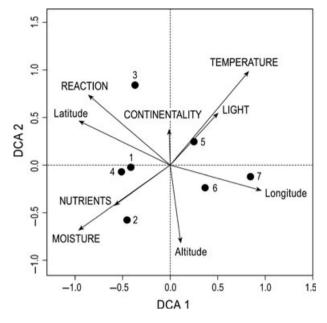


Fig. 4. Detrended correspondence analysis (DCA) of seven relevé clusters, with passively projected explanatory variables. The numbering of the clusters is the same as in Table 1.

according to altitudinal gradient. We therefore consider Axis 1 to be the generally accepted macroecological gradient in the Balkans, which runs along the Dinaric Alps in a NW–SE direction. As expected, the correlation between Axis 1 and altitude is not significant (Table 2), because a wide altitudinal range is characteristic of the study area (Fig. 5) and BF are found along the whole altitudinal gradient in northern and southern regions. The distribution and range of altitudes among clusters is shown in Fig. 5.

The correlation between DCA relevé scores of Axis 1 and 2 and the mean EIV, tested with Kendall's coefficient, showed some significant differentiation along both axes (Table 2). EIV for light and temperature show a significant increase along the geographical gradient toward the SE (Axis 1), while indicators for moisture, reaction and nutrients show a significant decrease. All correlations between Axis 2 and EIV are significant. Altitude and EIV for moisture and nutrients significantly decrease, while indicator values for light, temperature, continentality and reaction significantly increase (Table 2).

Along Axis 1, there is a significant increase in the proportion of chamaephytes, hemicryptophytes and therophytes toward the SE. At the same time, the proportion of geophytes and phanerophytes significantly decreases in the same direction (Table 2) and reflects changed ecological conditions.

We also found correlations between Axis 1 and the proportion of chorotypes differed significantly different. Stenomediterranean, Eurymediterranean, Mediterranean-Montane, Eurasian and Montane S European species show




Fig. 5. Box-whiskers graph presents altitudes and altitudinal range for each cluster individually.

an increasing trend toward the SE, while Boreal species decrease in the same direction. These results confirm our assumptions of geographically or macroecologically based differentiation of BF vegetation.

The highest number of species can be observed in the BF of the N group (Fig. 6), especially in thermophilous BF (Cluster 3 – *Ostryo-Fagenion*) and in altimontane and subalpine BF (Cluster 4 – *Saxifrago-Fagenion*). Species numbers in clusters of the SE group (5, 6, 7) are in general lower. The lowest number of species and BF species is observed in BF of the SE part under the influence of a mediterranean climate (Cluster 7 – *Doronico orientalis-Fagenion sylvaticae*). In general, species richness decreases along the geographical gradient. Comparing Clusters 4, 6 and 7 in Figs 5 and 6, it is obvious that altitude does not affect species richness. Both types of BF thrive at the high altitudes, but Cluster 4 contains the highest number of species and Cluster 7 the lowest.

Since the analysis shows two main groups of BF in the investigated area (Fig. 3), we attempted to determine significant differences between them. We therefore compared the vegetation characteristics of the northern group (alliance *Aremonio-Fagion*) and the southern group (alliance *Fagion moesiacae*). The results of the Mann–Whitney *U*-test in Table 3 show statistically significant differences in the proportions of all life forms between the groups, except for hemicryptophytes and phanerophytes. Table 2 also indicates a higher proportion of geophytes and phanerophytes in the northern group, while other life forms have a higher proportion in forests of the alliance *Fagion moesiacae*.

All EIV are significantly different between the two groups (Table 3). The table shows that BF of the alliance *Fagion moesiacae* thrive in conditions with higher temperatures, lower rainfall and are lower nutrients than stands of the alliance *Aremonio-Fagion*.

ife forms, EIV and chorotypes).	
ude, altitude, l	
, longitu	
(latitude	
variables	
relevé scores and explanatory	
DCA	
s (Kendall-Tau coefficient) between l	
2. Correlation	

Table 2.	Correlations (Ke	Indall-Tau coefficie	ent) between DCA	v relevé scores an	d explanatory var	riables (latitude, l	longitude, altitud	Table 2. Correlations (Kendall-Tau coefficient) between DCA relevé scores and explanatory variables (latitude, longitude, altitude, life forms, EIV and chorotypes)	nd chorotypes).			
Axis	Geogr. fact			Ecological factors	tors							
	Latit.	Longit.	Gradient	Altitude	Light	Temp.	Cont.	Moist.	React.	Nutr.	Axis 1	Axis 2
- 0	-0.554* 0.160*	0.568* 0.077*	0.606* 0.094*	0.067 0.467*	0.142* 0.206*	0.310* 0.494*	-0.06 0.117*	-0.370* -0.303*	-0.416* 0.222*	-0.196* -0.154*	1 0.032	0.032 1
			Life forms	irms								
	٦	z	U	т	IJ	Т						
~	-0.098	0.081	0.230*	0.144*	-0.195*	0.412*					-	0.032
2	0.335*	-0.106*	-0.039	-0.116*	-0.190*	-0.013					0.032	1
						Chorotypes	ypes					
	End	StM	EuM	MeM	EuA	Atl	MSE	Bor	WiS			
-	0.032	0.322*	0.365*	0.320*	0.119*	0.047	0.272*	-0.082*	-0.06		-	0.032
2	-0.208	-0.027	0.153*	-0.033	0.364*	0.069	-0.292*	-0.287*	-0.223*		0.032	1
C = charr MeM = N *Correlati	C = chamaephytes; G = geophytes; MeM = Mediterranean-Montane; EuA *Correlations significant at 0.001 level	C = charmaephytes; G = geophytes; H = hemicryptophytes; N = nanophanerophytes; P = phanerophytes; T = therophytes; End. = MeM = Mediterranean-Montane; EuA = Eurasian; Atl. = Atlantic; MSE = Montane S European; Bor = boreal; WiS = widespread species. *Correlations significant at 0.001 level.	hemicryptophyte rasian; Atl. = Atl	s; N = nanophar antic; MSE = Mor	nerophytes; P = ntane S European	phanerophytes; ; Bor = boreal; V	T = therophyte ViS = widesprea	is; End. = Endem d species.	ic; StM = Stenor	N = nanophanerophytes; P = phanerophytes; T = therophytes; End. = Endemic; StM = Stenomediterranean; EuM = Eurymediterranean; tic; MSE = Montane S European; Bor = boreal; WiS = widespread species.	uM = Eurymedit	erranean;

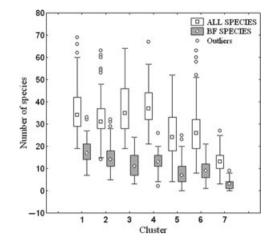


Fig. 6. Box-whiskers graph presents the average number of species and average number of BF species defined in individual clusters. Beech forest species were defined according to Willner et al. (2009).

In terms of the proportion of chorotypes in the species composition of the two groups, there are significantly increased numbers of endemic, Stenomediterranean, Eurymediterranean, Eurasian, Atlantic, Montane S European and widespread species in the BF of alliance Fagion moesiacae.

All of those indices highlight not only the different ecological factors in each of the two groups but also a different structure of species traits composition.

Discussion

The first level of division in the dendrogram (Fig. 3) revealed the main geographic division and reflects the geographic differentiation of BF in SE Europe. The northern group (including Clusters 1-4) was classified into the alliance Aremonio-Fagion and the second, the southern group (including Clusters 5-7), into the alliance Fagion moesiacae. In the nomenclature revision of Illyrian BF of Slovenia, Croatia, SW Hungary, S Austria and NE Italy, Marinček et al. (1992) differentiated four suballiances within the Aremonio-Fagion alliance. Our analysis revealed three of them in our study: Cluster 1 as mesophilous Lamio orvalae-Fagenion, Cluster 2, which incorporates mostly firbeech forests, according to Marinček et al. (1992) is also classified into the Lamio orvalae-Fagenion suballiance, Cluster 3 as thermophilous Ostryo-Fagenion, while Cluster 4 was altimontane Saxifrago rotundifoliae-Fagenion. Cluster 4 includes not only altimontane to subalpine BF but also lower montane ones (e.g. Arunco-Fagetum). This is confirmation of Willner (2002), who pointed out the close floristic relationship between Arunco-Fagetum and Anemono trifoliae-Fagetum.

Table 3. Mann–Whitney *U*-test of differences in life forms, indicator values and chorotypes between the northern group (AF: alliance *Aremonio-Fagion*) and southern group (Fm: alliance *Fagion moesiacae*) of BF vegetation types.

Variable	Ζ	P-level	Valid N AF	Valid N Fm
% C	-7.9606	0.0000*	324	526
% G	5.8837	0.0000*	368	611
% H	-1.7326	0.0832	367	622
% N	-3.8153	0.0001*	318	385
% P	1.6052	0.1084	369	628
% Т	-10.7364	0.0000*	132	311
Altitude	-1.3653	0.1722	369	628
Light	-4.3717	0.0000*	369	628
Temperature	-11.8139	0.0000*	369	628
Continentality	4.1931	0.0000*	369	628
Moisture	12.8679	0.0000*	369	628
Soil reaction	14.4035	0.0000*	369	628
Nutrients	4.4918	0.0000*	369	628
End.	-4.6764	0.0000*	37	28
StM	-10.0349	0.0000*	170	264
EuM	-8.4353	0.0000*	180	335
MeM	-2.7316	0.0063	321	250
EuA	-5.4226	0.0000*	369	628
Atl	-5.211	0.0000*	84	80
MSE	3.8103	0.0001*	345	409
Bor	2.65	0.008	368	597
Wis	-8.8218	0.0000*	293	465

End.= Endemic; StM = Stenomediterranean; EuM = Eurymediterranean; MeM = Mediterranean-Montane; EuA = Eurasian; Atl. = Atlantic; MSE = Montane south European; Bor = Boreal; WiS = widespread species. *Significant at P < 0.001.

The suballiance *Epimedio-Fagenion*, which is not clearly separated, is found in Cluster 3. The similarity between *Ostryo-Fagenion* and *Epimedio-Fagenion* was already emphasized by Willner (2002), but these two suballiances are ecologically different, since *Ostryo-Fagenion* appears on steep southern slopes over shallow rendzinas and *Epimedio-Fagenion* in lowlands on deeper soils. They have many common thermophilous species. Their exact syntaxonomical position therefore needs further research.

The southern group of BF includes Clusters 5–7. BF of Cluster 5 thrive in the marginal regions of BF in the investigated area (Fig. 1) but over a wide geographical range. These marginal regions extend from Austria to the Black Sea region, and it is usually difficult to classify such communities on the edge of an area of distribution. In sub-optimal conditions, species of BF become weak competitors and gradually disappear. These are common features of such lowland BF types (Cluster 5). Possible reasons for a different species composition in Cluster 5 in relation to other beech forest vegetation types are also:

• sub-optimal growing conditions (lower precipitation and higher temperature),

- growing in solitary montane islands of the sub-Pannonian region, mostly surrounded by *Quercus* and *Carpinus* forest types,
- the longest distance from the nearest glacial refuge area (Magri et al. 2006; Willner et al. 2009) and possible delayed post-glacial dispersal of European BF understorey species. In the opinion of Magri et al. (2006), the post-glacial expansion of *Fagus* appears to have been limited by large plains with a continental climate and by important river valleys, such as the Hungarian plain and the lower Danube valley, while Willner et al. (2009) observed the highest species richness in areas close to potential glacial refuge areas,
- all of the above.

A difficulty that occurs in the classification of vegetation in Cluster 5 is that many species appear that are also characteristic of *Quercus* and *Carpinus* forests (Marinček & Čarni 2000) and, in the SE part, species of *Quercion frainetto* (Čarni et al. 2009; Kavgaci et al. 2010; Lyubenova et al. 2011). There are actually three possibilities for solving this situation:

- 1. Split Cluster 5 arbitrarily into a northern and southern part and include each part into the alliances of those areas; northern lowland BF (including those from Bosnia and Herzegovina, Croatia and SE Slovenia) to alliance *Aremonio-Fagion*, and those from Serbia and Bulgaria lowland to alliance *Fagion moesiacae*. This division is geographically founded. It results from a lack of beech forest species and presence of lowland and thermophilous species that unify all BF from E Slovenia to the Black Sea region into one group.
- 2. Include them in the species-poor C European *Fagion sylvaticae* alliance,
- 3. Describe a new (sub)alliance of the marginal communities, extending from the Black Sea region to outcrops of the S Alps.

An aspiration for a new suballiance, which would comprise BF and beech–fir forests from the Pannonian region in Croatia, already appeared when Vukelić & Baričević (2007), while investigating beech–fir forests, pointed out the need for a new suballiance into which these forests would fit. They merely proposed a potential name, *Festuco drymeiae-Fagenion sylvaticae*, which could be classified into the alliance *Aremonio-Fagion*.

In terms of our investigations, BF of the alliance *Fagion moesiacae* unexpectedly also extend over the whole SW edge of the Pannonian plain (Fig. 1). This finding is in agreement with Rivas-Martínez et al. (2011), who designated the border between the oceanic and continental bioclimate in the Balkan Peninsula. This confirms that optimal ecological conditions for BF are linked to an oceanic bioclimate. In any case, the alliance comprises three clusters, which represent the following groups of forests:

- 1 Lowland BF (Cluster 5), comprising beech forest communities from the lowest altitudes, mainly occurring on the sub-Pannonian plain from SE Slovenia to the N and E Bulgaria. In relation to the aforementioned three possible solutions for these forests, we suggest a new suballiance *Tilio tomentosae-Fagenion sylvaticae* (typified in Appendix S1) for such lowland forests.
- 2 Montane BF of the continental part of the C Balkans (Cluster 6), which have been traditionally treated as the suballiance *Doronico columnae-Fagenion moesiacae*. Such BF, mainly from SE Serbia, the Republic of Macedonia and N Greece and high altitudes southward to E-C Greece, were already classified in the same suballiance (Dzwonko & Loster 2000; Bergmeier & Dimopoulos 2001).
- 3 Montane BF influenced by a mediterranean climate (Cluster 7), included in the suballiance *Doronico orientalis-Fagenion sylvaticae*. BF of N and C Greece were already classified by Dzwonko & Loster (2000) and Bergmeier & Dimopoulos (2001) into the suballiance *Doronico orientalis-Fagenion moesiacae* (invalid name – see Appendix 1).

The syntaxonomic classification of these three southern suballiances on the level of higher rank syntaxa has not yet been unified. The separation of suballiances *Doronico columnae-Fagenion moesiacae* and *Doronico orientalis-Fagenion sylvaticae* was based on the altitudinally and the strongly geographically distinct groups of diagnostic species. Dzwonko & Loster (2000) placed them as separate suballiances of *Aremonio-Fagion*, while Bergmeier & Dimopoulos (2001) and Tzonev et al. (2006) classified them into *Fagion sylvaticae*. The reason is probably a lack of comparable data from the intermediate area between the SE part of the researched area and C European *Fagion sylvaticae* forests.

These forests were classified to different alliances, as already proposed in the past but not validly described, according to ICPN, by Quézel (1967), Dafis (1973) and Horvat et al. (1974). Because we are taking a larger area into consideration, we suggest that both of them, together with suballiance *Tilio tomentosae-Fagenion sylvaticae*, should be classified into the alliance *Fagion moesiacae*, although Cluster 7 is rather isolated from the rest of the data set and indicates a somewhat unique floristic composition.

According to our results, the number of species significantly decreases towards the southeast and BF of that area are relatively species-poor, especially those belonging to *Doronico orientalis-Fagenion sylvaticae*, mainly located in NE Greece, on the edge of the alliance area. The area's centre lies in SW Serbia and in W and C Bulgaria (Fig. 1). It is therefore hard to find appropriate diagnostic and differential species for the alliance.

At the same time, the question is raised of the low number of species, including BF species (Willner et al. 2009), in that region. It is clear from Fig. 6, which shows the average number of species in different clusters, that the highest number can be found in the group of clusters belonging to Aremonio-Fagion and the lowest number of species in both cases can be found in Clusters 5 and 7. There are various reasons for the lower number of species in the SE part of the investigated area. One possible reason is that BF form the timber line in the SE (Dzwonko & Loster 2000; Bergmeier & Dimopoulos 2001), in contrast to the NW part of the researched area (SE Alps, Dinarids), where the timber line consists almost entirely of coniferous forests (Pinus mugo, Larix decidua, Picea abies). There are therefore no other forest communities above them in the SE and the rare species exchange is restricted to grassland communities above and to forests in contact with lower belts. The species pool is consequently limited.

Another reason could be the acidophilous character of the substrate in the southern part (Tsiripidis et al. 2007). Ewald (2003b) claims that the pool of C European flora consists of a majority of vascular plant taxa that are restricted to very base-rich and calcareous soils and offers the hypothesis that Pleistocene range contractions caused the extinction of more acidophilous than calciphilous species, because acid soils were much rarer when refugial areas were at their minimum. Willner et al. (2009) also found that acidic BF contributed little to the number of beech forest species and that soil type diversity is a weak predictor of the number of beech forest species. They found distance to the nearest potential refuge area to be the strongest predictor of beech forest species richness. On the basis of our analysis, we found forests of Cluster 6 had the highest species richness in the SE part of the region (Fig. 6). On the basis of their and our own findings, we can corroborate one of the potential refuge areas in SW Bulgaria, proposed by Magri et al. (2006).

Syntaxonomy should reflect the main factors that cause the differentiation of vegetation types. Regionally defined units reflect macroclimatic patterns, while locally defined vegetation units usually reflect patterns connected with local ecological factors, such as soil properties or altitude (Knollová & Chytrý 2004). We found the influence of different climatic types in the Balkan Peninsula were very important for distinguishing these two forest types (alliances).

Our study also confirmed ecological factors as the basis for the second level of division (Fig. 3), which reflect regionally defined units. We found that soil reaction was an insignificant factor for differentiation, which is in agreement with Di Pietro (2009), who claimed that the role of soil pH, which serves to distinguish basiphilous BF (*Fagion* s. l., *Fagetalia*) and acidophillous BF (*Luzulo-Fagion*, *Querce*- *talia robori-petraeae*), appears not to be applicable to the Apennines.

The question of the prevailing impact of ecological as opposed to macroecological and phytogeographical gradients on vegetation, and vice versa, arises in many studies (Willner 2002; Tzonev et al. 2006; Tsiripidis et al. 2007). Unfortunately, these studies were done on the northern and southern edges of the distribution area and did not comprise the whole diversity of Balkan BF. A quick glance at the vegetation units distinguished in the past, at separate local levels, shows the delimitation of vegetation on the basis of various criteria. Marinček et al. (1992) classified BF based on ecological conditions within the framework of the geographically distinguished Aremonio-Fagion alliance. Tzonev et al. (2006) established that Bulgarian F. sylvatica communities do not show any distinct pattern of geographical differentiation but follow edaphic and local topoclimatic gradients. The reason for such results is the relatively small investigation area. Strong phytogeographical differentiation along a N-S gradient is suggested for BF in S Serbia, Macedonia and N and C Greece (Dzwonko et al. 1999; Dzwonko & Loster 2000). This is in accordance with the results of our study, although Dzwonko & Loster (2000) neglected refugia in the S Balkans and classified all BF communities (except acidophilous BF) into the alliance Aremonio-Fagion.

Together with a significantly increased proportion of life forms (chamaephytes, therophytes) and chorotypes (above all Stenomediterranean, Eurymediterranean, Mediterranean-Montane species) toward the SE, the results show that beech forest communities are differentiated on the basis of (phyto)geographical and macroclimatic conditions, while ecological factors have a stronger influence on vegetation on a smaller scale. There is not only narrower altitudinal distribution of BF in the SE part of the research area, but also structural, functional and geo-elemental changes of BF as a result of changed macroclimatic factors and their development in the post-glacial period.

Conclusions

Our investigation confirmed the division of BF into two alliances in the region (Rodwell et al. 2002). Classification to lower units and the status of some forests, especially lowland BF on the edge of the area, extending from the Pannonian lowland (mainly Croatia and Serbia) to NE Bulgaria, is not very clear and needs further investigation. The findings of Tsiripidis et al. (2007) that the S Balkan Peninsula is a place in which views and hypotheses on the role of ecological and geographical factors in the differentiation of beech forest vegetation are partly complementary and partly contradictory, can be generalized for the whole of SE Europe.

Acknowledgements

We would like to express our thanks to the many people who kindly helped us to compose the database and for their comments, in particular Lojze Marinček (Ljubljana), Željko Škvorc (Zagreb), Sulejman Redžić (Sarajevo), Jugoslav Brujić (Banja Luka), Marijana Novaković and Marko Perović (Belgrade), Rosen Tzonev (Sofia) and Vlado Matevski (Skopje). Thanks are also due to Jean-Paul Theurillat (Champex-Lac) for advice concerning syntaxonomy. Wolfgang Willner and an anonymous referee contributed with many constructive comments on the manuscript. Martin Cregeen improved the English. The authors acknowledge financial support from the state budget through the Slovenian Research Agency (Projects No. L1-9737 and P1-0236).

References

- Bergmeier, E. 1990. Wälder und Gebüsche des Niederen Olymp (Káto Olimbos, NO-Thessalien). Ein Beitrag zur systematischen und orographischen Vegetationsgliederung Griechenlands. *Phytocoenologia* 18: 161–342.
- Bergmeier, E. & Dimopoulos, P. 2001. Fagus sylvatica forest vegetation in Greece: syntaxonomy and gradient analysis. Journal of Vegetation Science 12: 109–126.
- Bergmeier, E. & Dimopoulos, P. 2008. Identifying plant communities of thermophilous deciduous forest in Greece: species composition, distribution, ecology and syntaxonomy. *Plant Biosystems* 142: 228–254.
- Blečić, V. & Lakušić, R. 1970. Der Urwald Biogradska Gora in Gebirge Bjelasica in Montenegro. Akad. Nauka Umjet. Bosne Herceg, Poseb. Izd. 15: 131–139 + 4 tab.
- Bohn, U., Neuhäusl, R., Gollub, G., Hettwer, C., Neuhäuslová, Z., Raus, T.H., Schlüter, H. & Weber, H. 2004. Karte der natürlichen vegetation Europas/map of the natural vegetation of Europe. Maßstab/Scale 1: 2.500.000. Münster, DE.
- Braun-Blanquet, J. 1964. *Pflanzensoziologie*. *Grundzüge der Vegetationskunde*, 3rd edn. Springer, Berlin, DE.
- Bruelheide, H. 2000. A new measure of fidelity and its application to defining species groups. *Journal of Vegetation Science* 11: 167–178.
- Brus, R. 2010. Growing evidence for the existence of glacial refugia of European beech (*Fagus sylvatica* L.) in the southeastern Alps and north-western Dinaric Alps. *Periodicum Biologorum* 112: 239–246.
- Čarni, A., Košir, P., Karadžić, B., Matevski, V., Redžić, S. & Škvorc, Ž. 2009. Thermophilous deciduous forests in Southeastern Europe. *Plant Biosystems* 143: 1–13.
- Chytrý, M., Tichý, L., Holt, J. & Botta-Dukát, Z. 2002. Determination of diagnostic species with statistical fidelity measures. *Journal of Vegetation Science* 13: 79–90.
- Čurović, M., Stešević, D., Medarević, M., Cvjetićanin, R., Pantić, D. & Spalević, V. 2011. Ecological and structural characteris-

tics of monodominant montane beech forests in the national park Biogradska Gora, Montenegro. *Archives of Biological Sciences* 63: 429–440.

- Cvjetićanin, R. 2003. Fitocenoze bukve u Srbiji. *Šumarstvo* 55: 107–112 (In Serbian).
- Cvjetićanin, R. & Novaković, M. 2004. Fitocenološka pripadnost bukovih šuma u istraživanim sastojinama na Ozrenu-Sokobanja. *Šumarstvo* 65: 97–104.
- Czeczott, H. 1933. A study on the variability of the leaves of beeches: *F. orientalis* Lipsky, *F. sylvatica* L. and intermediate forms. Part I.. *Rocznik Dendrologiczny* 5: 45–121.
- Dafis, S. 1973. Taxonómisis tís dasikís vlastíseos tis Elládos. (Gliederung der Waldwegetation Griechenlands.). Epist. Epet. Geopon. Dasol. Schol. Arist. Paneptist. Thessalonikís 15: 75–88.
- Denk, T. 1999. The taxonomy of *Fagus* in western Eurasia, 1: *Fagus sylvatica* subsp. *orientalis* (= *F. orientalis*). 2: *Fagus sylvatica* subsp. *sylvatica*. *Feddes Repertorium* 110: 177–200, 381–412.
- Di Pietro, R. 2009. Observations on the beech woodlands of the Apennines (peninsular Italy): an intricate biogeographical and syntaxonomical issue. *Lazaroa* 30: 89–97.
- Dierschke, H. 1990. Species-rich beech woods in mesic habitats in central and Western Europe: a regional classification into suballiances. *Vegetatio* 87: 1–10.
- Dierschke, H. & Bohn, U. 2004. Eutraphente Rotbuchenwälder in Europe. *Tuexenia* 24: 19–56.
- Dzwonko, Z. & Loster, S. 2000. Syntaxonomy and phytogeographical differentiation of the *Fagus* woods in the Soutwest Balkan Peninsula. *Journal of Vegetation Science* 11: 667–678.
- Dzwonko, Z., Loster, S., Dubiel, E. & Drenkovski, R. 1999. Syntaxonomic analysis of beechwoods in Macedonia (former Republic of Yugoslavia). *Phytocoenologia* 29: 153–175.
- Ellenberg, H. 1996. *Vegetation Mitteleuropas mit den Alpen.* 5. Aufl. Ulmer, Stuttgart, DE.
- Ewald, J. 2003a. The sensivity of Ellenberg indicator values to the completeness of vegetation relevés. *Basic and Applied Ecology* 4: 507–513.
- Ewald, J. 2003b. The calcareous riddle: why are there so many calciphilous species in the Central European flora? *Folia Geobotanica* 38: 357–366.
- Fukarek, P. 1969. Prilog poznavanju biljnosocioloških odnosa šuma i šibljaka nacionalnog parka Sutjeska. ANU BiH, special edition XI. Odjeljenje prirodnih i matematičkih nauka 3: 189–291.
- Gömöry, D. & Paule, L. 2010. Reticulate evolution patterns in western-Eurasian beeches. *Botanica Helvetica* 120: 63–74.
- Gömöry, D., Paule, L., Brus, R., Zhelev, P., Tomović, Z. & Gračan, J. 1999. Genetic differentiation and phylogeny of beech on the Balkan peninsula. *Journal of Evolutionary Biology* 12: 746–754.
- Hennekens, S.M. & Schamineé, J.H.J. 2001. TURBOVEG, a comprehensive database management system for vegetation data. *Journal of Vegetation Science* 12: 589–591.
- Horvat, I. 1938. Biljnosociološka istraživanja šuma u Hrvatskoj. *Glasnik za šumske pokuse* 6: 127–279.
- Horvat, I. 1950. Šumske zajednice Jugoslavije (Les associations forestieres en Yugoslavie). Inštitut za šumarska istraživanja: p. 73.

- Horvat, I., Glavač, V. & Ellenberg, H. 1974. Vegetation Südosteuropas. Geobotanica selecta 4, G. Fischer, Stuttgart, DE. p. 767.
- Jordanov, D. (ed.). 1963–1979. Flora Republicae Popularis Bulgaricae. In Aedibus Academiae Scientiarum Bulgaricae, Serdicae (In Bulgarian).
- Josifović, M., (ed.). 1970–1977. *Flora SR Srbije. I–IX*. Srpska Akademija Nauka i Umetnosti, Beograd (In Serbian).
- Jovanović, B., Lakušić, R., Rizovski, R., Trinajstić, I. & Zupančič, M. 1986. Prodromus phytocoenosum Jugoslaviae ad mappam vegetationis M 1: 200 000. Naučno veće vegetacijske karte Jugoslavije, Bribir-Ilok. p. 46.
- Kavgaci, A., Čarni, A., Tecimen, H.B. & Ozalp, G. 2010. Diversity and ecological differentiation of oak forests in NW Thrace (Turkey). Archives of Biological Sciences 62: 705–718.
- Knollová, I. & Chytrý, M. 2004. Oak-hornbeam forests of the Czech Republic: geographical and ecological approaches to vegetation classification. *Preslia* 76: 291–311.
- Košir, P., Čarni, A. & Di Pietro, R. 2008. Classification and phytogeographical differentiation of broad-leaved ravine forests in southeastern Europe. *Journal of Vegetation Science* 19: 331–342.
- Lyubenova, M., Tzonev, R. & Pachedjieva, K. 2011. Syntaxonomy of *Quercetea pubescentis* (Oberd. 1948) Doing Kraft, 1955 in Bulgaria. *Comptes rendus de l'Académie bulgare des Sciences* 64: 565–580.
- Magri, D., Vendramin, G.G., Comps, B., Dupanloup, I., Geburek, T., Gomory, D., Latalowa, M., Litt, T., Paule, L., Roure, J.M., Tantau, I., van der Knaap, W.O., Petit, R.J. & de Beaulieu, J. L. 2006. A new scenario for the Quaternary history of European beech populations: palaeobotanical evidence and genetic consequences. *New Phytologist* 171: 199–221.
- Marinček, L. & Čarni, A. 2000. Die Unterverbände der Hainbuchenwälder des Verbandes *Erythronio-Carpinion betuli* (Horvat 1938) Marinček in Wallnöfer, Mucina et Grass 1993. *Scopolia* 45: 1–20.
- Marinček, L., Mucina, L., Zupančič, M., Poldini, L., Dakskobler, I. & Accetto, M. ("1992" [recte 1993]). Nomenklatorische Revision der illyrischen Buchenwälder. *Studia Geobotanica* 12: 121–135.
- Pignatti, S., Menegoni, P. & Pietrosanti, S. 2005. Bioindicazione attraverso le piante vascolari. Valori di indicazione secondo Ellenberg (Ziegerwerte) per le specie della Flora d'Italia. *Braun-Blanquetia* 39: 1–97.
- Quézel, P. 1967. A propos de quelques hêtraies de Macédoine grecque. *Bulletin de la Société Botanique de France* 114: 200–210.
- Raunkiaer, C. 1934. *The life forms of plants and statistical geography*. Claredon, Oxford, UK.
- Redžić, S. 2007. Syntaxonomic diversity as an indicator of ecology diversity – case study Vranica Mts in the Central Bosna. *Biologia* 62: 173–184.
- Redžić, S. & Barudanović, S. 2010. The pattern of diversity of forest vegetation of the Crvanj Mountain in the Herzegovina (West Balkan Peninsula). *Šumarski list* 5–6: 261–274.
- Rexhepi, F. 2007. The vegetation of Kosovo. University of Prishtina, Faculty of Natural Sciences, Prishtinë, p. 137.

- Rivas-Martínez, S., Rivas Sáenz, S. & Penas, A. 2011. Worldwide bioclimatic classification system. *Global Botany* 1: 1–634 + 4 maps.
- Rodwell, J.S., Schaminée, J.H.J., Mucina, L., Pignatti, S., Dring, J. & Moss., D. 2002. *The diversity of European Vegetation. An overview of phytosociological alliances and their relationship to EUNIS habitats.* Wageningen, NL, Report EC-LNV 2002/054: p. 168.
- Šilc, U. & Čarni, A. 2012. Conspectus of vegetation syntaxa in Slovenia. *Hacquetia* 11 (in press). DOI: 10.2478/v10028-012-0006-1.
- Šilc, U., Vrbničanin, S., Božić, D., Čarni, A. & Dajić Stevanović, Z. 2009. Weed vegetation in the north-western Balkans: diversity and species composition. *Weed Research* 49: 602–612.
- Soó, R. 1963. Bulgarische Pflanzengesellschaften II. Annales Universitatis Scientarium Budapestinensis. *Section Biology* 6: 175–186.
- Soó, R. 1964. Die regionalen *Fagion*-Verbände und Gesellschaften Südosteuropas. *Acta Agronomica Academiae Scientiarum Hungaricae* 1: 1–104.
- Stefanović, V. 1986. Fitocenologija sa pregledom šumskih fitocenoza Jugoslavije, IGRO Svjetlost, OOUR Zavoda za udžbenike Sarajevo, p. 269 (In Serbian).
- Tichý, L. 2002. JUICE, software for vegetation classification. Journal of Vegetation Science 13: 451–453.
- Tichý, L. & Chytrý, M. 2006. Statistical determination of diagnostic species for site groups of unequal size. *Journal of Vegetation Science* 17: 809–818.
- Török, K., Podani, J. & Borhidi, A. 1989. Numerical revision of the *Fagion illyricum* alliance. *Vegetatio* 81: 169–180.
- Trinajstić, I. 2008. Biljne *zajednice Republike Hrvatske*. Plant communities of Croatia. Akademija šumarskih znanosti, Zagreb, p. 179 (In Croatian).

- Tsiripidis, I., Bergmeier, E. & Dimopoulos, P. 2007. Geographical and ecological differentiation in Greek *Fagus* forest vegetation. *Journal of Vegetation Science* 18: 743–750.
- Tutin, T.G., Heywood, V.H., Burges, N.A., Moore, D.M., Valentine, D.H., Walters, S.M. & Webb, D.A. (eds.) 1964–1993. *Flora Europaea*, Vols 2–5 and Vol. 1, 2nd edn. Cambridge University Press, Cambridge, UK.
- Tzonev, R., Dimitrov, M., Chytrý, M., Roussakova, V., Dimova, D., Gussev, C., Pavlov, D., Vulchev, V., Vitkova, A., Gogoushev, G., Nikolov, I., Borisova, D. & Ganeva, A. 2006. Beech forest communities in Bulgaria. *Phytocoenologia* 36: 247–279.
- Vukelić, J. & Baričević, D. 2002. Novije fitocenološke spoznaje o bukovim šumama u Hrvatskoj. Recent phytocoenological perceptions of beech forests in Croatia. *Šumarski list* 9–10: 439–457.
- Vukelić, J. & Baričević, D. 2007. Nomenklaturno-sintaksonomsko odreenje panonskih bukovo-jelovih šuma (*Abieti-Fagetum "pannonicum"*) u Hrvatskoj. Nomenclaturalsyntaxonomic determination of pannonian beech-fir forests (Abieti-Fagetum "pannonicum") in Croatia. Šumarski list 9–10: 407–429 (In Croatian).
- Weber, H.E., Moravec, J. & Theurillat, J.-P. 2000. International code of phytosociological nomenclature. 3rd edition. *Journal of Vegetation Science* 11: 739–768.
- Willner, W. 2002. Syntaxonomische Revision der südmitteleuropäischen Buchenwälder. *Phytocoenologia* 32: 337–453.
- Willner, W., Di Pietro, R. & Bergmeier, E. 2009. Phytogeographical evidence for post-glacial dispersal limitation of European beech forest species. *Ecography* 32: 1011–1018.

Appendix 1: Nomenclature of Fagus sylvatica forest syntaxa in Southeast Europe

Querco-Fagetea Braun-Blanquet et Vlieger in Vlieger 1937

Fagetalia sylvaticae Walas 1933

Aremonio-Fagion Török, Podani et Borhidi ex Marinček, Mucina, Zupančič, Poldini, Dakskobler et Accetto 1993

Lamio orvalae-Fagenion Borhidi ex Marinček, Mucina, Zupančič, Poldini, Dakskobler et Accetto 1993 *Saxifrago-Fagenion* Marinček, Mucina, Zupančič, Poldini, Dakskobler et Accetto 1993

Ostryo-Fagenion Borhidi ex Soó 1964 (incl. Epimedio-Fagenion Marinček et al. 1993)

Fagion moesiacae Blečić et Lakušić 1970

(Syn.: *Fagion moesiacum Fukarek* 1969 nom. inval. [art. 2b], *Fagion moesiacum* Horvat, Glavać et Ellenberg 1974 nom. illeg. [art. 34], *Fagion moesiacae* Török, Podani et Borhidi 1989 nom. illeg. [art 31], *Doronico orientalis-Fagion moesiacae* Dierschke 1998 nom. inval. [art. 2b], Doronico columnae-Fagion moesiacae (Dzwonko, Loster, Dubiel et Drenkovski 1999) Dierschke 2004 [syntax. syn.])

Doronico orientalis-Fagenion sylvaticae Marinšek, Čarni et Šilc suball. nov.

(Syn.: Doronico orientalis-Fagenion moesiacae Raus 1977 nom. inval. [art. 1],

Doronico orientalis-Fagenion moesiacae Raus 1980 nom. inval. [art. 2b], Doronico orientalis-Fagenion moesiacae Raus ex Raus 1980 nom. inval. [art. 2b], Doronico orientalis-Fagenion moesiacae Raus ex Bergmeier 1990 nom. inval. [art. 5], Doronico orientalis-Fagenion moesiacae Raus ex Bergmeier et Dimopoulos 2001 nom. inval. [art. 3f])

Doronico columnae-Fagenion moesiacae Dzwonko, Loster, Dubiel et Drenkovski 1999 *Tilio tomentosae-Fagenion sylvaticae* Marinšek, Čarni et Šilc suball. nov.

New syntaxa and lectotypifications

Fagion moesiacae Blečić et Lakušić 1970:

Lectotypus hoc loco: *Elymo-Fagetum moesiacae* Blečić et Lakušić 1970 (Nomenclatural type, lectotypus: relevé no. 2, table 4 in Blečič et Lakušić (1970))

Doronico orientalis-Fagenion sylvaticae Raus ex Marinšek, Čarni et Šilc suball. nov. hoc loco:

Nomenclature type -- holotypus: Lathyro alpestris-Fagetum sylvaticae Bergmeier 1990

Diagnostic species: Abies borisii-regis, Lathyrus alpestris, Luzula forsterii, Silene multicaulis, Monotropa hypopitys, Doronicum orientale.

Ecological circumstances: thermophilous beech forests of continental part of the southern Balkan, nder the influence of the Mediterranean climate.

Tilio tomentosae-Fagenion sylvaticae Marinšek, Čarni et Šilc suball. nov. hoc loco:

Nomenclature type –holotypus: *Tilio tomentosae-Fagetum sylvaticae* Tzonev, Dimitrov, Chytrý, Roussakova, Dimova, Gussev, Pavlov, Vulchev, Vitkova, Gogoushev, Nikolov, Borisova et Ganeva 2006.

Diagnostic species: Tilia cordata, Glechoma hirsuta and Tilia tomentosa*.

*taxon *Tilia tomentosa* has phi-value 17.5 but its geographical distribution corresponds to the areal of the suballiance. Therefore we decided to select it as a diagnostic species. Ecological circumstances: lowland thermophilous beech forests under continental climate.

Supporting Information

Additional supporting information may be found in the online version of this article:

Appendix S1. Bibliography of relevé data Set.

Please note: Wiley-Blackwell are not responsible for the content or functionality of any supporting materials supplied by the authors. Any queries (other than missing material) should be directed to the corresponding author for the article.