

**Lecture Outlines** 

Chapter 13

Environment:
The Science behind the
Stories

4th Edition

Withgott/Brennan


## This lecture will help you understand:

- The scale of urbanization
- Urban and suburban sprawl
- Planning and land use strategies
- Transportation options
- The role of urban parks
- Impacts and advantages of urban centers
- Urban ecology, green building, sustainable cities



# Central Case: Managing growth in Portland, Oregon

- Sprawling development can ruin communities
- Urban Growth Boundaries
   (UGBs) separate urban from
   rural areas
- UGBs are a key to quality of life, but critics say it's elitist
- Urban reserves will allow development
- Rural reserves will preserve farms and forests



# Our urbanizing world

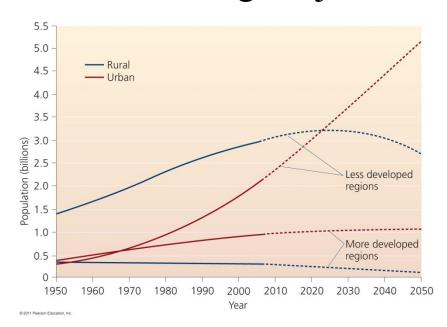
- **Urbanization** = the movement of people from rural to urban (cities and suburbs) areas
  - Society's greatest change since it became sedentary
- People need a safe, clean, urban environment
  - Urban systems must be sustainable
- Urban populations are growing rapidly
  - The growing human population
  - More people are moving to urban areas

#### Industrialization drove urbanization

- Urbanization began when agricultural surpluses allowed people to leave their farms
  - Creating specialized manufacturing professions, class structure, political hierarchies, and urban centers
- The industrial revolution spawned technology
  - Creating jobs and opportunities in cities
  - Increasing production efficiencies
- In 1950, 30% of the population was urban; today, it's 49%
  - Urban populations will double by 2050
  - Rural populations will decline by 16%

#### **Trends in urbanization**

- In developed nations, urbanization has slowed
  - People already live in cities and **suburbs** (smaller communities that ring cities)
- Developing nations are urbanizing rapidly
  - Searching for jobs, wars, ecological damage





#### Factors influence the location of cities

- Climate, topography, and waterways determine whether a small settlement becomes a large city
- Many well-located cities are linchpins in trading networks
  - Funneling in resources from agricultural regions
  - Shipping products to other areas



(a) St. Louis, Missouri



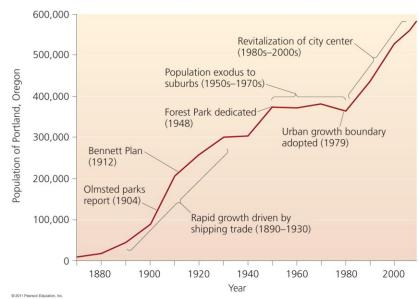
(b) Fort Worth, Texas
© 2011 Pearson Education, Inc.

## Spatial patterns of urbanization change

- Today, cities thrive in resource-poor areas
  - Cheap fossil fuels and powerful technologies (Dallas)
  - Water is brought in from distant areas (e.g., Las Vegas)
- Cities in the southern and western U.S. have grown
  - People (retirees) moved from northern and eastern states
  - Warmer weather, more space
  - Phoenix grew 91% between 1990 and 2008

## People moved to suburbs and cities suffered

- By the mid-1900s immigration and trade increased urbanization
  - Increasing crowding, poverty, and crime
  - Affluent people moved to suburbs
- Suburbs had more space
  - Economic opportunities
  - Cheaper real estate
  - Less crime
  - Better schools
- Inner cities declined



Some cities like Portland rebounded


## What enabled people to move to suburbs?

- Millions commute to downtown jobs from suburban "bedroom communities"
  - Automobiles and an expanding road network
  - Abundant, cheap oil
- Business could import and export resources, goods, and waste using roads and fossil fuels
  - Helped by the U.S. government's development of the interstate highway system
- Jet travel, television, cell phones, the Internet allow easier communication from any area

# **Sprawl**

- **Sprawl** = the spread of low-density urban or suburban development outward from an urban center
  - Some see it as ugly, environmentally harmful, and inefficient
  - Others see it as the outgrowth of desires and decisions in a world of increasing humans
- Urban and suburban areas grow in population size and spatially
  - Houses and roads replace 1 million ha (2.5 million acres) of U.S. land each year 6,700 acres/day!

#### People in suburbs take up lots of space



(a) Las Vegas, Nevada, 1984 © 2011 Pearson Education, Inc.

(b) Las Vegas, Nevada, 2009

Even in metro areas where population decreases, the amount of land covered increases

# Several types of development lead to sprawl



(a) Uncentered commercial strip development



(c) Scattered, or leapfrog, development © 2011 Pearson Education, Inc.



(b) Low-density single-use development



(d) Sparse street network

#### Sprawl has several causes

- Two major factors contribute to sprawl:
  - Population growth and per capita land consumption
  - The amount of sprawl = population size times the amount of land the average person occupies
- Cities vary in which is more important
  - More people in Los Angeles vs. increased land consumption in Detroit
- Per land consumption increases due to:
  - Better highways, cheap gas, telecommunication, etc.
  - Consumption-oriented lifestyles needing more space

## What is wrong with sprawl?

- Economists, politicians, and city boosters think growth is always good
- Transportation: people are forced to drive cars
  - Pressure to own cars and drive greater distances
  - Lack of mass transit options
  - More traffic accidents
  - Increases dependence on nonrenewable petroleum
- Pollution = carbon dioxide, air pollutants, ozone, smog, acid precipitation
  - Motor oil and road salt from roads and parking lots

## What else is wrong with sprawl?

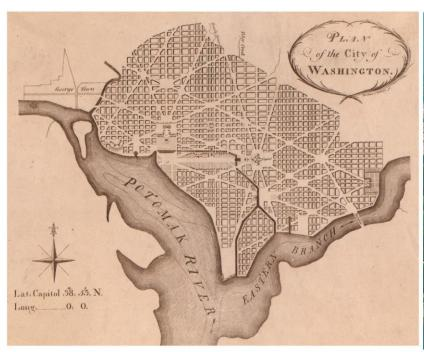
- **Health** = sprawl promotes physical inactivity because driving cars replaces walking
  - Increases obesity and high blood pressure
- Land use = less forests, fields, farmland, or ranchland
  - Loss of resources, recreation, beauty, wildlife habitat, air and water purification, services
- Economics: sprawl drains tax dollars from communities
  - For roads, water and sewer systems, electricity, police and fire services, schools, etc. in new areas
  - Taxpayers, not developers, subsidize improvements

## Planning helps create livable urban areas

- City (urban) planning = designing cities to maximize their efficiency, functionality, and beauty
  - Planners advise policymakers on development options, transportation needs, public parks, etc.
- Washington, D.C. is the nation's first and best example of city planning
- Daniel Burnham's 1909 *Plan of Chicago* = parks and playgrounds, improved neighborhoods, etc.
- The 1912 *Greater Portland Plan* recommended rebuilding the harbor, new construction, wide roads

## Washington, D.C. was a planned city

Pierre Charles L'Enfant's 1791 plan called for splendid diagonal avenues, monuments, a spacious, stately feeling





(a) The L'Enfant plan, 1791

(b) Washington, D.C., today

# City and regional planning

- **Regional planning** = deals with same issues as city planning, but with broader geographic scales that must coordinate with multiple municipal governments
- Some areas have institutionalized planning in formal government bodies
  - Urban and rural reserves in Portland
  - Homeowners, farmers, developers, and governments will know what future land uses will be

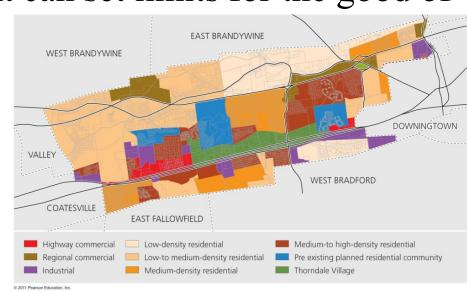
# Zoning is a key tool for planning

- **Zoning** = classifies areas for different types of development and land use
  - A powerful means to guide what gets built where
- Opponents say that its restrictions violate individual freedoms

• Proponents say government can set limits for the good of

the community

After seeing undesirable development, Oregonians voted for land restrictions



## **Urban growth boundaries (UGBs)**

- Limit sprawl: keeps growth in existing urbanized areas
  - Revitalize downtowns
  - Protect farms, forests, and industries
  - Ensure urban dwellers some access to open space
  - May reduce infrastructure costs
- Disadvantages:
  - Increase housing prices within their boundaries
  - Restrict development outside the UGB
  - Increase the density of new housing inside the UGB
  - Increasing pressure to expand boundaries

# Many cities have urban growth boundaries

- Other states, regions, and cities have adopted UGBs
  - Boulder, Colorado; many California areas
  - Trying to concentrate development, prevent sprawl, and preserve farmland and habitat

Oregon's long-term goal was to prevent growth of a megalopolis stretching from Eugene to Seattle



## **Smart growth tries to counter sprawl**

- Smart growth = urban growth boundaries and other land use policies to control sprawl
- Proponents of smart growth promote:
  - Healthy neighborhoods and communities
  - Jobs and economic development
  - Transportation options
  - Environmental quality
- Building "up, not out"
  - Focusing development in existing areas
  - Favoring multistory shop-houses and high-rises

## New urbanism is now in vogue

- New urbanism = neighborhoods are designed on a walkable scale
  - Homes, businesses, and schools are close together
- Functional neighborhoods in which most of a family's needs can be met without using a car

New urbanist developments have green spaces, mixed architecture, creative street layouts

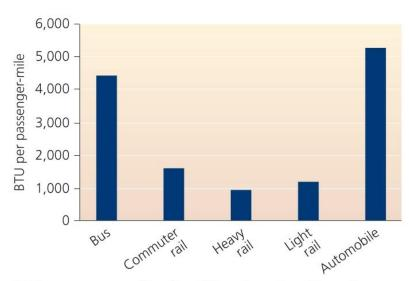


## **Transit-oriented development**

- Transit-oriented development = compact communities in the new urbanist style
  - Are arrayed around stops on a major rail transit line
  - People can travel by train and foot
- Zoning rules must cooperate with new urbanism
  - Denser development must be allowed so sprawl is prevented

## **Mass transportation**

- Traffic jams cause air pollution, stress, and lost time
  - Cost the U.S. economy \$74 billion/year
- Key in improving quality of urban life: mass transportation
  - Buses, trains, subways
  - Light rail = smaller systems powered by electricity
- Cheaper, more energy efficient, and cleaner
- Traffic congestion is eased



(a) Energy consumption for different modes of transit



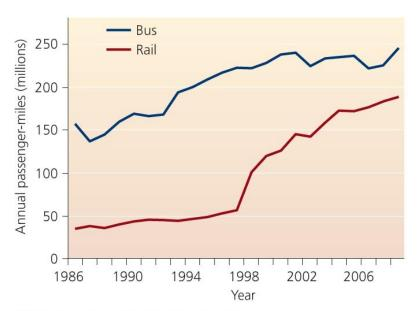
(b) Operating costs for different modes of transit

## Train and bus systems

- The most-used U.S. train systems are in large cities
  - Carry 25% of each city's daily commuters
  - New York's subways,
     the T in Boston
- Portland's buses carry 66 million/year
  - Each bus keeps 250 cars off the road each day



(a) MAX light rail train



(b) Portland transit ridership trends

© 2011 Pearson Education, Inc.

# U.S. mass transit lags behind other nations

- Most nations have extensive, accessible bus systems
  - The U.S. lags behind in mass transit systems
- Other nations have high-speed bullet trains
  - The U.S. starves its only national passenger trains (Amtrak) of funding
- Why is U.S. mass transit behind?
  - Low population density and cheap fuel support roads and cars
  - In 2009, Congress set aside \$8 billion for high-speed rail



## Establishing mass transport is not easy

- It is expensive to replace existing roads
- Strong, visionary political leadership is needed
  - Growth is directed, instead of being overwhelming
- Governments can encourage mass transit
  - Raise fuel taxes
  - Tax inefficient modes of transport
  - Reward carpoolers
  - Encourage bicycle use and bus ridership
  - Charge trucks for road damage
  - Stimulate investment in renewed urban centers

## Parks and open spaces are key elements

- City dwellers want to escape noise, commotion, and stress of urban life
- Natural lands, public parks, and open space provide greenery, scenic beauty, freedom, and recreation
  - Along with regulating natural processes (e.g., filtering pollutants)
- Urbanization makes protecting natural lands important
  - Urban dwellers become disconnected from nature

# City parks

- Arose in the U.S. at the end of the 19th century
  - People wanted to make dirty, crowded cities more livable
- Lawns, groves, and curved pathways originated with European ideals
- Portland's Forest Park is the largest U.S. city park



New York's Central Park: one of the first city parks

## Parklands come in various types

- Even small spaces can be important
  - Playgrounds or community gardens
- *Greenways* = strips of land connecting parks or neighborhoods
  - Protect water quality, boost property values, provide corridors for wildlife

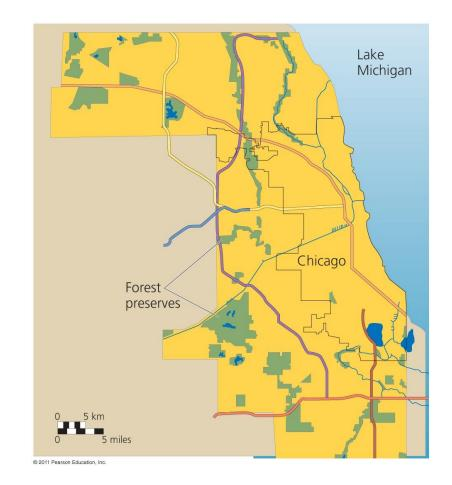
Community gardens allow people to grow vegetables and flowers



© 2011 Pearson Education,

#### **Greenbelts**

- *Greenbelts* = long, wide corridors of parklands
  - May surround an entire urban area
- Many cities are trying ecological restoration to restore the area's naturalness
  - Volunteers help remove exotic plants, restore prairies



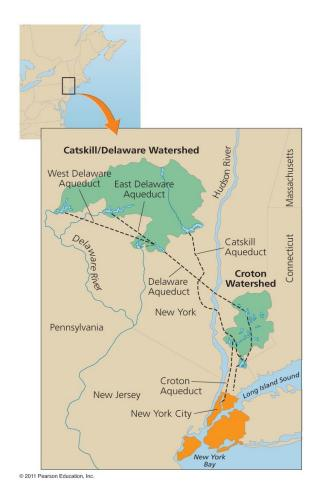
Chicago's 100,000 acres of forest preserves stretch through the suburbs

# **Urban sustainability**

- Things that make cities safe, clean, healthy and pleasant also make them more sustainable
- A sustainable city functions effectively and prosperously over the long term
  - Generations will have a good quality of life
  - Impacts on natural systems and resources are minimized
- A city's impacts depend on how we use resources, produce goods, transport materials, and deal with waste

# **Urbanization impacts the environment**

- Resource sinks = cities must import resources
  - Relying on large expanses of land elsewhere for resources
- We need natural land for
  - Food, shelter, ores
  - Ecosystem services (air and water purification, nutrient cycling, waste treatment)



Many cities must import water from far places

# **Urbanization's effects: efficiency**

- Efficiency = dense concentrations of people in cities allow efficient delivery of goods and services
  - Delivery of electricity is more efficient
- High city density facilitates social services that improve the quality of life
  - Medical services, education, water and sewer systems, waste disposal, transportation

## Urbanization's effects: consumption

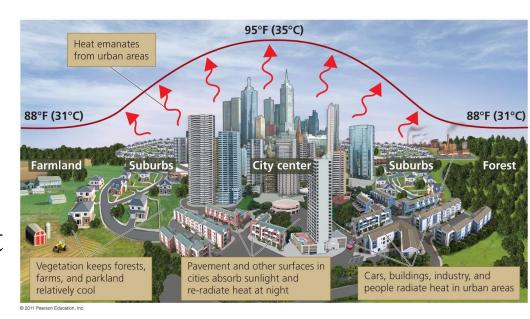
- **Consumption** = heavy use of outside resources increases the ecological footprints of cities
- The footprint is far greater than their land area
  - Cities take up 2% of the land surface, but consume over 75% of the world's resources
- Urban dwellers have far larger ecological footprints than rural dwellers
  - Urban residents tend to be wealthier, and wealth correlates with consumption

## Cities preserve land but export pollution

- Because people are packed densely in cities, more land outside cities is left undeveloped
  - Without cities, we would have much less room for agriculture, wilderness, biodiversity, or privacy
- Cities export wastes through pollution and trade
  - They transfer the costs of activities to other regions
  - Citizens are exposed to heavy metals, chemicals, smog, acid precipitation, etc.
  - The poor bear the brunt of pollution because they are too poor to move

#### **Pollution in cities**

- Noise pollution = undesired ambient sound
  - Degrades surroundings, stressful, hurts hearing
- **Light pollution** = lights obscure the night sky
  - Impairing the visibility of stars
- Urban heat island effect = cities are hotter than
  - surrounding areas
    - Buildings, vehicles, factories, and people generate heat
    - Dark buildings and pavement absorb heat



#### **Urban centers foster innovation**

- Cities promote a flourishing cultural life
  - They spark innovation and creativity, promoting education and scientific research
  - They are engines of technological and artistic inventiveness that can solve societal problems
  - They serve as markets for organic produce, recycling, and education

## Urban ecology helps sustainability

- Cities must replace the one-way linear metabolism of importing resources and exporting wastes
  - This destabilizes environmental systems and is not sustainable
- **Urban ecology** = cities can be viewed explicitly as ecosystems
  - Fundamentals of ecology and systems apply to cities
- Cities should follow an ecosystem-centered model

## Cities following an ecosystem model...

- Use resources efficiently
- Recycle
- Develop environmentally friendly technologies
- Account fully for external costs
- Offer tax incentives for sustainable practices
- Use locally produced resources
- Use organic waste and wastewater to restore soil fertility
- Encourage urban agriculture

## Sustainability is happening, but slowly

- Future "eco-cities," built from scratch have not yet been built
  - Faulty implementation, corruption, misunderstanding
- Urban sustainability is happening piecemeal
  - But rapidly
- Singapore produces all its own meat
- Other cities have community gardens, recycling programs, mass transit, environmental education, etc.
- PlaNYC = New York City is trying to become the first environmentally sustainable 21st-century city

## Green buildings: key toward sustainability

- Constructing or renovating buildings using efficient technologies
  - The best way to reduce energy use and greenhouse gas emissions

- Buildings consume 40% of energy and 70% of electricity

- Green buildings = structures that reduce their ecological footprints
  - Built from sustainable materials
  - Minimize energy and water use
  - Recycle wastes



## **LEED program**

- Leadership in Energy and Environmental Design (LEED) = a certification program run by the U.S. Green Building Council
- New or renovated buildings apply for certification
  - They can be granted silver, gold, or platinum status
- Green building techniques are more expensive
  - But not as much as expected
- LEED certification is booming in the U.S.
  - Built with local, nontoxic products; are energy efficient, educational

# Steps to livability enhance sustainability

- Making cities more livable (pleasant, safe, clean, healthy) helps make them more sustainable
- Planning and zoning are long-term, powerful sources for sustaining urban communities
- Smart growth and new urbanism reduce energy use
  - Mass transit reduces gasoline use, carbon emissions
- Developed nations should invest in resource-efficient technologies to reduce their impacts
- Developing nations should invest in infrastructure to improve health and living conditions

#### Conclusion

- As half the human population has moved to urban lifestyles, our environmental impact has changed
- Resources must be delivered over long distances
- Urban sustainability makes urban areas better places to live
  - Expanding transportation options to relieve congestion
  - Park lands and green spaces prevent us from becoming isolated from nature
- American cities are becoming more livable

As cities grew through immigration and trade, people responded by:

- a) Moving to suburbs
- b) Moving to rural areas
- c) Developing inner cities
- d) Decentralizing city management

What happens during urban sprawl?

- a) Increased resources are extracted from rural areas.
- b) Inner cities become more "livable".
- c) People move outwards, away from an urban center.
- d) High-density development occurs in rural areas.

Which of the following is NOT something that is wrong with sprawl?

- a) People are forced to use mass transit.
- b) Pollution increases in the area.
- c) People become inactive and less healthy.
- d) There are fewer forests, farmlands, and ranchlands.

#### In new urbanism:

- a) Architects try to envision what a city could look like.
- b) Families still use their cars for going to jobs, but not shopping.
- c) Neighborhoods are designed on a walkable scale.
- d) Jobs are created through expanding suburbs.

Increased use of mass transportation:

- a) Is not a viable option for U.S. cities
- b) Can be implemented only in wealthier cities
- c) Reduces traffic jams and pollution
- d) Are more expensive and dirtier, but make people feel good

Why does urbanization make protection of natural lands important?

- a) People in cities lose their connection with nature
- b) Natural processes must be protected
- c) People want to escape the stress and noise of city life
- d) All of the above

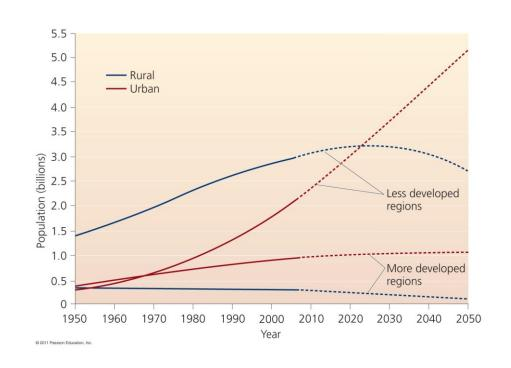
A sustainable city is one that:

- a) Must import resources from far away
- b) Functions effectively and prosperously over the long term
- c) Relies on large expanses of land for ecosystem services
- d) Is less safe, but cleaner

# QUESTION: Interpreting Graphs and Data

What are the projections for the future of *developing* nations?

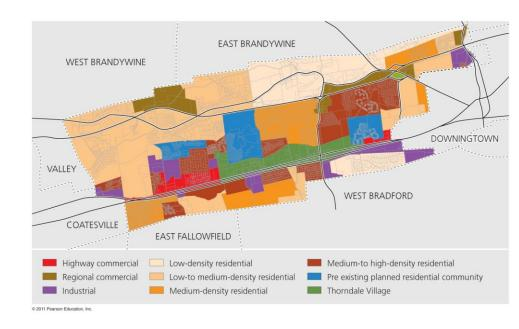
- a) Urban areas will increase, but not rural.
- b) Rural areas will increase, not urban.
- c) Urban and rural areas will increase.
- d) Urban and rural areas will decrease.



## QUESTION: Interpreting Graphs and Data

According to this zoning pattern, where will public and institutional buildings be concentrated?

- a) On the city's outskirts
- b) In a rural area
- c) In a downtown area
- d) Along major roads



## **QUESTION: Viewpoints**

Imagine you live next to a 10-acre parcel of forested land that the owner wants to develop into a shopping mall. How would you feel?

- a) Fine; it's the person's right to develop the land as he or she wants.
- b) I would not like it, but it's the person's right to develop the land.
- c) The city should buy the property to put in a park.
- d) I would try to buy the property, and post large "Keep Out" signs.

# **QUESTION: Viewpoints**

Do you want your university to become more sustainable (e.g., increased recycling, LEEDS certification, etc.)?

- a) Absolutely, even if it slightly increased my costs.
- b) Yes, but only if it didn't affect my costs.
- c) No, this is a temporary phase and not worth the cost.
- d) I'm not sure; it really does not affect me.