

About the course

- Z8210 Introduction to spatial data infrastructures in Europe
- · Language: English
- Extent and intensity: 2/0, 5 credits
- Type of Completion: k (colloquium)
 - an academic seminar
 - · theory as well as practice
 - · broad discussion
 - each student will present one topic (from the list advertised by the teacher) during the course

Laboratory on Geoinformatics and Cartography



About the course

- · Assessment methods
 - assessment of student's presentation;
 - assessment of student's activity during discussion throughout the semester.



Syllabus

- Motivations and benefits of the European spatial data infrastructures (ESDI).
- Metadata as the founding stone for linking between ESDI components.
- Discovery processes, searching for spatial data and Web services.
- 4. View processes, preview of discovered spatial data.
- 5. Download processes, ordering and download of desired data.
- Data models, understanding the UML diagrams and other formalised descriptions
- 7. Map compositions on the Web, OGC Web Map Context.
- 8. Data sharing, use limitations and other licensing issues.




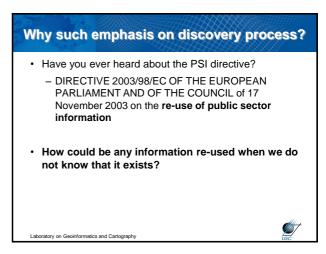
Literature


- required literature
 - CRAGLIA, M. et al. 2012. Digital Earth 2020: towards the vision for the next decade. In International Journal of Digital Earth, Volume 5, Issue 1. 20 pages.
 - http://inspire.ec.europa.eu
 - NOGUERAS-ISO J., MURO-MEDRANO P.R., ZARAZAGA-SORIA F.J. Geographic information metadata for spatial data infrastructures :resources, interoperability and information retrieval. 1st ed. New York: Springer, 2005. xxi, 263 p. ISBN 3-540-24464-
- - ANNONI A, CRAGLIA M, EHLERS M, GEORGIADOU Y, GIACOMELLI A, KONEĆNÝ, M, OSTLAENDER N, REMETEY-FULOPP G, RHIND D, SMITS P, SCHADES. A European perspective on Digital Earth. International Journal of Digital Earth, Abingdon, Oxon, UK: Taylor and Francis, 2011, July 2011, 4/4, p. 271-284. ISSN 1753-8947. doi:10.1080/17538947.2011.582888.
 - UML modeling languages and applications: UML 2004 Satellite Activities, Lisbon, Portugal, October 11-15, 2004: revised selected papers. Edited by Nuno Jardim Nunes. 1st ed. New York, NY: Springer-Verlag Berlin Heidelberg, 2005. xiv, 294 s. ISBN 3-540-25081-6.
- KAMBA V. Tvorba systémů a komponent podle specifikace UML. Brno, 2002. 61 Laboratory on Geoinformatics and Cartography





1. MOTIVATIONS AND BENEFITS OF THE **EUROPEAN SPATIAL DATA INFRASTRUCTURES**









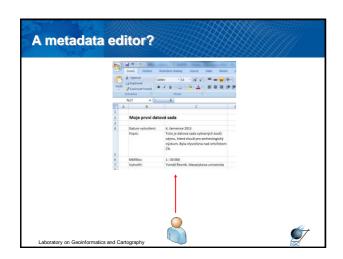


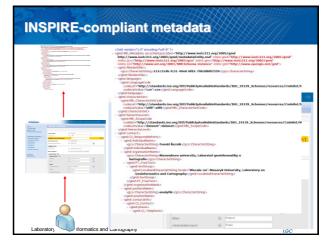








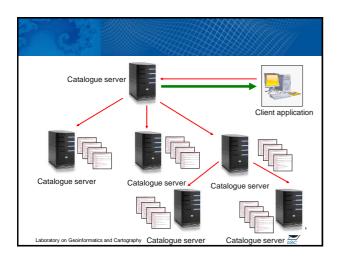


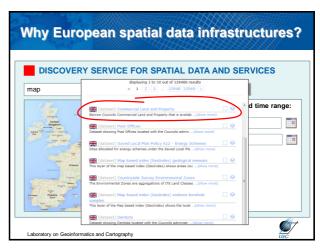


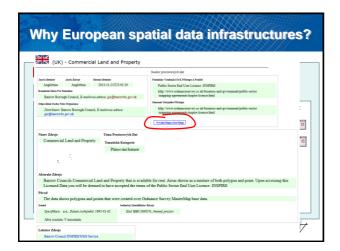








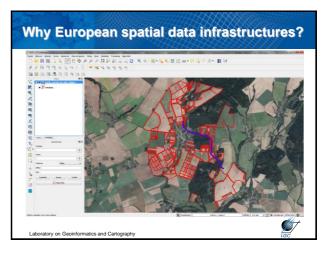







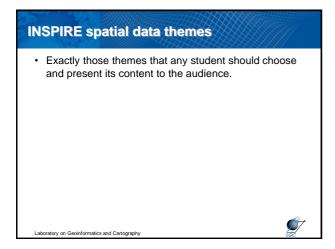















Who is obliged to create such SDI building blocks in the European Member States?

- So-called Legally Mandated Organisations (LMOs)
- Generally defined by the European directive 2007/2/EC
 - English version: http://eur-lex.europa.eu/legal-content/EN/TXT/HTML/?uri=CELEX:32007L0002&from=EN
 - Versions for all 24 official European languages: http://eur-lex.europa.eu/legalcontent/EN/ALL/?uri=CELEX:32007L0002
- In detail written in the appropriate legislation of each Member State, such as Zákon č. 123/1998 Sb. (CZ) or Zákon č. 3/2010 Z.z.(SK)

Laboratory on Geoinformatics and Cartography

Which data shall be published under INSPIRE?

- Fulfilling the following conditions (see Article 4)
 - they relate to an area where a Member State has and/or exercises jurisdictional rights;
 - they are in electronic format;
 - $\boldsymbol{-}$ they are held by or on behalf of any of the following:
 - (i) a public authority, having been produced or received by a public authority, or being managed or updated by that authority and falling within the scope of its public tasks;
 - (ii)a third party to whom the network has been made available in accordance with Article 12;
 - they relate to one or more of the themes listed in Annex I, II or III.



