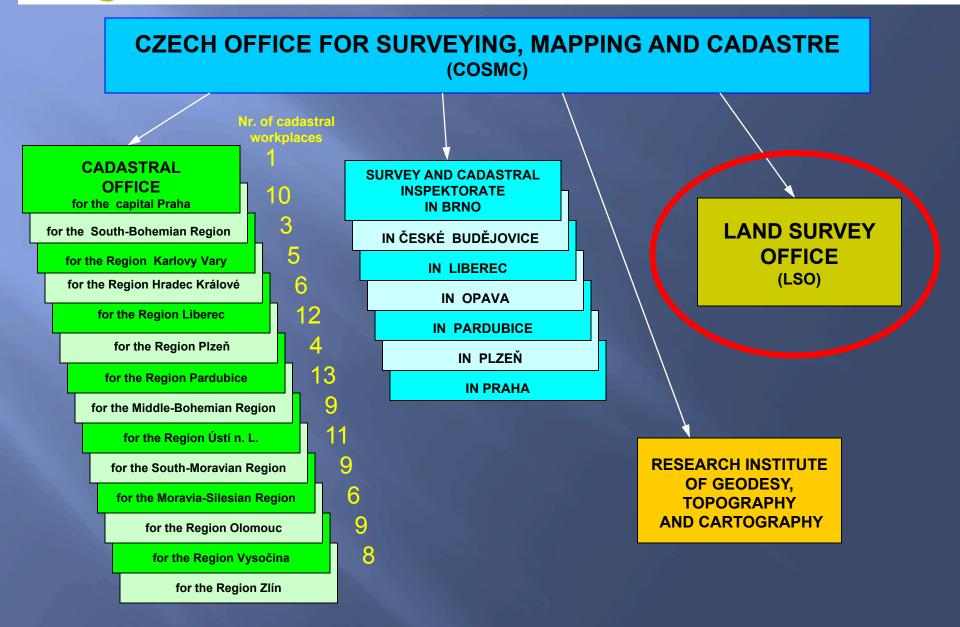


ZEMĚMĚŘICKÝ ÚŘAD

LAND SURVEY OFFICE (LSO)

PRAHA 2010

Organisational chart of the COSMC sector





Land Survey Office


- administrative body for surveying in the Czech Republik
- administration of geodetic control of the Czech republik;
- surveying at the state boundaries;
- administration of ZABAGED®;
- maintaining of a digital terrain models;
- creation of orthophotographic representation of the Czech republik;
- production of state map series;
- standardisation of geographical names;
- managing of the Central archives of surveying, mapping and cadastre





Data extending and services









Organisational chart of the LSO

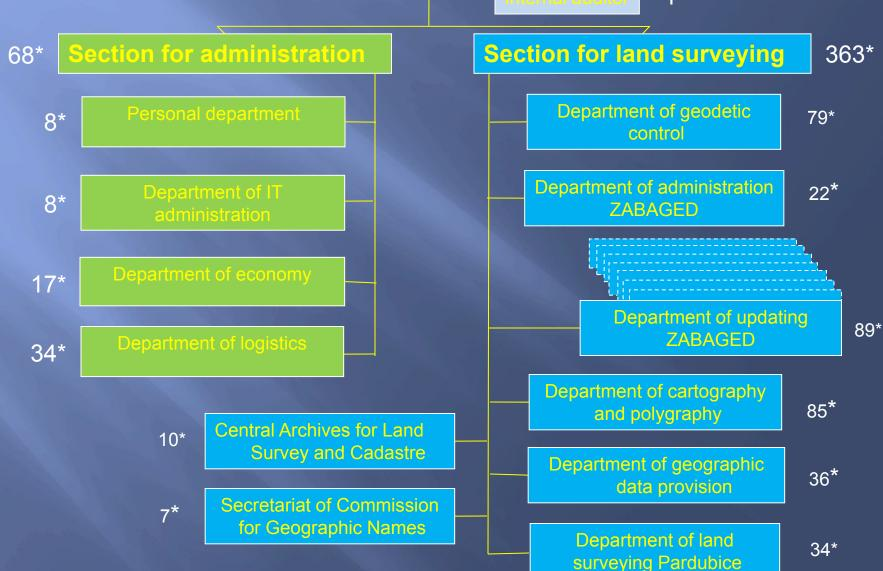
Director

* employees

total 433*

nternal auditor

1*





Contemporary conditions

```
2004 - organisational changes;
till 2005 - period of digitalisation;
after 2005 - period of updating and data capture;
internal changes - new technologies;
reducing of the staff 2004: 523
                     2010: 433 (-90 17%);
number of users increases;
budget LSO: 2009 - 230 mil Kč (8,8 mil €);
```

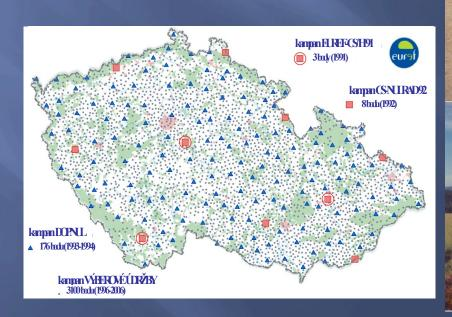



Administration of geodetic control

maintenannce and renewal of reference frame

Geodetic control:

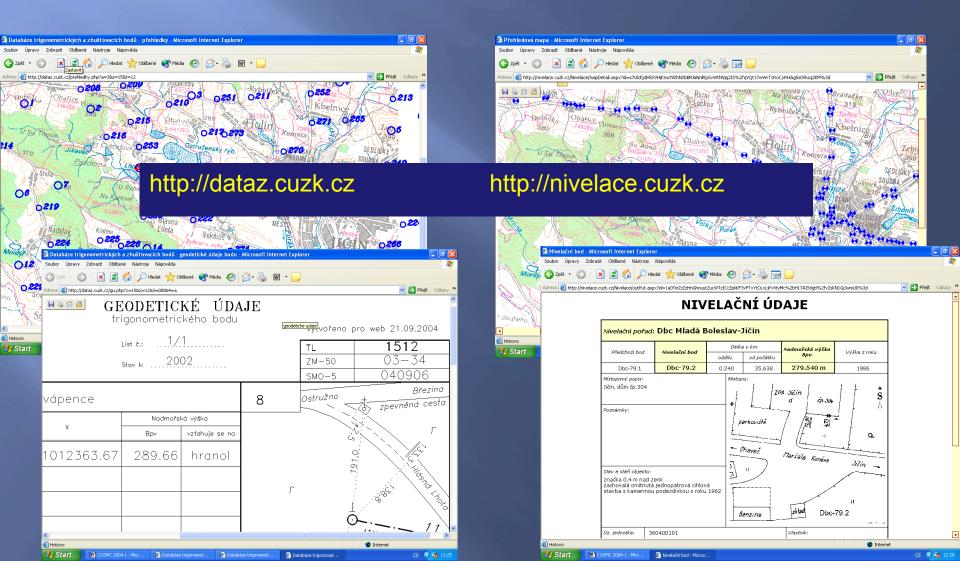
- 28 000 trigonometric points,
- 83 000 leweling points,
- 500 gravimetric points.
- implementing of a dynamic maintenance based on the communication with users – mostly private surveyors





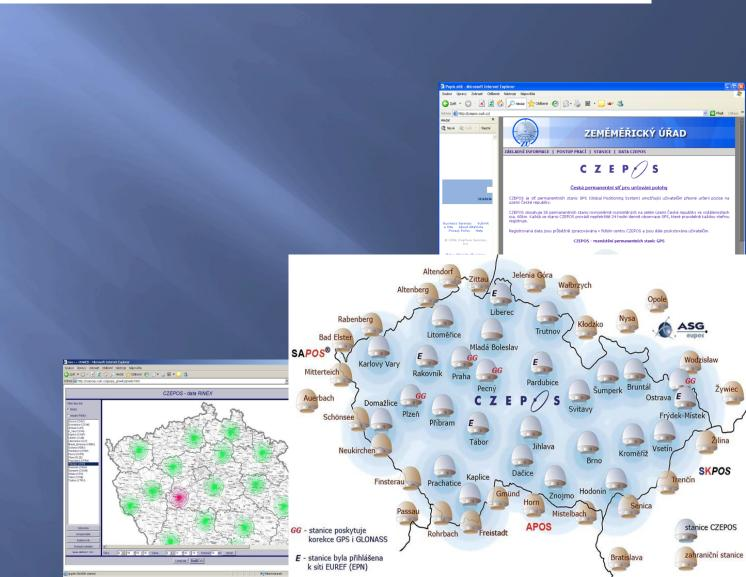


2 databases of trigonometric, levelling and gravimetric control stations published on the Internet, free of charge





CZEPOS - Czech Networkof the Permanent GNSS Stations





Surveying and maintenance of the state boundaries

