



Big Data and GIS

Michael F. Goodchild University of California Santa Barbara





Two sections

- Data
 - Big Data, new geospatial sources
- Software
 - the Cloud, GIS as platform





Overlapping ideas


- Data-driven science
 - an abundance of data
 - complex questions and problems
 - lack of faith in simple theories
 - all the simple discoveries have been made
 - the end of theory
 - the value of successful predictions
- Big Data
 - using multiple sources of data
 - not rigorously sampled
 - little quality control



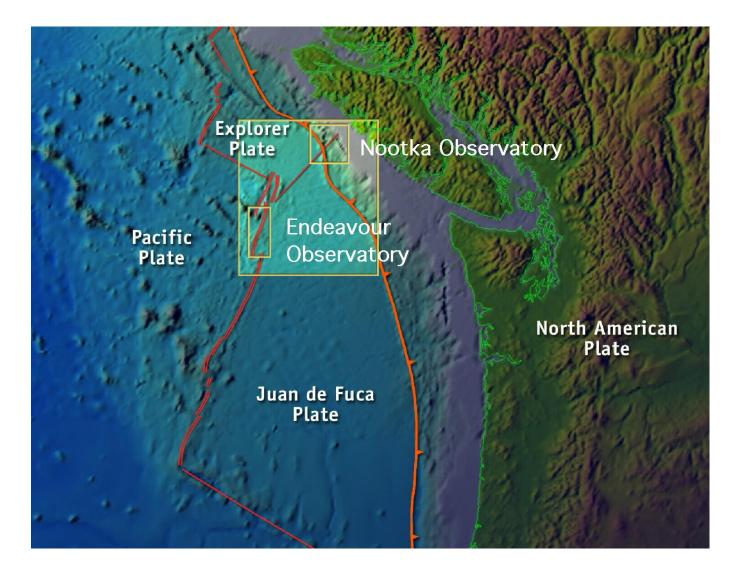


Volume

- Yes
 - Landsat since 1970s order exabytes
 - order 10⁴ surveillance cameras in London
 - capturing order 10⁶ faces for recognition and tracking
 - at 10 Hz
 - order 10⁷ faces or 10¹² bytes per second to be analyzed, identified, and linked into tracks
 - a petabyte computing problem
- But we divide and conquer
 - Landsat analysis by scene
 - partition the surveillance task into regions
 - we also aggregate, abstract, generalize

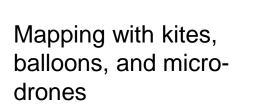


Environmental sensors in science: the US National Science Foundation's NEON project: neoninc.org



Underwater observatories: Monterey Bay Aquarium Research Institute: mbari.org







step 1 Collect a Specimen

- (1) Moisten a Q-tip with solution (like water or a mild detergent)
- (2) Swab your surface with the moistened Q-tip
- (3) Place the swab in a sealed container, like a plastic bag
- (4) Record information about your specimen collection, such as date, time, geolocation, and weather.
- (5) Mail your specimen to a lab that specializes in sequencing, such as this one



http://www.instructables.com/id/ Mapping-Microbes/#step1

« previous step

To Download the PDF or View All Steps, Become a Pro Member »





Velocity

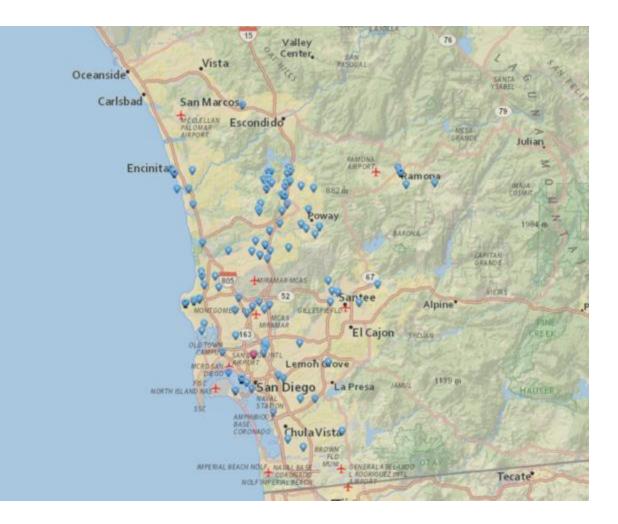
- Big Data is also Fast Data
 - real-time sensing
 - submeter images available in near-real time
 - sensor networks
- Why might this be important?
 - science is typically slow, leisurely
 - a discovery that is only true now, and no longer true next week, is not of interest
 - and the same applies to location
 - fast data is not likely to advance science
 - at least as we currently understand science





A broader view of science

- GIScience
 - the study of the fundamental properties of geographic information
 - the knowledge that is implemented in GIS
- The advancement of science in other domains through the application of GIScience knowledge
- The development of methods
 - that can be used to make discoveries
 - that can be used to solve real-world problems
 - that may be time-critical



Tweets about wildfire in the San Diego area by Ming Tsou

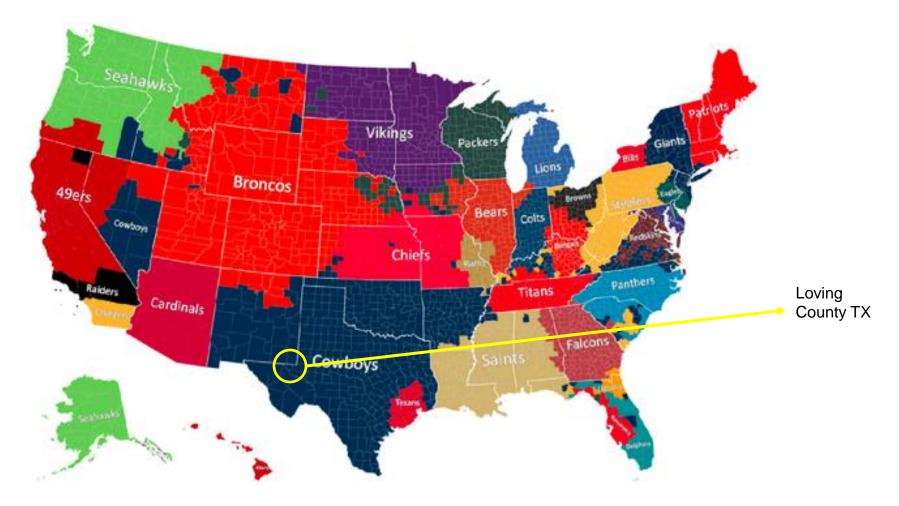
http://www.engineering.sdsu.edu/sdsu_newscenter/news.aspx?s=75219





Variety

- Data from disparate sources
 - little or no quality control
 - no systematic experimental design
 - no recognizable sampling scheme
 - little or no documented provenance
- Perhaps a fourth V: veracity or validity?
 or the lack of it



"The Geography of NFL Fandom"

"This map displays Facebook fans of NFL teams across the United States. Each county is color-coded based on which official team page has the most 'Likes' from people who live in that county." (Facebook)

http://www.theatlantic.com/technology/archive/2014/0 9/the-geography-of-nfl-fandom/379729/





Loving County, TX

 Loving County is a county in the U.S. state of Texas. As of the 2010 census, the population was 82, making it the least populous county in the United States. Owing partly to its small and dispersed population, it also has the highest median per capita and household income of any county in Texas. Loving County has no incorporated communities; its county seat and only community is Mentone.





The value of Big Data

- H.J. Miller and M.F. Goodchild (2014) Data-driven geography. *GeoJournal*. DOI: 10.1007/s10708-014-9602-6.
- Hard science:
 - rigorous experimental design, hypothesis-driven, formal analysis of data quality
- Soft science:
 - data used for exploration, hypothesis generation, practical problem-solving
 - no attempt at formal sampling
 - no generalization from samples to populations
- Does Big Data have more value for soft science?





The successes of Big Data

- Predictions
 - the winner of the Eurovision Song Contest
 - the stock market
 - outcomes of elections
- Early warning from social media
 - flu outbreaks
 - wildfires





Spatial prediction

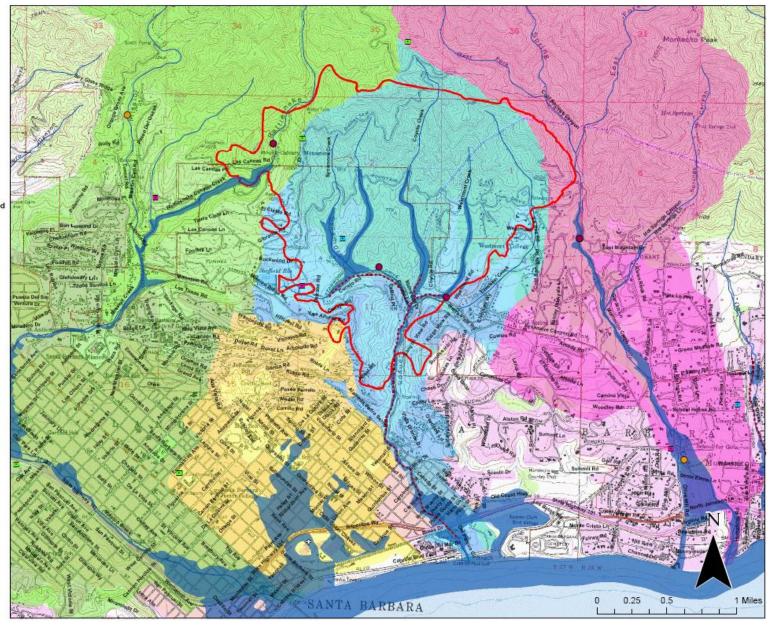
- Predicting where (and when)
 - something will happen
 - some condition will exist
- Where will this hurricane make landfall?
- Where is this criminal most likely to live?
- What is my best route given traffic conditions?
- Where is a new school most needed?

Tea Fire



- 😑 Debris Basin
- Debris Basin to be Cleaned
- Self-Recording Station
- Alert Station
- Observer Station
- ---- Channel Clearing
- Sand Bags 401 E. Yanonali St.

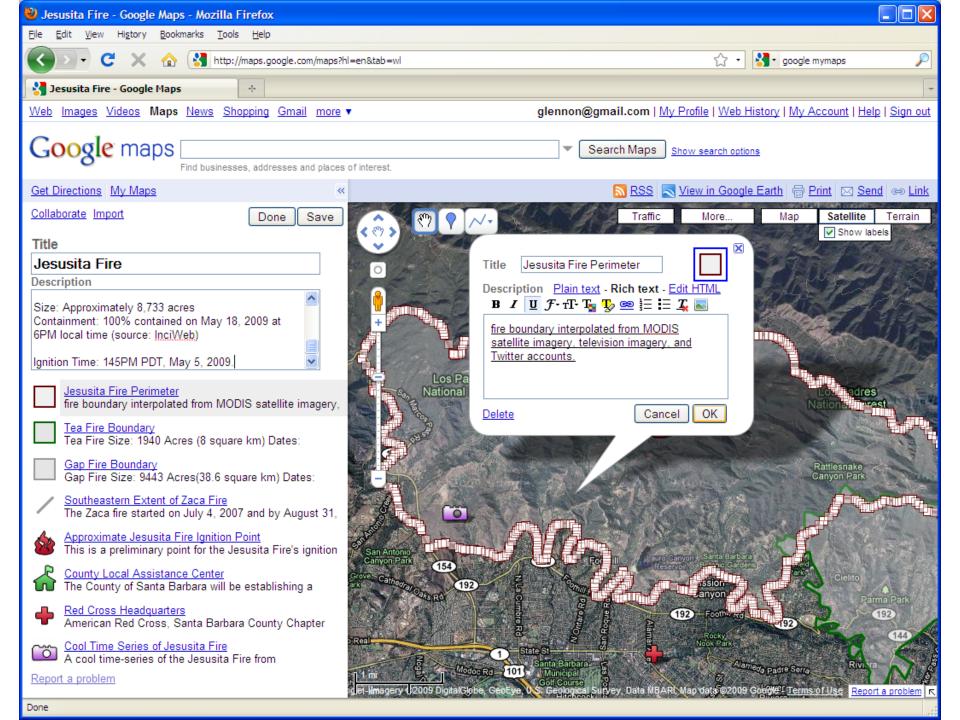
Tea Fire Perimeter	Acres Burned	% of Watershee
Mission Canyon	183	2%
Laguna	8	1%
Sycamore Canyon	1,686	67%
Montecito Creek	64	1%
City Boundary		
100 year flood plain	í	



Full Screen 🛛 Embed Widget Share: 🔊 🐏 🥶 📑 重 Flipbook List Map Timeline Follow FEMA: California Tea Fire The Tea Fire tea fire santa barbara | VPNewsLog Nov 13, 2008 🔊 Nov 13, 2008 7:48 PM 🔕 Fire destroys 80+ houses in Montecito, Santa ... Santa Barbara "Tea" Fire 🖥 Nov 13, 2008 9:44 PM 💐 Nov 13, 2008 🔊 Canned Spam in high demand - Crime Scene Las Alturas Fire Montecito 2008 Tea Fire Nov 13, 2008 8:42 PM 📓 Nov 13, 2008 🔝 Tea Fire Westmont College Tea Fire (Santa Barbara & Mon... Tea Fire SB fr Wildfire Today: Update on Tea fire near Monte... Lal Masjid of Bradistan « Pak Tea House Nov 14, 2008 3:11 AM 💹 Nov 14, 2008 7:39 AM 💹 Nov 13, 2008 🔝 Nov 13, 2008 9:50 PM 🔕 Nov 14, 2008 Oprah's house Montecito: Oprah's house fire (.... Tea Fire Montecito/Santa Barbara pt. 1 Santa Barbara Tea Fire Time Lapse Water Fill Up Helicopter Tea Fire Santa Barb... -+ Nov 13, 2008 🔊 Nov 14, 2008 12:00 AM 💹 Nov 14, 2008 5:46 AM 💹 Nov 14, 2008 10:51 AM 💹 Montecito Fire (See Pic and Video Footage) - ... Þ Tea Fire Santa Barbara Helicopter Water Drop Nov 14, 2008 1:55 AM Nov 13, 2008 🔕 Santa Barbara "Tea Fire" Helicopter 365 days: Abwarten und Tee trinken Nov 13, 2008 🔕 Nov 14, 2008 2:00 AM 💹 $\left| + \right|$ + $\left| + \right|$ +++++++ $\left| + \right|$ $\left| + \right|$ 7 am 8 am Nov 14, 2008 m 2 am 3 am 4 am 5 am 6 am 9 am 10 am 11 am 6 pm 8 pm < > SHOW SOURCES 🗸



• Fire Starts •	Red	Cross announces shelter opening 🛛 🍙 Twitter h	hashtag jesusitafire established 🍙 Intermittent powe	r dips 🛛 🔓 First ne	
 First visual b 	y engine crew First helicopter arrives	Public Access TV reporting no evacuations	Large flames observed on eastern flank	First written county press rel	
	First severity assessment Spatial@uc	osb learns about fire 💦 🔒 Caltrans begins	road closures	Ethan map created	
	First official information Flickr images state	art being posted Ocunty confirms rev	rerse 911 system initiatedAssessment from Ar	mateur expert	
Official naming of Jesusita Fire escond helicopter arrives First overhead news coverage of fire Traffic jams near Mission due to road closures M					
	First Relief Agency Response Re	esidents report receiving reverse 911 calls			
	 KEYT television begins coverage 			Mandatory Evacuations in Eff	
	IndyAlert system sends fire message				
	Citizen observations of firefighting efforts begin				
	 Traditional news coverage begins 				
	Citizen online post complaining about lack of news	loc	usita Fire Time	lino	
•0	itizen online posting begins about fire's location	JES	usita File Time	inte	
Jesusita Fire			http://arogi.com/fireline		
	14hr	15hr	16hr	17hr	
WILE			III III III I IIII	1	



Hits	Source
595673	Jesusita Fire (Ethan)
188308	SBC Jesusita Fire Santa Barbara, CA (Robert O'Connor - fire news blog)
89214	Jesusita Fire Map (Randy - Independent.com)
67525	Jesusita Fire in Santa Barbara - LA Times map (Los Angeles Times)
27777	Map of burned homes in Santa Barbara (Los Angeles Times)
26330	Jesusita Fire Evacuation Areas: Approximation (COSB)
25454	Santa Barbara 'Jesusita Fire' (ABC7 Eyewitness News)
19592	Jesusita Fire - Santa Barbara (lanewspace)
2446	Santa Barbara Damaged Homes 2008 (Los Angeles Times, note: mapped for comparison with Jesusita)
2048	Jesusita Fire (longhairedhippy)
1314	Santa Barbara Fire Evacuation (Gary);
962	Jesusita Fire in Santa Barbara (ABC30 Action News)
788	Wildfire ~ Santa Barbara (Buffalo)
505	Closure map - Jesusita Fire in Santa Barbara (Los Angeles Times)
461	Untitled (Matthew, note: discovered via google.com.mx);
396	Jesusita Fire Structure Damage (Paul Bartsch);

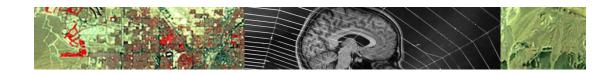


Why did the Ethan map resonate?

Perhaps,

- maps as a synthesis and contextualization of many information inlets
- Editable by anyone
- Maintained by passionate, somewhat expert core group
- Interactive: map comment section offered community discussion
- Continuity (to contrast news sites that often created a new map for each new story)
- Fast, continuous updates
- Ubiquity and ease of Google Maps UI



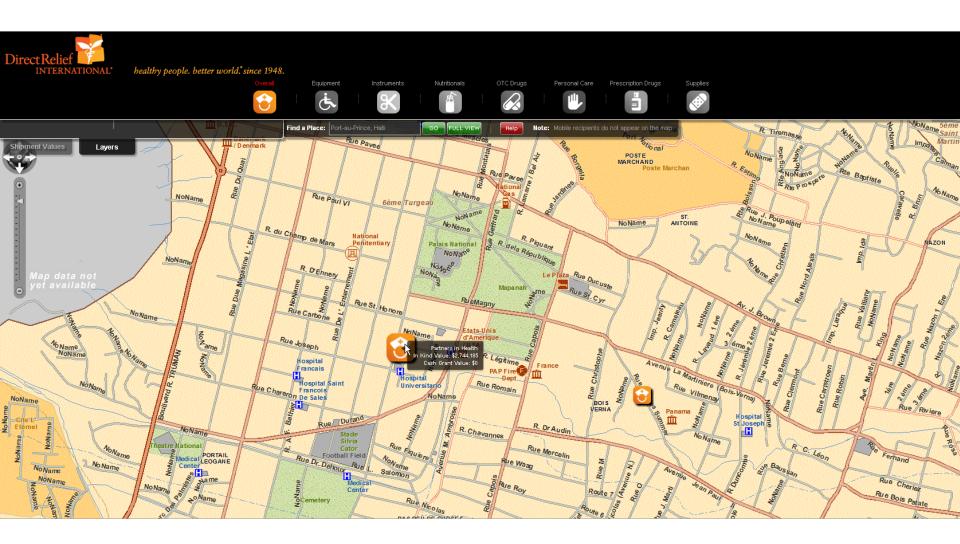


Neogeography

- Citizens as both users and producers of geospatial data
 - volunteered geographic information
 - crowdsourcing
 - multiple sources, little quality control, not rigorously sampled
- Maps for the individual
 - user-centered
 - transitory
 - the view from the ground
 - delivered on small devices

www.openstreetmap.org






http://www.directrelief.org/Flash/HaitiShipments/Index.html



nationalmap.gov





"Small" data

- Rigorously sampled to provide representation
- Quality control throughout
- Abundant metadata
- Generalizable results
- Census data





Big data

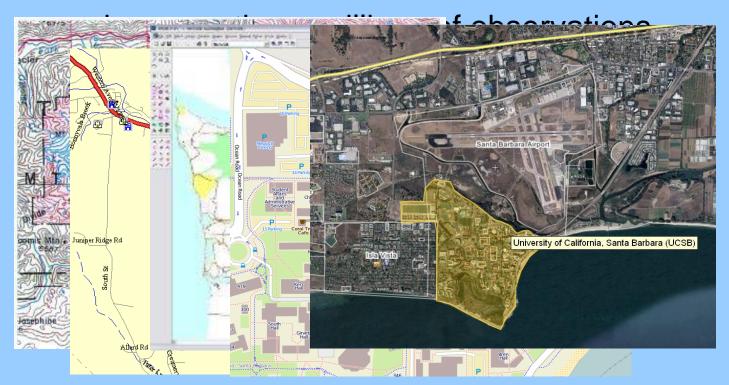
- The Three Vs
 - volume, variety, velocity
- No sampling scheme
 - samples often self-identified
- No generalizability
- No metadata
- No quality control
 - though quality can be excellent
 - more up-to-date





Traditional geographic information

- Maps, atlases, globes
 - highly synthesized, compiled, abstracted
 - often rich quantitative attributes







Hidden synthesis

- By experts in traditional authoritative production of geographic information
 - the process by which observations are synthesized into statements about points, polylines, or polygons is typically hidden
 - no provenance





The new synthesis

- Software
- Actions of volunteers
- Disparate purported facts of varying quality and reliability
- How to harden?





The crowd solution

- Linus's Law
 - the more eyes to review, the more accurate
 - works for popular facts
- Corroborating reports
 - but how do we know the information is the same?
 - distinct georeferences
 - distinct descriptions
- Geographic facts may be obscure
 - little-known areas of the world
 - or not so obscure

World / USA / California / Isla Vista , 2km from center

Glen Annie Golf Course (Goleta)

405 Glen Annie Rd. Santa Barbara, CA 93117 (805) 968-6400

www.glenanniegolf.com/golf/proto/glenanniegolf/

Glen Annie Golf Club is a championship golf course with first class amenities situated in the rolling foothills of scenic Santa Barbara. This challenging golf layout is enhanced by breathtaking panoramic views of the Pacific Ocean and Channel Islands and is always maintained with the highest standards.

...and I'm a Mormon I'm Bruce Summerhays. I'm a pro golfer, a husband, & I'm a Mormon. youtube.com/mormon

This article is protected. Category: golf course

Address: Glen Annie Road, 405

Permalink to this place





Coordinates: 34°25'11"N 119°52'38"W





The social solution

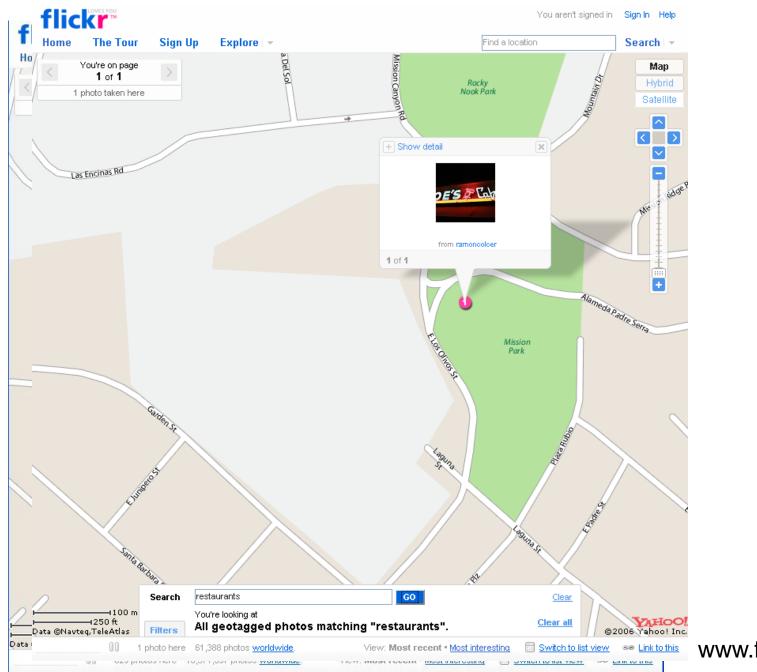
- Who can be trusted?
- A hierarchy of moderators and gate-keepers
 - all volunteered facts referred up the hierarchy
- A social structure
 - promotion based on track record
 - heavy, accurate contributors promoted
 - e.g., Wikipedia, OSM
 - top levels of Google MapMaker reserved for Google staff





The geographic solution

- How can we know if a purported geographic fact is false?
 - because it violates the rules by which the geographic world is constructed
 - the syntactic rules
 - compare language rules, the sentence structure of English
- What are those rules?
 - essential, fundamental geographic knowledge



www.flickr.com

Angle larger than 30 degrees







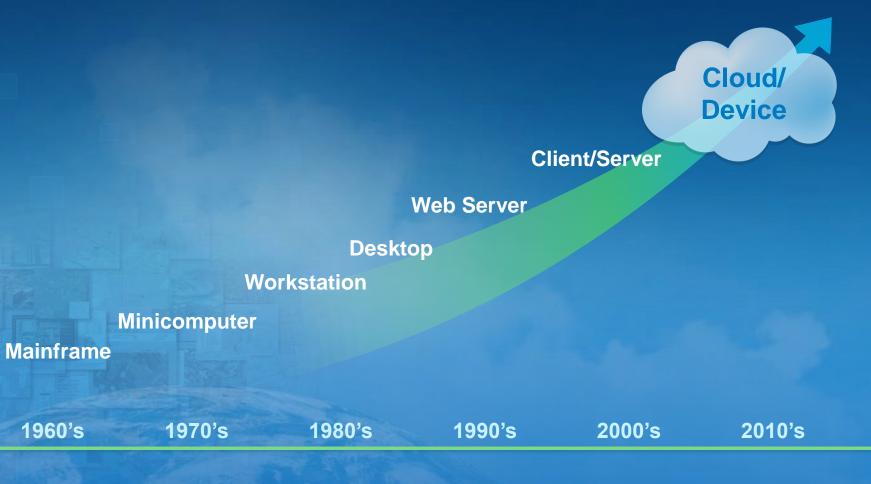


Formalizing geographic knowledge

- To enable automated triage of asserted facts
- To enable automated synthesis
 - into products that more closely resemble the traditional ones

GIS Is Transforming Into a Platform

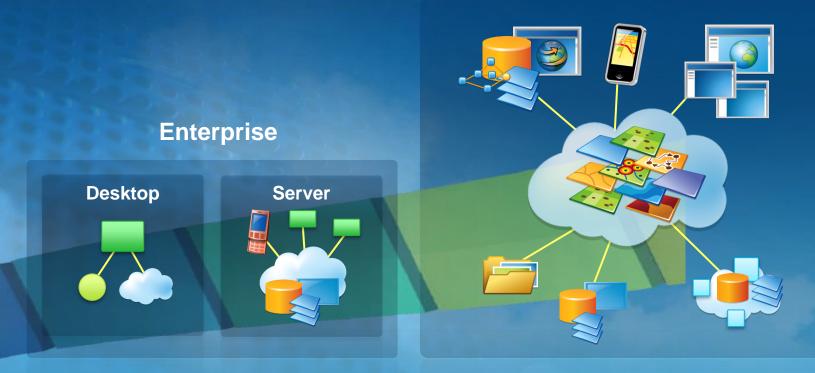
Integrating Software and Services



This New Platform

Connects and Leverages Existing GIS Investments

Pervasive



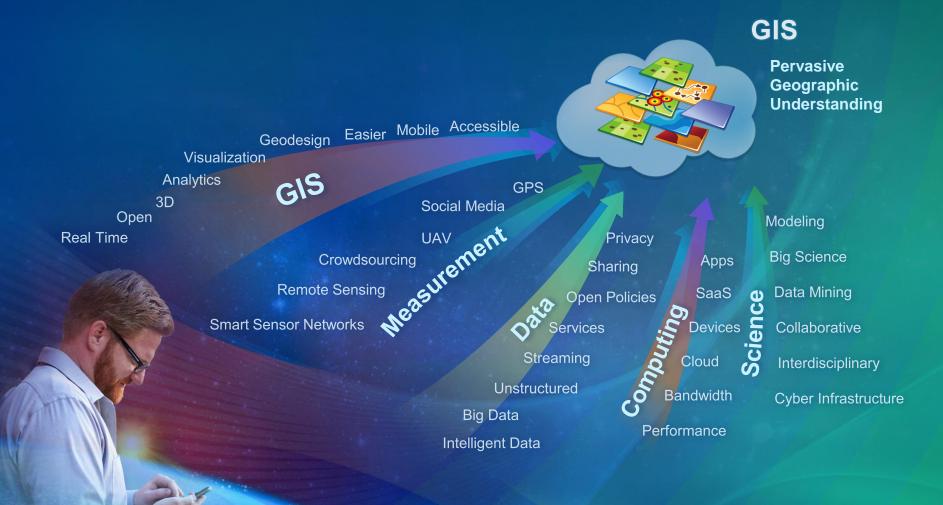
Cloud

Providing Mapping and GIS As a Service



To the Entire Organization

This Platform Leverages Many Trends



Enabling Pervasive Access

Integrating Traditional GIS with a Whole New World of Apps



Enabling New User Experiences

🗉 🗀 Land Records

- Parcel Boundary
- Parcel Lines
- E Line Length -- Parcel Lines
- Subdivisions
- Subdivision Text
- Acreage Text
- Dimensions
- Easement Text

🗉 🗀 Administrative

- County Boundary
- City Limits
- OverLayZones
- □ I LandUse2004
- 🗆 🖾 Landuse2009
- Future Land Use Plan
- Voter Precincts
- Fire Fee Districts
- 🗆 🖾 TownShip
- Elementary School Districts
- Middle School Districts
- High School Districts
- Agricultural District
- Sanitary District
- Postal
- Jurisdiction Text
- 🔲 🖾 Zoning
- IM NC House Districts
- Electoral Districts
- Voting Tabulation District







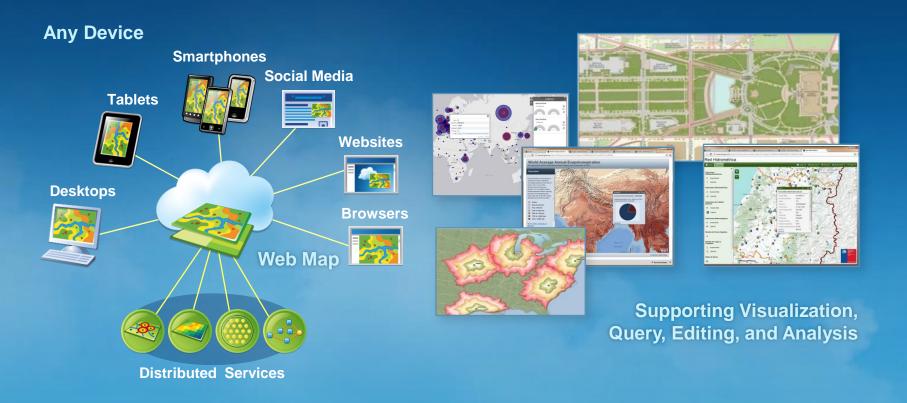
The Platform Integrates All Types of Geospatial Information



Using Web Maps to Normalize the Information . . .

Web Maps Are Fundamental

Providing a New Medium for Organizing and Publishing



Making Geographic Information Available Anywhere

This Platform Transforms Organizations

Breaking Down Barriers Between Workflows, Disciplines, and Cultures



Enabling Collaboration, Sharing, and Holistic Approaches

GIS Is at a Major Turning Point Becoming a Platform



Enabling Wide Scale Access and Use of GIS





Summary

- Big Data is relevant to GIS:
 - in the soft stages of science
 - in solving time-critical problems
 - in spatial prediction
- Big Data requires a change of scientific perspective
 - science driven by data rather than theory
 - all the data, not just the best data
 - prediction as a legitimate activity





Summary (2)

- We need to develop ways to harden Big Data

 at electronic speed
- Synthesis may be the most important activity in GIScience in the future
- GIS is becoming a platform
 - an integrated set of Cloud services
 - ubiquitous access across all devices
 - making it easy to develop new applications
 - but with many open questions about privacy, data management