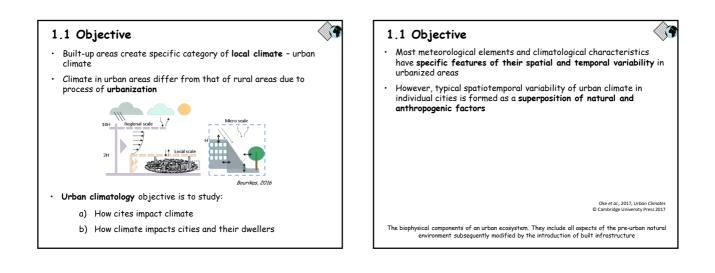



Department of Geography Petr Dobrovolný

### Outline

- 1. Motivation to study urban climates, historical overview
- 2. Main factors controlling urban climate (UC), UC scales, layers, energy balance
- 3. The climate of Brno as an example (data, methods, main outcomes)
- Urban heat Island (UHI), UHI types, atmospheric UHI, UHI 4. intensity
- 5. Urban Remote Sensing, surface UHI
- 6. Precipitation in urban areas
- 7. Spatio-temporal variability of other meteorological elements in urban areas
- 8. Local climate zones
- 9. Urban Climate Modelling
- 10. Urban adaptation to climate change

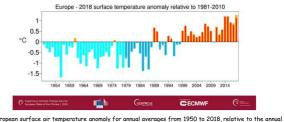


# 1.1 Objective

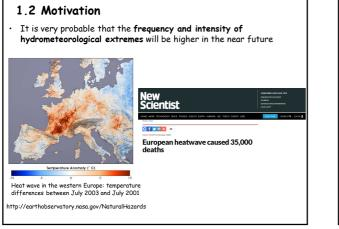


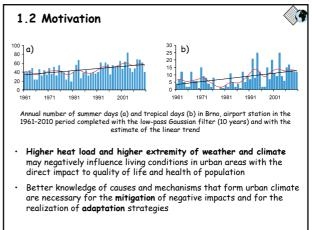
### 1.2 Motivation


- Over the last 200 years, the global population has increased sevenfold and the fraction of the people living in urban areas increased from 3% to 50% (UN, 2015)
- Importance of urban climate studies increase in recent decades due to global climate change



European surface air temperature anomaly for annual averages from 1950 to 2018, relative to the annual average for the period 1981-2010. Data source: ERA5 (dark blue and red, starting 1979) and E-OBS (light blue and yellow). Credit: Copernicus Climate Change Service (C3S)/ECMWF/KNMI.







4

# 1.3 History

- · 21th century
- concept of Local Climate Zones
- urban climate modelling (WRF, MUKLIMO\_3D, ENVIMET)
- mitigation
- practical realisation of adaptation strategies



• www.urban-climate.org/

#### 1.4 Future prospects

- 'reducing solitudes' in urban climatology
- $\cdot$   $\,$  improving scientific knowledge (the urban effect on precipitation)  $\,$
- to overcome the paucity of information on the rapidly growing cities of the less prosperous regions
- rapid advances in sensor technologies

# 1.5 Definitions

Oke (2006) described the evolution of urban climatology using eight modes of investigation or practice:

- Conceptualisation
- Theorisation
- Field observation
- Modelling
- Model evaluation
- Application in urban design and planning
- Impact assessment (post-implementation)
- Policy development and modification.

### 1.5 Definitions

**Urban climatology** is concerned with the study of the climate effect of urban areas and the application of the knowledge acquired to the better planning and design of cities.

Descriptive climatology

Despite the accumulation of evidence (e.g. on the urban air temperature effect), much of it was specific to particular places and used distinct methods that made generalisations difficult.

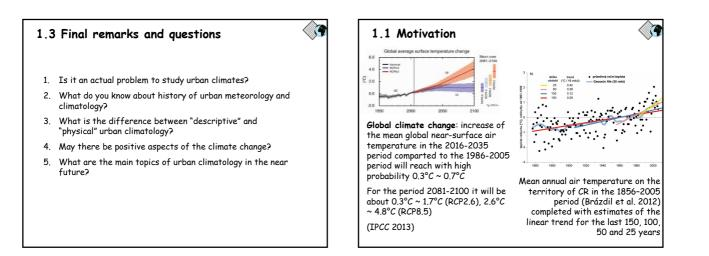
 $\Delta T_{U-R(\max)} = 2.96 \log P - 6.41$ 

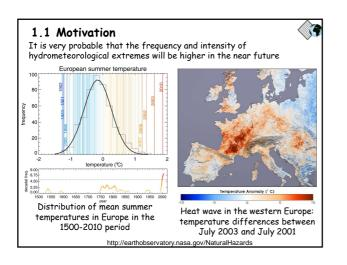
Physical climatology

Adopts a quantitative and systematic approach to research. Its the most common expression was formulation of the surface energy balance in cities.

$$Q^* = Q_H + Q_E + Q_G$$

The research focus was shifted from **describing effects** (responses) to seeking their cause (**processes**).





# 1.2 Definitions

Problem of appropriate measurement devices and methods Development of models (physical, numerical)

quasi-experiments that could be replicated.

More realistic descriptions of land cover

Better characterisation of the city structure: material properties, geometry (SVF), and functions (traffic)

$$Q^* + Q_F = Q_H + Q_E + \Delta Q_S + \Delta Q_A$$

The hierarchy of climate scales (categories) from global to regional to meso-scale to local to micro-scale

Concept urban - rural - regionally different, pays for midd latitudes Rural mostly does not mean natural but managed natural

