Mapové zdroje přednáška č. 5 3. listopadu 2021

Prof. Dr. Milan KONEČNÝ

- 1. GEO a GEOSS
- 2. Global Map Globální mapování
- 3. Geospatial Data Infrastructure Geoprostorová datová infrastruktura
- 4. Digital Earth Digitální (planeta) Země
- 5. Future Earth Budoucí Země
- 6. Naše projekty (viz. Přednáška č. 5)

GEO, GEOSS

Milan KONECNY

Introduction: responding to global challenges

Scientific understanding of the Earth system and its physical, chemical and biological components continues to improve every year. But *more data is urgently needed for monitoring trends and predicting* how physical and ecological systems will evolve.

As humanity places ever greater demands on the Earth's resources over the coming years and decades, a greater ability to understand global change and predict how natural systems will respond to human activities and policies becomes ever more vital.

Recognizing the need for better environmental information, political leaders at the 2002 World Summit on Sustainable Development in Johannesburg called for urgent action on **Earth observation**.

Earth observation summits in Washington, Tokyo and Brussels and declarations by three of the annual Group of Eight (G8) summits built on this momentum.

Acting on a clear international consensus, ministers established GEO in 2005 with a mandate to build a Global Earth Observation System of Systems, or GEOSS.

The cross-cutting data, decision-support products and end-to-end information services

that are increasingly available through GEOSS are improving the ability of governments to promote "green" economic growth, manage natural ecosystems and resources, ensure food security for a global population that may reach nine billion people by midcentury,

respond more effectively to disasters, and address climate change, biodiversity loss and other global challenges.

Co je end-to-end?

End-to-end popisuje proces, který pečuje o systém nebo službu od začátku do konce a poskytuje kompletní funkční řešení, obvykle bez nutnosti získávat cokoli od třetí strany.

Často se to týká **dodavatelů** (vendors), kteří dokáží projít projektem od začátku do konce a dodají vše potřebné k vytvoření funkčního řešení – ať už jde o hardware, software, práci, písemné materiály a postupy.

End-to-end řešení také dodržují filozofii, která eliminuje co nejvíce středních vrstev nebo kroků, což pomáhá optimalizovat výkon a efektivitu podnikání. Nejčastěji se používá v sektoru informačních technologií (IT).

GEOSS 10-Year Implementation Plan



Agriculture.

The Global Agriculture Monitoring Community of Practice has attempt to establish a **Global Agricultural Monitoring System of Systems.**

The GEO Joint Experiment on Crop Assessment and Monitoring (JECAM) has established seven pilot sites around the world to assess common data standards, cropland modeling methods, and future Earth observation requirements.

The Societal Applications in Fisheries & Aquaculture using Remotely Sensed Imagery (SAFARI) project has identified and promoted urgent actions to strengthen the application of satellite information to fisheries and aquaculture research and management.

Biodiversity.

Established in 2007, the GEO Biodiversity Observation Network (GEO BON) consists of dozens of government agencies and intergovernmental and international organizations.

Based on a regularly updated implementation plan, GEO BON coordinates the gathering of data and the delivery of information. One of the first products was the *Continuous Plankton Recorder Survey*.

Other information Products based on GeoBon:

visualization tool for African protected areas and a number of directories of global datasets on freshwater biodiversity and ecosystems.

GEO BON's role and importance have been recognized by the Convention on Biological Diversity, which has also requested that it prepare an *evaluation of existing observation capabilities* relevant to the targets contained in the Convention's Strategic Plan for 2011-2020.

Climate.

The GEO Global Carbon Observation and Analysis System is now bringing together systems and experts that monitor carbon flows on land, in the oceans and in the atmosphere.

Particular progress has been made on *establishing a* Forest Carbon Tracking system, which has established at least 10 national or regional "demonstrators" with support from a coalition of governments and institutions.

Other important progress includes continued outputs by major data-reanalysis projects based in Europe, Japan and the USA; reinvigoration (znovuoživení) of efforts to reprocess various data, especially from space, into climate data records;

The 2010 update of the Global Climate Observation System (GCOS) Implementation Plan; the World Climate Research Programme's (WCRP) launch of two major modeling experiments (CMIP5 and CORDEX) to provide decade- and century-long climate predictions on global and regional scales; outputs from an intensive research programme to improve seasonal prediction worldwide; and the invigoration of the ClimDev Africa project with a \$30 million grant from the African Development Bank.

Disasters.

A number of operational systems for supporting disaster response have made steady to strong progress. Collaborative "Supersites" have been established so that the scientific community can monitor and analyze volcanoes and earthquakes more rapidly and effectively; for example, Supersites have improved assessments of recent earthquakes in Haiti, China and Chile.

SERVIR (SERVIR – a concrete example of societal benefit that already is being achieved through coordinated earth observation, monitoring and forecasting).

SERVIR provides mapping for disaster response and has assisted countries in Central America and the Caribbean to respond to hurricanes, earthquakes and other extreme events;

SERVIR is now in the process of expanding its support to other regions, notably Africa and the Himalayas.

Other advances include the development and contribution to GEOSS of global, regional and national early-warning and detection systems for forest fires;

improved access for GEO Members to the International Charter on Space and Major Disasters and the satellite data it provides for countries of South East Asia and Latin America and, soon, Africa; and ongoing observations and reports on floods, landslides and other disasters by Sentinel Asia.

Showcase: Better knowledge about geohazards

The Geohazard Supersites initiative is a global scientific collaboration that aims to improve scientific understanding of the risks of earthquakes and volcanic events in selected regions. The Supersites currently being addressed are L'Aquila, Chile, Etna, Haiti, Istanbul, Los Angeles, Naples (Vesuvius), Seattle/Vancouver and Tokyo.

The geohazard community is also working on establishing an earthquake Supersite for the disastrous 2008 earthquake in Wenchuan, China, to better understand China's worst disaster in the last 30 years.

The Supersites partnership consists of the providers of ground-based geophysical data, such as seismic and GPS data; space agencies, which provide satellite radar and other Earth observation data; along with scientists and decision makers who use and analyze these data.

The initiative provides a cyber-infrastructure platform with a single web entry point that allows fast, easy and free-of-charge access to a complete satellite and ground-based geophysical data set derived from diverse sources and geophysical disciplines.

The Supersites complement the International Charter on Space and Major Disasters, which provides imagery for search and rescue operations.

Ecosystems

- Ecosystems. GEO has made important progress on developing a standardized, robust and practical classification and map of global ecosystems for terrestrial, marine, and freshwater environments.
- Ecosystem maps for South America, the US and Sub-Saharan Africa have been completed and are available as a framework for both researchers and managers. Global tree cover maps at 250m resolution are developed, and nearly
- 14,000 Landsat samples "from" 1990, 2000, and 2005 are being analyzed to detect changes in forested area
- for the benefit of forest resource managers.

Other ecosystem mapping projects continue to advance, such as

one on ecosystem vulnerability to climate change, which includes the vulnerability of sea basins

(notably the EnviroGRIDS project on the Black Sea) and of mountain regions.

Energy

 A number of data bases providing information on solar resources have been developed, including

the European Solar Radiation Atlas, SoDa and Envisolar; efforts are ongoing to make these data bases fully comparable.

A service for siting solar power plants has been established to provide data on time-averaged values

of solar irradiance from which basic economic assessments can be made; in particular, the service supports the site selection process for large solar energy systems such as photovoltaic installations placed on open land.

The EnerGEO project is using satellite data and environment and energy models to make a global assessment

Of the current and future impact of the exploitation of energy resources on the environment and on ecosystems.

Other energy initiatives, such as those for wind power and carbon-capture-and-storage, have been launched.

Health

 Working through local, regional, and international partners, the GEO community is developing a

portfolio of services to help decision-makers use Earth observation data and information to prevent diseases and improve public health.

Some of these services involve supporting a meningitis vaccination and control effort in Africa (MERIT) by linking forecasts of an extended dry season in the Sahel with disease outbreaks;

monitoring global atmospheric mercury to establish a forecasting and alert system on health problems Related to mercury;

providing air-quality forecasts using on-the-ground monitoring stations, currently for 300 US cities, Shanghai (China), and soon for other cities; and using open-source software and space imagery to track potential outbreaks of epidemics.

Water

- GEO has advanced the integration of observations from satellites and in-situ instruments, strengthened collaboration within and between the water research and management communities, and promoted capacity building.
- The Asian Water Cycle Initiative has boosted regional cooperation on water monitoring, and the model is now being extended to Africa. The Latin American & Caribbean Community has launched a capacity building program to demonstrate the value of Earth observations in water resource management and to
- develop tools for applying remote sensing data.

The North American Drought Monitor has generated improved regional drought assessments.

The United States and Canada have inaugurated pilot drought monitoring test bed projects as a first step towards a Global Drought Early Warning System.

The TIGER program is realizing improvements in the use of Earth observation data for water-resources management in Africa. The Coordinated Energy and water cycle Observations Project has improved access to integrated observational and model data through 50 reference sites around the world.

Weather

Weather monitoring and forecasting, which is traditionally the most mature sector for operational information based on Earth observations, continues to make important advances under the leadership of WMO.

Collaboration through **GEO** has focused on improving the prediction of severe weather conditions. In particular the THORPEX Interactive Grand Global Ensemble, or TIGGE, has advanced its goals of improving the accuracy of high-impact weather prediction.

Based on ensembles containing more than 100 model outputs, TIGGE aims to make predictions available to decision makers in user-friendly formats with minimum time delay.

The next step is to develop a common toolbox that can be used to develop probabilistic tropical-cyclone warning

services, extreme-precipitation forecasts and other products.

Critical next steps for seeing GEOSS through to the end of the GEOSS 10-Year Implementation Plan for 2005 – 2015 and beyond were:

- Continue to engage policymakers and managers in using and guiding GEOSS. The true value of GEOSS:
- is its ability to support decision-making. As a key user group, senior policymakers can help to

 ensure that GEOSS addresses the UN's Millennium Development Goals/now Agenda 2030 and other priority issues facing the global community.

- Ensure that environmental experts come to consider GEOSS and its Common Infrastructure
- as a unique and essential tool for accessing Earth observations.
 Strong, high-level support from
- governments and leading organizations is vital for maintaining the momentum generated by GEO and
- ensuring that GEOSS becomes recognized as a vital infrastructure that serves the global public good.
- Building the capacity of users to exploit GEOSS is also essential.

- Establish a governance structure for the post-2015 period. Early guidance in Beijing will help to
- ensure a smooth transition to a longer-term approach to global cooperation on Earth observation.

Operational View



Develop a longer term strategy for sustaining GEOSS by attracting resources from public and

private sources, supporting capacity-building, strengthening national Earth observation programs,

maintaining the GEOSS shared architectural and information infrastructure components, and nurturing the collective spirit.

How users access GEOSS data and information via the GEO Portal

- The "GEOSS Common Infrastructure" consists of a dedicated web portal, a clearinghouse for
- searching data, information and services, and a registry containing information about GEOSS. It
- provides a "one-stop shopping" portal to help the users of Earth observations access and search
- for information more easily. After almost two years of development, in July of this year the GEO
- community formalized the arrangements by which leading institutions will operate and sustain
- the GEO Portal and its underlying clearinghouse and registry.

Making the System of Systems interoperable

- The observing, modelling and other systems that contribute to GEOSS must be interoperable so that the data and information they generate can be used effectively. The Committee on Earth Observation Satellites is promoting interoperability through the Virtual Constellations concept.
- Another initiative seeks to integrate via the Sensor Web approach, while yet another aims to facilitate model interoperability and access via the Model Web concept. The World Meteorological Organization Information System (WIS) uses interoperability standards that are also specified in the GEOSS 10-Year Implementation Plan; this enables GEOSS and WIS to leverage each other's components to their mutual benefit.

Advocating for sustained global observing systems

- To achieve its goal of providing integrated information on the entire Earth system, GEOSS depends
- on the health and vitality of major global observing systems. For this reason, GEO actively advocates
- for sustaining major observing systems for climate, oceans, land, weather and polar regions.

Four major UN-sponsored global observing systems provide a critical underpinning for GEOSS. They are the:

- The Global Climate Observing System (GCOS),
- the Global Ocean Observing System (GOOS),
- the Global Terrestrial Observing System (GTOS) and,
- the WMO Global Observing System (GOS).

Their work is complemented by the International Polar Year 2007-2008 (IPY) legacy project, with a focus on the cryosphere, and the Global Geodetic Observing System (GGOS).

Strengthening the linkages amongst these systems and raising their overall visibility will support the efforts of researchers and decision makers in all nine of the GEOSS societal benefit areas.

Establishing the GEONETCast Global Data Dissemination System

Reliable access to environmental data is critical for decision making. GEONETCast assures this

access by broadcasting data from dozens of leading data providers to decision makers around the world.

The data are transmitted via advanced communications satellites to thousands of low-cost, off-the-shelf receivers.

GEONETCast also provides dedicated training and alert channels for capacity building and risk reduction, particularly in developing countries.

Protecting radio frequencies for Earth observations

 Growing demand on radio spectrum by telecommunications, the automotive industry and other users of radio frequencies has raised the specter of competition over limited bandwidth.

GEO members are therefore continuously working through national and international bodies in charge of frequency management to ensure the long-term availability of frequencies for terrestrial, oceanic, air-borne and space-based observations. This is absolutely vital to the success of GEOSS.

Implementing the GEOSS Data Sharing Principles

Recognizing the importance that full and open access to data has for the success of GEOSS, the GEOSS 10-year Implementation Plan established a visionary set of Data Sharing Principles.

These Principles aim to ensure that the data and information developed and disseminated through GEOSS yield significant benefits for a broad range of users around the world.

Over last years, substantial progress has been made, not only in reaching a consensus on how best to implement the Data Sharing Principles,

but also in demonstrating how full and open data sharing can help the GEO community to achieve its goals in the nine societal benefit areas.

From observations to information products and services

Observation data provide great value, but combining data from different sources and then analyzing and modelling them can greatly enhance their usefulness for decision making.

GEO has made significant progress in bringing together many diverse datasets and engaging scientific and technical experts to generate this added value.

Continuing progress will require more and more agencies and organizations to work together to adopt common standards for integrating and analyzing all types of data.

Promoting "data democracy" around the world

The term 'data democracy' was coined in 2008 by the South African Council for Scientific and Industrial Research (CSIR) as the title of a special project during its year as Chair of the Committee on Earth Observation Satellites (CEOS).

It has since become a mantra among research and development communities in the Earth observation domain.

In 2009, Data Democracy was approved as a new GEO Task in the framework of GEO's work on capacity building, infrastructure development and technology transfer.

The data democracy theme calls for:

- Unhindered access to Earth observation information;
- Reliance on Open Source Software and open systems;
- Recognition of the realities of bandwidth limitations in many developing countries; and
- Promotion of locally initiated cross-border collaborative projects and intensive capacity building and training programs.

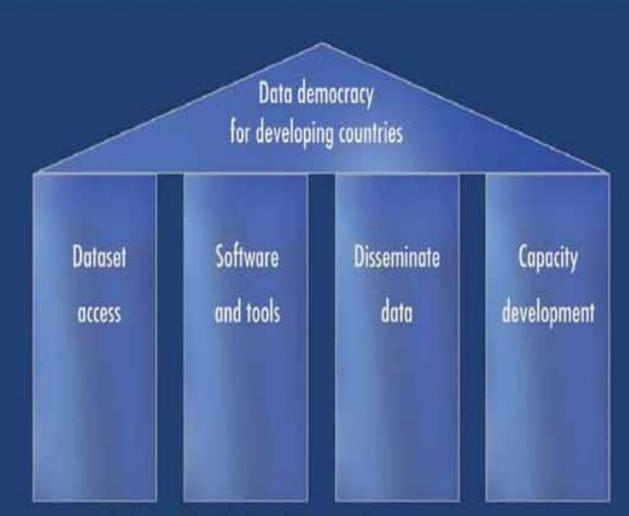


Figure 1: The four pillars of data democracy

Building a Global Earth Observation System of Systems (GEOSS)

5th Jubilee International Conference

on Cartography & GIS

Barbara J. Ryan Director, GEO Secretariat

16 June 2014 Varna, Bulgaria



A Global, Coordinated, Comprehensive and Sustained System of Observing Systems



GEO Objectives

- Improve and Coordinate Observation Systems
- Advance Broad Open Data Policies/Practices
- Foster Increased Use of EO Data and Information
- Build Capacity

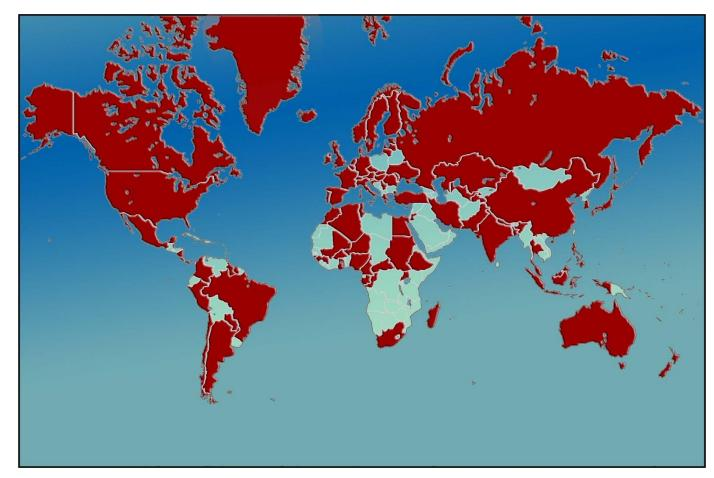
Created in 2005, to develop a coordinated and sustained Global Earth Observation System of Systems (GEOSS) to enhance decision making in nine Societal Benefit Areas (SBAs)

GEO today:

91 Members

77 Participating

Organizations



77 Participating Organizations

















































Convention on **Biological Diversity**







































DANTE









IUGS













ACMAD



G Geodesy









EUMETNET



CATHALAC2



EUMETSAT









A broad Commercial Sector spans the entire information value chain

Data providers











Value-Added providers







Downstream users











Ecosystem Classification & Mapping

(Australia, Austria, Brazil, Canada, China, EC, Italy, Paraguay, USA, RCMRD, UNESCO)













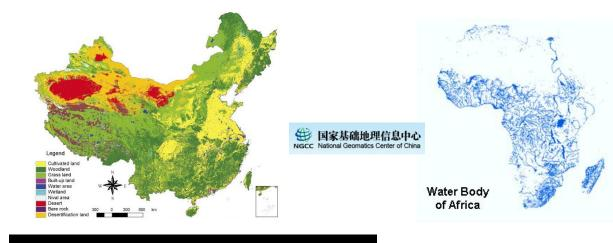




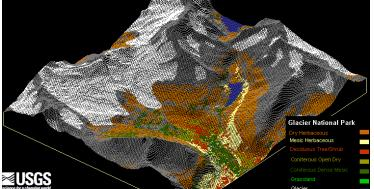
- * SHARE mountain stations operational
- * All ecosystem mapping data available; DataCORE
- * New maps of growing season
- * Atlas of 40 Chinese World Heritage Sites
- * Decision-making support: ABCC program


Advanced Land-Cover Products

(Canada, China, EC, Greece, Japan, Netherlands, Nigeria, Spain, Sweden, UK, USA, Spain, EEA, ESA, GTOS, ISPRS)



- * Global 30m products
- * Major land cover types (eg. wetland)
- * Independent validation databases
- * Global Land Cover Portal
- * Growing int'l consensus






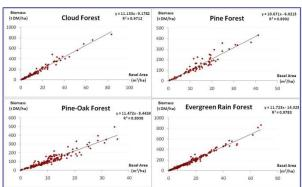


Global Forest Information System

(Australia, Canada, Japan, Norway, USA, CEOS, FAO)

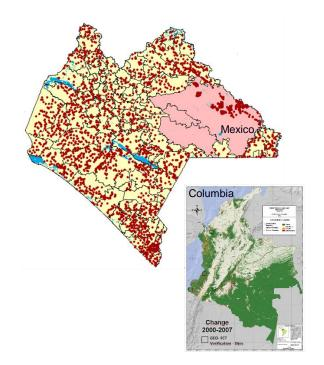
Rapid Carbon Appraisal Inventories





In-situ forest measurements

2011 field campaign: 3,000 samples



- * Forest Carbon
 Tracking ongoing
- * Demo in 12 countries (Congo)
- * Coordinated space data acquisition
- * In-situ validation
- * Regional capacity building growing (US Silvacarbon)

Global & Local Urban Footprints (China, EC, Germany, Greece, Italy, Pakistan, USA)

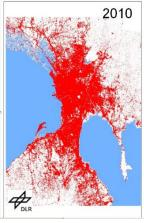






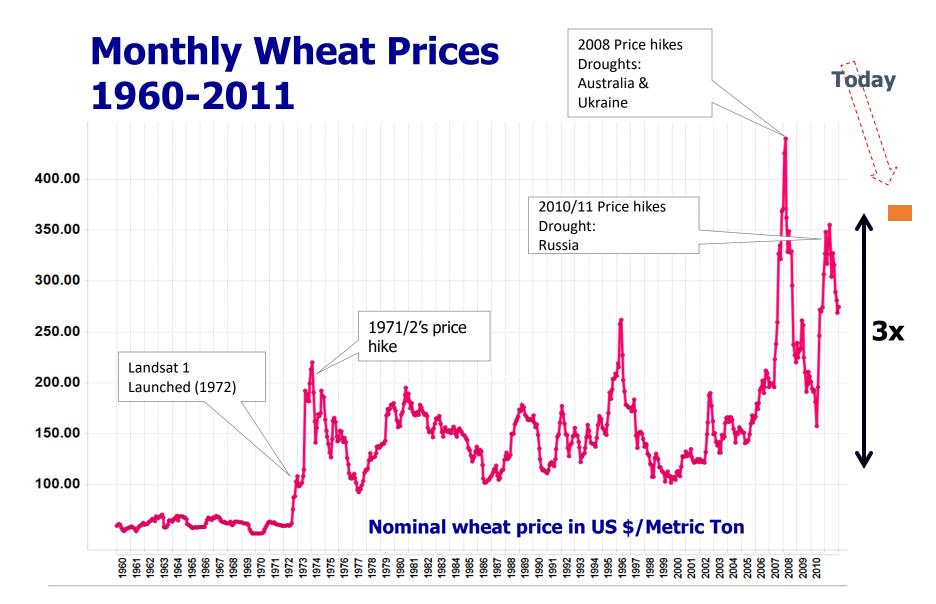








- * 35-yr evolution of 26 mega-cities
- * Global night-time lights for 2012
- * Urban Heat Island patterns
- * Over 3'700 cities mapped using ASTER (15m)





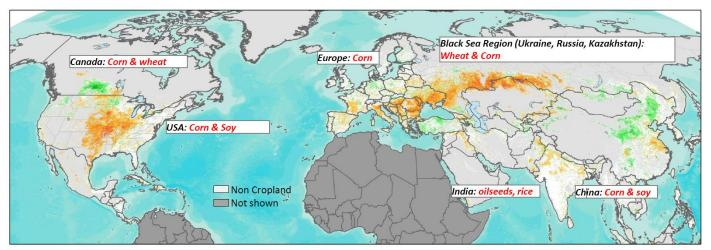
Crop Information for Decision-Making

(Canada, China, EC, France, Japan, Kazakhstan, India, Mexico, Russia, USA, CEOS, FAO)





Northern Hemisphere NDVI Crop Anomaly, August 13th, 2012



Crop NDVI Anomaly

-0.4 0 0.4

Worse than normal Better than normal


Observed highlights:

- Drought conditions persist in US, south eastern
 Ukraine, Russia, and Kazakhstan, with slight
 improvement in some areas in northern Kazakhstan
- Rains in India mitigate dry conditions

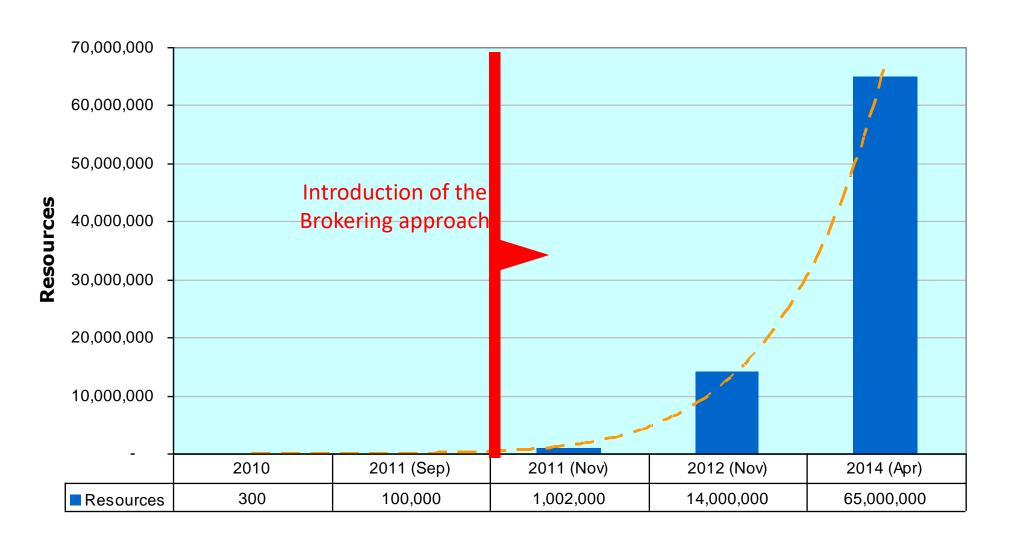
* GEOGLAM part of G20 Action Plan on Food Price Volatility

GEOGLAM

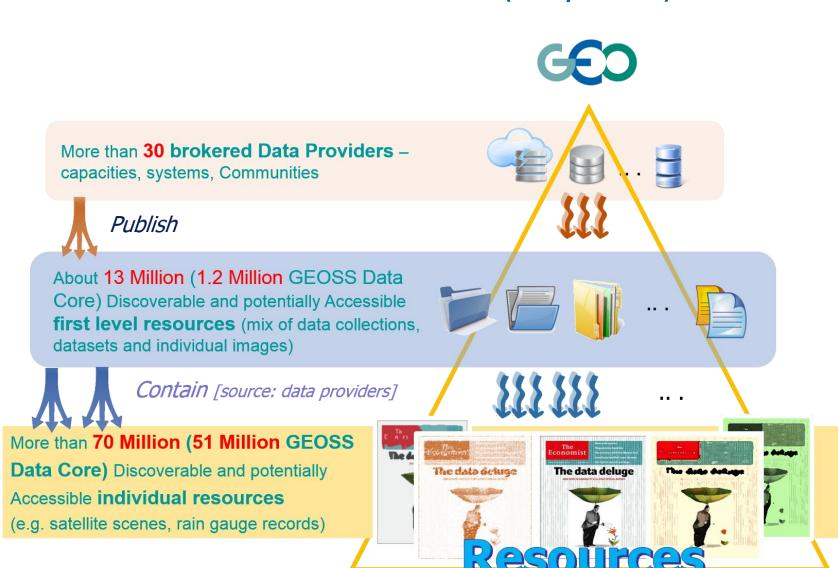
- * New crop outlook
- * Rice crop monitoring
- * Draft space strategy

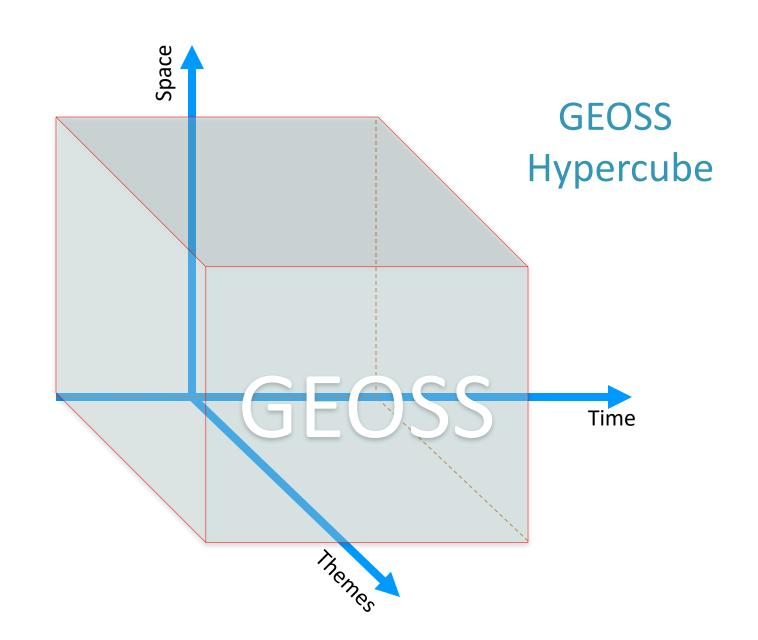


GEOSS Resources

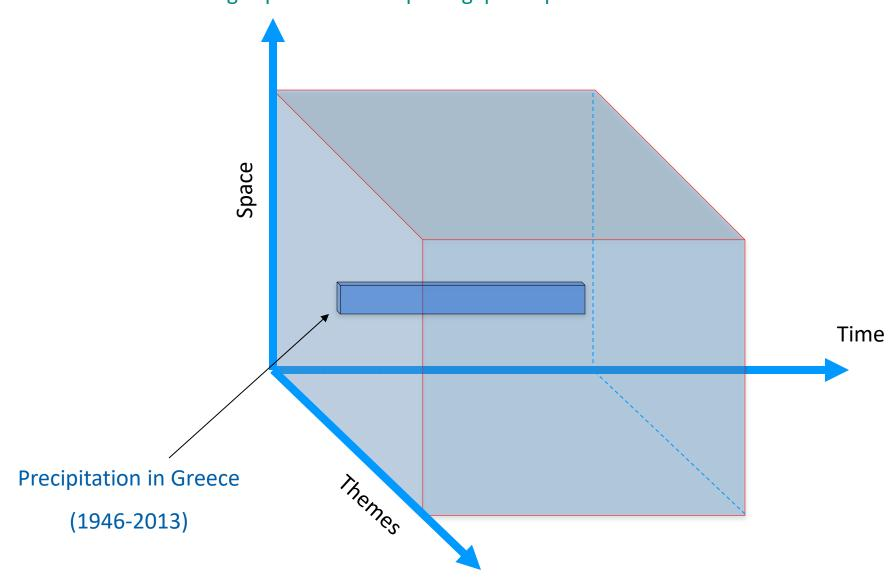


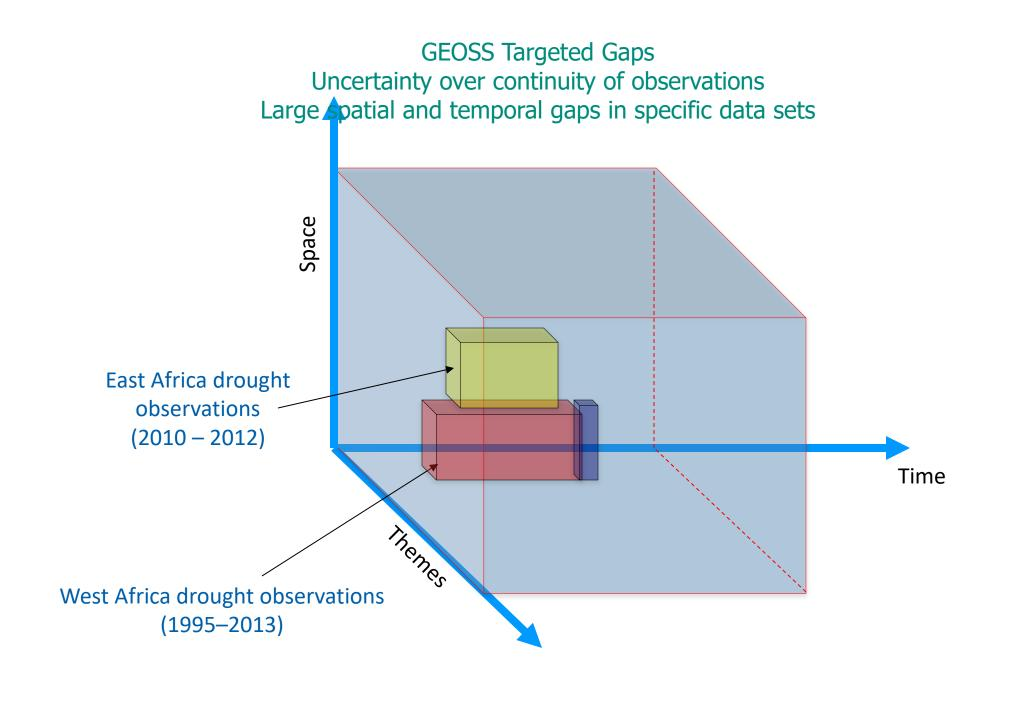
GEOSS Current Assets (May 2014)

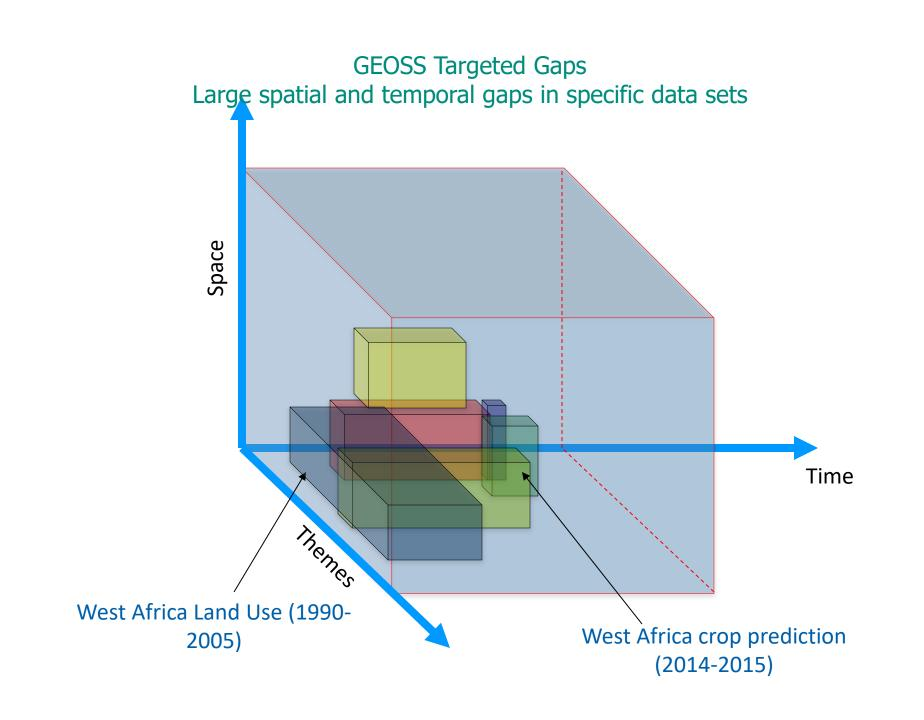


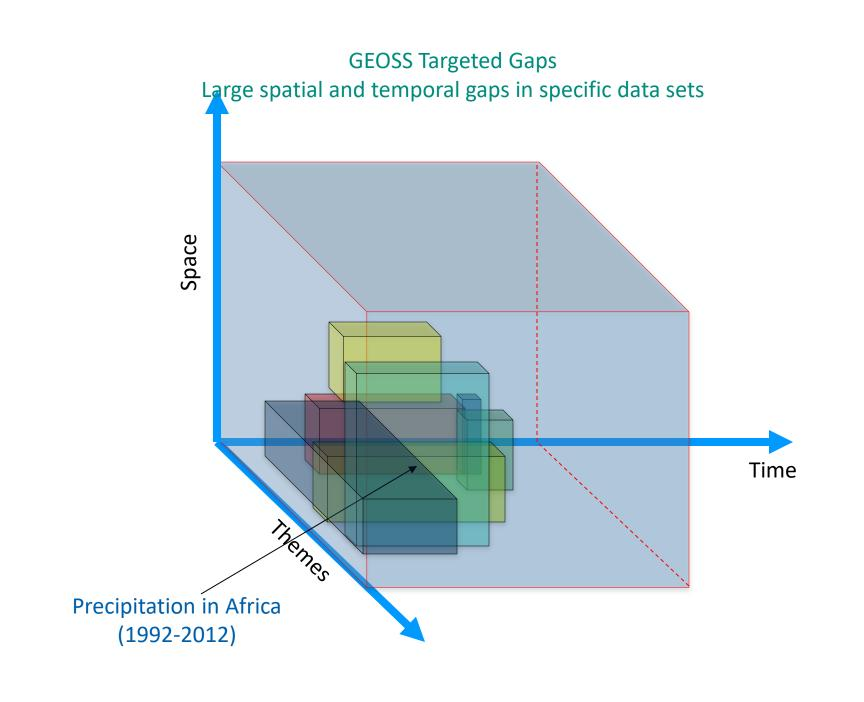


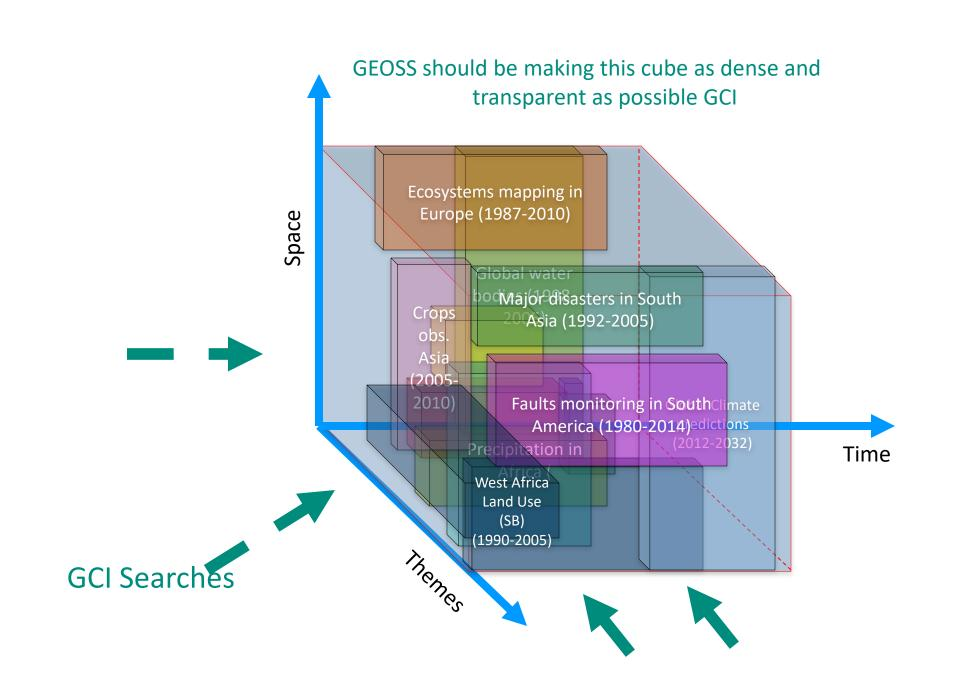
GEOSS Targeted Gaps
Large spatial and temporal gaps in specific data sets











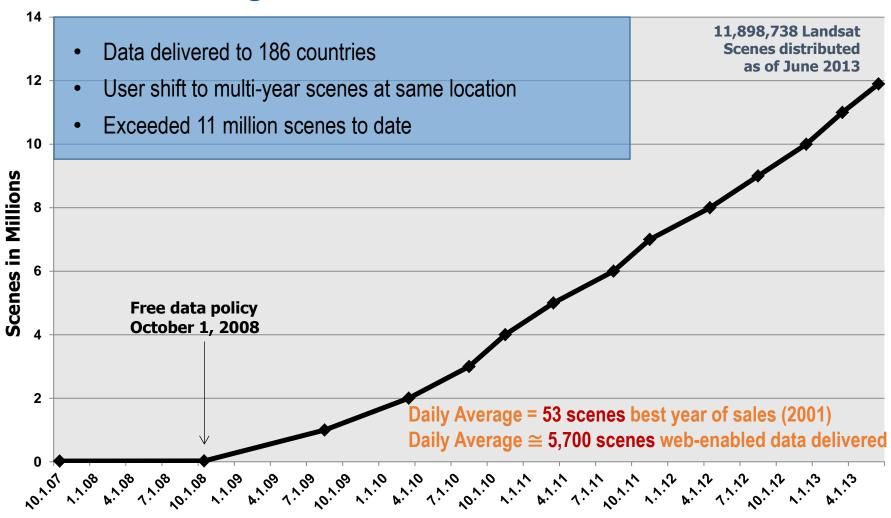
GEOSS Implementation Requires: Data Sharing Principles

Full and Open Exchange of Data

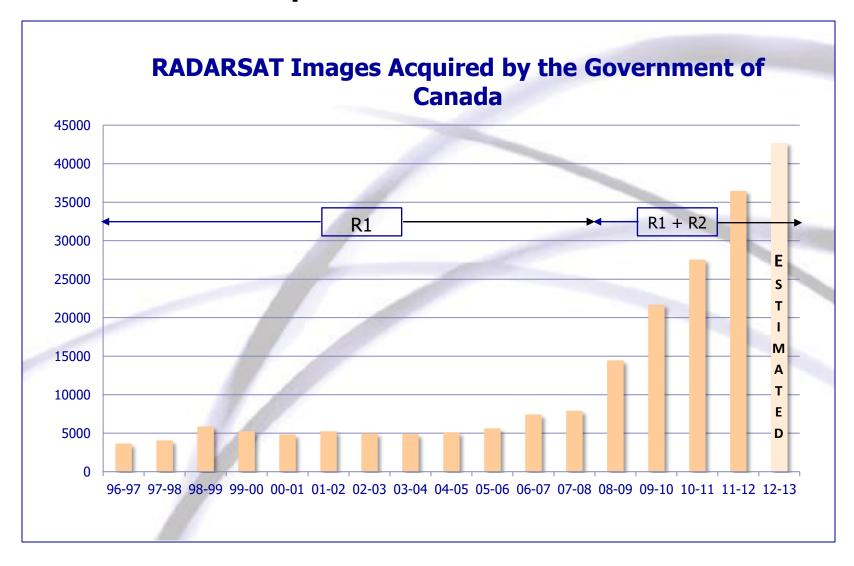
 Data and Products at Minimum Time Delay and at Minimum Cost


Free of Charge or Cost of Reproduction

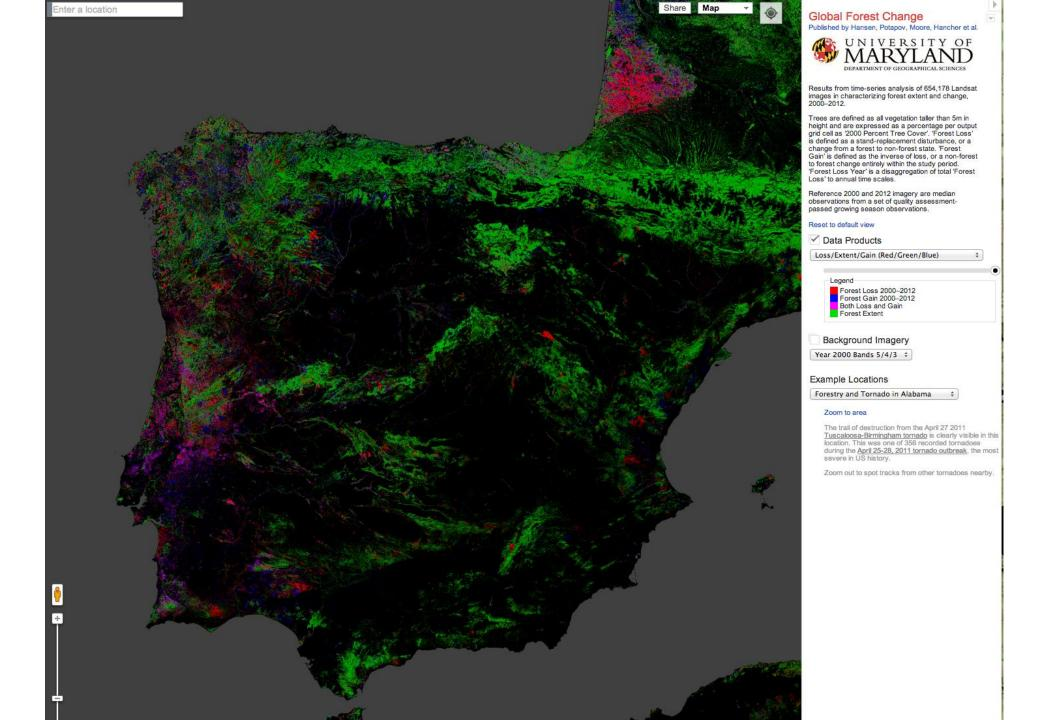
Increasing Demand for Free Landsat Data



Canada's Experience










Ministerial Guidance

- Continue improving Earth observations worldwide
- Urge the adoption and implementation of data sharing principles globally
- Advance the GEOSS information system
- Develop a comprehensive interdisciplinary knowledge base
- Cultivate global initiatives

Summary

- Broad open data policies/practices essential for publically funded collections & must be strengthened
- Economic value in downstream elements value-added products and services
- Broader stakeholder engagement needed, including the private sector
- Strengthen policy linkages/mandates
- National, Regional and International collaboration is essential



UNLEASH THE POWER OF EARTH OBSERVATION DATA

Open worldwide to any non-commercial entity, individual or team (students, scientists and developers) wanting to unleash the power of Earth Observation data to allow us all to make smarter decisions.

Be inspired, unleash the power and win cash prizes (\$20,000 USD).

Register by Thursday, 31 July 2014 and submit Apps by Sunday, August 31 2014.

Join in www.geoappathon.org

@geosec2025

#geoappathon





GEO-XI Plenary 13-14 November 2014 Libreville, Gabon

Barbara J. Ryan bryan@geosec.org

http://www.earthobservations.org



Projekt

GLOBAL MAPPING

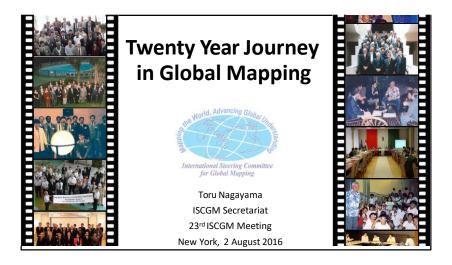
GLOBÁLNÍ MAPOVÁNÍ

2. Twenty Year Journey in Global Mapping

ISCGM Secretariat made a presentation about the history of Global Mapping Project and the proposal on the conclusion of ISCGM, at 23rd ISCGM meeting in New York on August 2, 2016.

Chapter 2 reprints this presentation material.

Reliance on Open Source Software and open systems



Contents



- Introduction of Global Mapping Project
- 2. History of Global Mapping Project
- 3. Outcome of Global Mapping Project
- Resolution and Global Map Transfer Plan

9



1. Introduction of Global Mapping Project

Global Mapping Project



- Develop reliable geospatial information (Global Map)
- Provide a tool to solve global scale problems
- Steered by ISCGM (International Steering Committee for global mapping)
- Participated by National Geospatial Info. Authorities.

Global Map: Digital geospatial info. at a scale of 1:1 million

National/Regional version: Vector (Boundary, Transport, Drainage, Population centers), Raster (Elevation, Land use, Land

cover, Vegetation)

Global version: Elevation, Land cover, Vegetation



2. History of Global Mapping Project

History of Global Mapping Project



- > 1992-1996: Establishment of ISCGM
- > 1996-2000: Toward Global Map
- > Data Release 2000-2007:
- Promotion of Data Development
- 2008-2013: Development and Release of
- Version 2 2013-2016: Facilitate the Use of Geospatial Information 2016: Conclusion of the Project

1992-1996: Establishment of ISCGM



1992

Earth Summit "Agenda21"

Proposal of "Global Mapping Concept"

93

International Workshop

"Resolution of Izumo

Conference"

Start of JICA group training course "Environment

Seminar"

Establishment of ISCGM at the Second

International

Workshop on Global Mapping

First meeting of ISCGM

Agenda21 – Earth Summit (1992)

Chapter 40: Information for Decision-Making

*Various types of data which indicate the status and trends of global environment need to be collected.



Earth Summit in June 1992: From Ministry of Environment web site (https://www.env.go.jp/)

Global Mapping Concept (1992)

through international cooperation



"In order to solve global environmental problems, what should surveying and mapping community do?"

Global Mapping Concept

Develop geospatial information (Global Map) that covers the entire globe at a scale of 1: 1 million

The First International Workshop on Global Mapping 1994 The Second International Workshop on Global Mapping 1996



- To develop and update Global Map and widely release the data
- To provide technical and economic assistance to promote developing Global Map
- To recommend establishment of International Steering Committee for Global Mapping (ISCGM)



Second Workshop in February 1996

First Meeting of ISCGM (1996)



NMOs should actively release their own geographic data sets that are necessary and effective for developing global scale data equivalent to the scale of Global Map.


- Investigate the existence of global scale data
- Assist undeveloped areas
- Investigate data specifications
- Agenda 21 follow up
- Start strategy planning



1st Meeting of ISCGM in February, 1996

1996-2000: Toward Global Map data release





Global Mapping initiative had been introduced to many people through various activities

- International Global Mapping seminars and forums
- Promotion campaigns at relevant international academic meetings and international conferences
- Coordination with international organizations

UN Special Session of the General Assembly to Review and Appraise the Implementation of Agenda 21 (Rio+5) (1997)

"Programme for Further Implementation of Agenda 21"

Necessity of global mapping was mentioned.

UN Letter of Invitation to Join Global Mapping Project (1998)

plus

Various activities of promoting the Global Mapping Project

resulted in

Rapid increase in GM Participation

12 countries (1998)→**81** countries (2000)



Release of Global Map Version 1 (2000)

• Global Map Forum 2000 Hiroshima, Japan November 2000

➤ Declaration of Release of GM Version 1

- Japan
- Laos
- Nepal
- Sri Lanka
- Thailand
- >Adoption of Hiroshima GM Declaration

2001-2007: Promotion of data development

(about 50% of the land area)



Chairperson declaring first GM release in Nov. 2000

2001 Death of Prof. John E. Estes, Chair of ISCGM Prof. D. R. Fraser Taylor assumed chair 1st Global Mapping Seminar in Kenya Johannesburg Summit (Rio+10) Esri Grant programs started. 2005 Intergraph Grant programs started. 1st Global Mapping Seminar in Senegal Global Mapping Workshop "Use of geospatial information for mitigating large scale disasters and attaining sustainable development"

Achieved releasing the data of 47 countries/regions

World Summit on Sustainable Development (Johannesburg Summit, Rio+10) (2002)

- The Adopted "Johannesburg Implementation Plan" mentions "Promotion of Initiative and Partnership for global mapping"
- A symposium "Global Mapping Partnership –Sustainable Development and Geographic Information" organized as a side event.



Johannesburg Summit in 2002 Web site of Ministry of Foreign Affairs (http://www.mofa.go.jp/mofaj/index.htm

Global Mapping Seminars in Africa (2002-2008)

- Nairobi (Kenya)
 2002/2003/2004
 58 people from 25 countries participated.
- Dakar (Senegal)
 2005/2006/2008
 28 people from 11 countries participated.

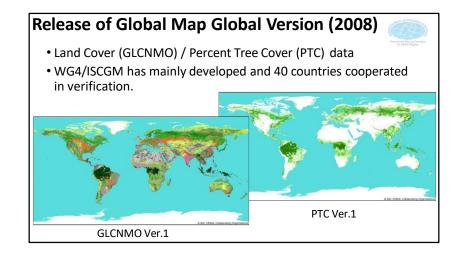


A scene from the Third GM Seminar in Dakar, 2008



26 countries / regions participated to the Project 18 countries / regions released Global Map data

2008-2013	3: Development and Release of version 2
2008	Global Mapping Forum 2008/Global Map Tokyo Declaration "Global Map Global Version"ver.1 was released.
2009	Global Map Specifications (ver.2) was adopted.
2010	First release of Global Map ver. 2 (national / regional).
2011	1st UNCE-GGIM
2012	UN Conference on Sustainable Development (Rio+20)
2013	"Global Map Global Version"ver.2 was released.



Revision of Global Map Specifications (2009)



- Innovation in geospatial information field
- Increase of Global Map data users and a change in user base
- Revision work of Global Map Specification was carried out from 2007 to 2009.

Major changes between Global Map ver.1 and ver.2

- Modification of Data Dictionary
- VPF → GML (vector data)
- Correspondence of metadata with International Standards



A scene of discussion at a workshop

Establishment of UNCE-GGIM (2011)

- UNCE-GGIM was launched as a forum for Member States and international organizations to discuss promotion of cooperation, improve interoperability, and technical transfer on global geospatial information.
- ISCGM also joined UNCE-GGIM as it had carried out the Global Mapping Project in collaboration with NGIAs of the world.
- ISCGM Advocated the GM4SD concept.



1st UNCE-GGIM, October 2011

UN Conference on Sustainable Development (Rio+20)




• A conference to follow up the Earth Summit after 20 years

274. We recognize the importance of space-technology-based data... In this context, we note the relevance of **global mapping** and...

From "the Future We Want" adopted at Rio+20






Rio+20, June 2012

Rio+20 side event "Global Mapping Seminar"

2013-2016: Facilitate the use of geospatial information



	International Transport
2013	Over the 30 countries released Global Map data as EuroGlobalMap became OpenData.
	Professor Paul Cheung assumed new Chair
2014	Hazard Maps Web Portal site and Catalogue Service were released.
2015	The 3 rd WCDRR Symposium "Application of Geospatial Technology in Urban Disaster Management"
2016	Global Land Cover NMO Version ver.3 was released. 23rd Meeting of ISCGM / Data transfer ceremony



The 3rd WCDRR (2015)

- A conference to make disaster risk reduction strategies of the world
- Adopted Sendai Framework for Disaster Risk Reduction 2015-2030.
- Proposed the use of ISCGM portal site as an index to measure achievement of Sendai Framework for Disaster Risk Reduction 2015-2030.
- Organized a disaster risk reduction symposium as a pre-event.





3. Outcome of Global Mapping Project

Outcome 1 : Provide a global forum for discussion on geospatial information



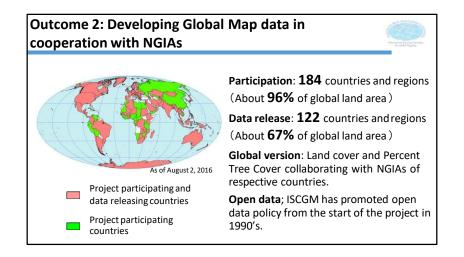


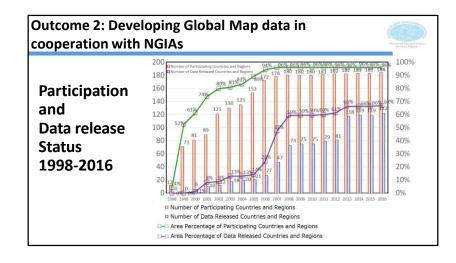


Prof. John E. Estes Taylor

Prof. D. R. Fraser Prof. Paul Cheung

Under the strong leadership of three chairs, a total of 23 meetings were held to have provided a forum to discuss issues on geospatial information for collective contribution of NGIAs to the global society.





53,329

Outcome 3: Data dissemination

users

179, Star Laborated downloaded

d

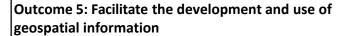
From Nov. 2000 to Jul. 2016

Outcome 4: Capacity building

- 112 people from 60 countries joined Global Map training in Japan (1994-2012)
- •Global Mapping Seminars in Kenya and Senegal had **86** people from **36** countries
- Supported the development of Global Map data by providing three kinds of tools for supporting Global Map data development, and manuals.
- •ESRI/INTERGRAPH grant programs



JICA Training Course on Global Mapping in 1995









- •Global Mapping project: facilitating develop and use of geospatial information.
- Reference to geospatial information in post-Rio conference documents.
- •Calling for geospatial information in other processes such as GGIM, WCDRR

ISCGM: advocator of geospatial information for more than 20 years.

Outcome 6: Supporting international

activities in various fields....







- •Developping Hazard Maps web portal as a voluntary commitment of WCDRR3
- •Application to calculating emission and removal of green house gases
- •Provision of disaster status maps to UNOCHA (ReliefWeb) at the time of disasters
- $\hbox{\bf \bullet} \hbox{Material for children's international exchange education}$
- Application to Global Flood Alert System (GFAS), etc....

Summary of the outcomes



- Twenty-four years have passed since the Earth Summit, which triggered starting the Global Mapping Project, and Twenty years have passed since the establishment of ISCGM.
- 122 countries and regions, covering 67% of whole land areas released Global Map data as well as Global version data.
- •ISCGM contributed to building capacity of digital mapping technology of NGIAs, particularly in developing world.
- ISCGM and all the participating members contributed to the world through promoting geospatial information including Global Map data.

Animal and Marca Country

4. Resolution and Global Map Transfer Plan

Scheme for Implementation of Global Map Data Transfer

The resolution of the 23rd meeting of the ISCGM



It refers to conducting the Global Map transfer Plan.

The Global Map transfer Plan (by ISCGM)



It refers to the agreement for detailed term of use.

The agreement between ISCGM and UNGIS

• Basically no restriction within UN operations.

- No attributes in products derived from or using Global Map data.
- •Global Map data cannot be released outside the physical control of UN personnel.
- •The UNGIS can enrich its databases with Global Map data or merge Global Map data with its own databases.

Resolution of the 23rd Meeting of the ISCGM



- 1. Under the understanding that the Global Mapping project is going to conclude in the end of March 2017, ISCGM agrees not to gather anymore after the 23rd meeting.
- 2. ISCGM acknowledges the Global Map transfer Plan and instructs the secretariat to conduct it.
- 3.ISCGM instructs the secretariat to register the contents of the Urban Hazard Maps Web Portal to the Knowledge Base of UNCE-GGIM.

ISCGM Secretariat will keep its minimum function until Mar. 2017 for carrying out the Global Map transfer Plan, not continuing the following.

- a) Update of the Internet site except the matters related to the report of the 23rd meeting.
- b) Administrating works related to the participation to the project, developing and updating Global Map data, and so on.

Urban Hazard Maps Web Portal will be closed after completion of registering to Knowledge Base.

Global Map Transfer Plan



- 1. The secretariat of ISCGM sends the Global Map data to UNGIS on behalf of the organization.
- 2.Global Map data can be used within the United Nations System without any restriction including mandatory attribution. The detailed terms of use are described in the agreement titled "Dissemination and handling in the use of the Global Map data provided from the International Steering Committee for Global Mapping (ISCGM) to the United Nations Geospatial Information Section (UNGIS) in support of the United Nations operations."
- 3. In order to ensure availability of Global Map data on the Web, the secretariat will work to provide the availability of the data if they are not yet released from the participating organization. In this case, any user authentication or access logging are not provided.

This plan is 'opt-in': this plan is applied according to the agreement by respective participating organizations. Otherwise the Global Map data of the organization stays its own. ISCGM Secretariat will carry out the actual transfer of Global Map data no later than Mar. 2016.

Agreement between ISCGM and UNGIS



- 1.The International Steering Committee for Global Mapping (ISCGM), representing all its participating members, provides a copy of its Global Map data to the United Nations Geospatial Information Section (UNGIS), free of charge, and authorises perpetually its use in support of the United Nations operations without any restriction except the ones enumerated below.
- 2. The Chief of the Geospatial Information Section, Department of Field Support, United Nations (UNGIS) will act as the central repository and dissemination point for all Global Map data for its use in support of the United Nations operations and will assure that users are fully aware of the dissemination, handling and use condition of the Global Map data.
- 3. Global Map data shall only be used for the official purpose of supporting United Nations operations. Any other use beyond the scope of this official purpose is not authorized.
- 4. Global Map data cannot be released outside the physical control of United Nations personnel directly involved in supporting United Nations operations.

Agreement between ISCGM and UNGIS



5.Global Map data shall not be displayed, stored or distributed on publicly accessible networks or systems, nor be posted to or transmitted over the internet system.

6.Cartographic products using Global Map data can be disseminated by the United Nations with no restriction as is useful to support its operations at the sole opinion of the United Nations.

7.The UNGIS can enrich its databases with Global Map data or merge Global Map data with its own databases and use the result with no restriction as is useful to support its operations at the sole opinion of the United Nations.

All products derived from or using the Global Map data are exempt from the need to provide attribution to the Global Mapping Project.

ISCGM Secretariat keeps its Internet site until the necessary measures are taken for the accessibility and availability to Global Map data onward.

Please contact to sec@iscgm.org if you have question about the transfer of Global Map data.



Thank you for your attention

GLOBAL SPATIAL DATA INFRASTRUCTURES

GLOBÁLNÍ PROSTOROVÉ DATOVÉ INFRATSRUKTURTY

GSDI základy a produkty

Milan Konečný

http://gsdiassociation.org/

"The Global Spatial Data Infrastructure Association - Advancing a Location Enabled World"

The GSDI Association is an inclusive organization of academic and research institutions, government agencies, commercial firms, NGOs and individuals from around the world. The purpose of the organization is to promote international cooperation and collaboration in support of local, national and international **Spatial Data Infrastructure** research, education, capacity building and implementation challenges, issues and good practice from around the globe that will allow nations to better address social, economic, and environmental issues of pressing importance.

Our Vision is a world where everyone can readily discover, access and apply geographic information to improve their daily lives.

Our Purpose is to encourage international cooperation that stimulates the implementation and development of national, regional and local spatial data infrastructures.

Our Mission is to advance geo-information best practices, knowledge sharing and capacity building for the improved sharing and application of geographic information.

For students:

GSDI SDI Small Grants Program Award Winners Announced

Each of the award winners will receive cash support for their proposed projects of US\$ 2,500.

Please contact: smallgrants@gsdi.org

SDI Cookbooks and Guides English

Spatial Data Infrastructure Cookbook 2012 Update (PDF)

Spatial Data Infrastructure Cookbook 2009 (PDF)

Spatial Data Infrastructure Cookbook - (Wiki - in progress)

<u>Spatial Data Infrastructure Cookbook v2.0 (PDF)</u> <u>January 2004</u>

Spatial Data Infrastructure Cookbook v1.0 (HTML Version) July 2000

Also in Spanish, Chinese, Polish, Albanian,

From The SDI Cookbook

Welcome to the SDI Cookbook

The following contains the text of the book, broken down by chapter.

Each chapter is then broken into subsections.

Chapter 1: The Cookbook Approach

Chapter 2: Geospatial Data Development: Building

data for multiple uses

Chapter 3: Metadata: Describing geospatial data

Chapter 4: Geospatial Data Catalogue: Making data

discoverable

Chapter 5: Geospatial Data Visualization: Online

Mapping

Chapter 6: Geospatial Data Access and Delivery:

Open access to data

Chapter 7: Other Services

Chapter 8: Legal Issues and Economic Policy

Chapter 9: Outreach and Capacity Building: Creating

a community

Chapter 10: Standards Suites for Spatial Data

Infrastructure

Chapter 11: Case Studies

Chapter 12: Terminology

Annex A. Abbreviations and Terminology used in the

GSDI Cookbook

Retrieved from

"http://www.gsdidocs.org/GSDIWiki/index.php/Main Page"

- 1 Chapter One: The Cookbook Approach
- 1.1 Introduction
- 1.2 Scope of This Cookbook
- 1.3 Spatial Data Infrastructures
- 1.4 The Global Spatial Data Infrastructure
- 1.5 Distribution
- 1.6 Contributors
- 1.7 Organisation
- 1.8 Cookbook Overview
- 1.8.1 Chapter 2: Geospatial Data Development:
- Building data for multiple uses
- 1.8.2 Chapter 3: Metadata: Describing geospatial data

- 1.8.3 Chapter 4: Geospatial Data Catalogue: Making data discoverable
- 1.8.4 Chapter 5: Geospatial Data Visualization: Online Mapping
- 1.8.5 Chapter 6: Geospatial Access and Delivery: Open access to data
- 1.8.6 Chapter 7: Other Services
- 1.8.7 Chapter 8: Legal Issues and Economic Policy
- 1.8.8 Chapter 9: Outreach and Capacity Building:
- Creating a community
- 1.8.9 Chapter 10: Case Studies
- 1.8.10 Chapter 11: Terminology

- 1 Chapter Two: Geospatial Data Development: Building data for multiple uses
- 1.1 Context and Rationale
- 1.1.1 Achieving Benefits
- 1.2 Organisational Approach
- 1.2.1 Framework Leverages the Development of Needed Data
- 1.2.2 Who are the actors in framework data development?
- 1.3 Implementation Approach
- 1.3.1 Common Identities of Real World Objects
- 1.3.2 Candidate National Framework Categories
- 1.3.3 Candidate Global Data Categories
- 1.4 Recommendations
- 1.5 References and Linkages